asa

AIR TRAFFIC CONTROL



THIRD EDITION Dr. Patrick R. Mattson, CTO

A comprehensive guide to one of the best-paying Federal government careers, including test preparation for the initial Air Traffic Control exams.

Includes ATC Career Prep Software



AIR TRAFFIC CONTROL



THIRD EDITION Dr. Patrick R. Mattson, CTO



Aviation Supplies & Academics, Inc. Newcastle, Wasington **Dr. Patrick Mattson** began his aviation career in 1969 as an Air Force air traffic controller during the Vietnam War. His academic degrees include a Bachelor of Science, Management, Master of Science, Administration, and Doctor of Education in Leadership–Higher Education. He holds FAA Ground Instructor and Control Tower Operator certificates; additionally, he is a Certified Member (CM) of the American Association of Airport Executives and has completed the FAA facility instructor training course. Now retired after 20 years of teaching, he co-taught the first collegiate level History of Women in Aviation course. His academic career started in 1986 and he has developed and taught classes in subject areas including Air Traffic Control, Aviation Management, Aviation Careers, Airport Management and Airline Management. He currently teaches on-line aviation classes.

Air Traffic Control Career Prep, Third Edition Text by Patrick Mattson Software program designed and coded by Cedric Busch and Elliot Kampa.

Visit www.asa2fly.com/reader/atc to download the most current software program for practice tests.

Aviation Supplies & Academics, Inc. 7005 132nd Place SE Newcastle, Washington 98059-3153 Email: asa@asa2fly.com Website: www.asa2fly.com

© 2014 Aviation Supplies & Academics, Inc.

All rights reserved. No part of this book may be reproduced, stored in a retrieval system, or transcribed in any form or by any means, electronic, mechanical, photocopying, or otherwise without the prior written consent of the author. No copyright claim is being made for any material which has been taken from U.S. government sources.

None of the material in this publication supersedes any documents, procedures, or regulations issued by the Federal Aviation Administration.

The author and publisher make no guarantee as to actual scores on the AT-SAT test, nor success as an air traffic controller or any other related occupation, nor warrant job performance in these career areas as a result of use of this book and accompanying software.

ASA-ATC-3-PD

PDF eBook ISBN 978-1-61954-166-5 Print Book ISBN 978-1-61954-092-7

Library of Congress Cataloging-in-Publication Data: Mattson, Patrick R. Air traffic control career prep : a comprehensive guide to one of the best-paying federal government careers, including test preparation for the initial air traffic control exams / Patrick R. Mattson. p. cm. Includes bibliographical references. ISBN-13: 978-1-56027-614-2 (pbk. : alk. paper) ISBN-10: 1-56027-614-2 (pbk. : alk. paper) 1. Air traffic control—Vocational guidance. 2. Air traffic controllers. I. Title. TL725.3.T7M38 2006 387.7'4042602373—dc22 2006021778

Table of Contents

Go to this website to download the ATC software suite: www.asa2fly.com/reader/atc

Password: asaatcprep "ATC Career Prep Software Suite" contains practice tests for the AT-SAT.

Introduction	vii
Chapter One: Your Air Traffic Control Career	
General Overview	
The FAA Air Traffic Control System	1
Airway Facilities	2
ATC Facilities	
Work Roles	2
ATC Facility Visits	5
An ATC Career	
Working Conditions	
Training, Other Qualifications, and Advancement	
Job Outlook	
Pay and Benefits	
Certified Professional Controllers (CPC)	
CPC Training Progression	
ARTCC Locations and Offices	
ATO Regional Offices	
ARTCC, TRACON and Airport Telephone Numbers	
Chapter Two: The Entry Level ATC Position	15
Qualifications and Training	
Initial Training Requirements for ATC Specialists	
General Work Experience	
Education Requirements	
Citizenship Requirements	

Interview Requirement	
Medical Examination	
Suitability Determination and Security Investigation (SF-86)	
Collegiate Training Initiative (CTI)	
CTI Qualification Process	
CTI Graduate Advice	
Training Perspective	23
Oklahoma City Academy Training	23
Facility Training	
Chapter Three: The AT-SAT Test	
Introduction	
Test-Taking Strategies	
The Practice Tests	
Air Traffic Scenarios	
Analogies	
Letter Factory	
Scan	
Angles	
Applied Math	
Dial Reading	
Experience Questionnaire	73
Chapter Four: ATC Knowledge Questions	77
Appendices	95
Appendix 1: Answers to Practice Exams	
Appendix 2: Instruction/Evaluation Report, FAA Form 3120-25	
Appendix 3: FAA FG-2152-1 Documents	111
Appendix 4: Study Maps and Symbology	117
Appendix 5: FAA Flight Progress Strips	
Appendix 6: Internet Resources	
Pilot/Controller Glossary	

Intro<u>duction</u>

Air Traffic Control Career Prep was written with two purposes in mind. First, to introduce the reader to the aviation industry, the role of the FAA, and what to expect as one pursues a career in air traffic control. Secondly, to discuss the general format of the Air Traffic Selection and Training Aptitude Test (AT-SAT) and give readers ample practice sets to study, in preparation for that test. The author's goal is to provide pertinent information related to an air traffic control career, designed to help readers improve their chances of earning a high score on the test and becoming a candidate for an air traffic control position.

The Big Picture

The following is a bird's-eye view of hiring and training for this career—there are several tests involved in the process of becoming an air traffic controller. The first one to pass is the aptitude-checking test called the AT-SAT, which is the test covered in this book. Your first goal is to achieve a high score on the AT-SAT exam, and once you qualify, then you are eligible to compete for an appointment to the FAA's Oklahoma City Academy.

If you are offered what is called a "temporary excepted appointment" to the Academy you may have to take other tests as part of your training, including the "Air Traffic Basics" test. This test covers the material CTI students learn in college. Additionally, those students who are Academy "off the street" applicants would receive five weeks of basic training at Oklahoma City. Usually, ex-military controllers are exempted from this, as they have ATC training, previous ratings and experience. A person selected for a control tower position would also need to take and pass the Control Tower Operator (CTO) and Tower Visibility tests.

Some further good sources of background and study materials are as follows (check for the most current versions for the FAA Orders at www.faa.gov/atpubs/):

- Air Traffic Control (FAA Order 7110.65)
- Facility Operation and Administration (FAA Order 7210.3)
- Air Traffic Technical Training (FAA Order 3120.4)
- Aeronautical Information Manual

- *Fundamentals of Air Traffic Control*, by Michael S. Nolan, 5th Edition (Cengage Learning, 2010), ISBN 978-1-4354-8272-2
- ATCsimulator[®]2 provides a re-creation of approach/departure control (TRACON) for the MS Windows PC. www.atcsimulator.com
- TOWER CAB is the NextGen 3D tower simulator for the MS Windows PC. www.towercab.com

Good luck in your ATC career!

Chapter One Your Air Traffic Control Career

General Overview

For over 100 years, the aviation industry has played a leading role in the economy of the United States and has fostered a variety of technological advances. From the beginning, major airline companies have used the emerging technology to reshape the face of cargo and passenger travel. Keeping in step with the growth of aviation, the U.S. has had a variety of federal agencies that promote air safety and enable users of the National Airspace System (NAS) to enjoy a safe, orderly, and expeditious flight. General aviation, the airlines, and the military services have generated a large volume of air traffic in the past; it is predicted that these segments of the industry will continue to grow rapidly in the 21st century and beyond.

Today, the job of aviation safety is the responsibility of the Federal Aviation Administration (FAA). The role of the FAA is to ensure air safety and improve and coordinate the effectiveness of the NAS to meet the ever-growing demand caused by the increase in aviation operations.

While all parts of the FAA's operation are important, the crucial link in the efficiency of the system is the air traffic controller. The controller is the point of contact between users of the aviation system and their ultimate safe and expeditious journey through national airspace. Air traffic controllers are the least visible element of the aviation system, but form an integral part of air safety. The role of an air traffic controller is not an easy one; nor is the job attained without a great deal of effort, dedication, and discipline on the part of anyone who desires to enter this demanding occupation. For the person who enjoys a definite challenge and does not mind hard work, being an air traffic controller represents an exciting, rewarding, and high-paying career.

The FAA Air Traffic Control System

The United States has had a federal air traffic control (ATC) system since 1935. Today's FAA is the result of many citizens, pilots, legislators, airline companies, military services, and government agencies seeking way to best serve this country's aviation interests and needs. The FAA is not an independent agency; it is part of the Department of Transportation (DOT). The DOT is managed by the Secretary of Transportation, a cabinet-level position, secured by direct presidential appointment and confirmed by the Congress. The NAS consists of air traffic control, airports, airmen, aircraft, and airways. (Think of them as highways in the sky.) The FAA employs over 45,000 people to keep the airways and airspace safe and ensure the efficient use of the NAS, 24 hours a day, 365 days a year.

Airway Facilities

The U.S. air traffic control system is the most advanced in the world. The FAA relies on its Airway Facilities (AF) branch to keep the complex system running smoothly. The AF is involved in the maintenance, support, and administrative sections, employing over 9,000 dedicated and highly-trained personnel. They are directly responsible for the maintenance of the navigational aids, radar, computer, and communication systems located throughout the country. AF personnel are not air traffic controllers, but they must be experts in their field and maintain an in-depth knowledge of the air traffic control system and its needs.

ATC Facilities

Work Roles

The following information is adapted from the FAA's Air Traffic Control Specialist (ATCS) employment information pamphlets at the ATCS job series webpage (https://www.faa.gov/jobs/career_fields/aviation_careers/atc_roles/). An air traffic control specialist is responsible for the safe, orderly, and expeditious flow of air traffic. It is their function to direct air traffic so it flows smoothly, efficiently and above all, safely—both on the ground and in the air. There are three specializations:

• Terminal (Tower)

Terminal controllers control air traffic at airports and give pilots taxiing and takeoff instructions, air traffic clearances, and advice based on their own observations and information from the National Weather Service, air route traffic control centers (ARTCC), flight service stations, pilots, and other sources. They provide separation between landing and departing aircraft. They transfer control of aircraft to the ARTCC controller when the aircraft leaves their airspace, and they receive control of aircraft coming into their airspace from controllers at adjacent facilities. Air traffic controllers must be familiar with the aircraft identification and positions of the aircraft under their control, aircraft types and speeds, and the location of navigational aids and landmarks in the area.

• Enroute Center

Air traffic control specialists at ARTCCs give aircraft instructions, air traffic clearances, and advice regarding flight conditions while enroute between airports. They provide separation between aircraft flying along the federal airways or operating into or out of airports not served by a terminal facility. Center controllers use radar, or in some cases, manual procedures to track the progress of all instrument flights within the center's airspace. Where radar coverage is available and their workload permits, enroute controllers also provide radar service to pilots who are not on instrument flight plans, alerting them to potential traffic conflicts. Enroute controllers transfer control of aircraft to controllers in adjacent centers, or approach control, or terminal, when the aircraft enters that facility's airspace.

• Flight Service Station Specialist

(Contracted to Lockheed-Martin as of February 2005.)

Air traffic control specialists at FAA automated flight service stations (AFSS) provide preflight, in-flight and emergency assistance to all pilots on request. They work with some pilots face-to-face at their facilities and also communicate with pilots by phone and radio. They provide information about weather conditions for specific flights; receive and forward pilots' flight plans; relay air traffic control instructions; assist pilots in emergency situations; provide airport advisory service, and initiate searches for missing or overdue aircraft.

Туре	Name	Number	Description
1	Tower without Radar	1	An airport traffic control terminal that provides service using direct observation primarily to aircraft operating under visual flight rules (VFR). This terminal is located at airports where the principal user category is low-performance aircraft.
2	Terminal Radar Approach Control (TRACON)	23	An air traffic control terminal that provides radar-control service to aircraft arriving or departing the primary airport and adjacent airports, and to aircraft transiting the terminal's airspace.
3	Combination Radar Approach Control and Tower with Radar	131	An air traffic control terminal that provides radar-control service to aircraft arriving or departing the primary airport and adjacent airports, and to aircraft transiting the terminal's airspace. This terminal is divided into two functional areas: radar approach control positions and tower positions. These two areas are located within the same facility, or in close proximity to one another, and controllers rotate between both areas.
4	Combination Non-Radar Approach Control and Tower without Radar	2	An air traffic control terminal that provides air traffic control services for the airport at which the tower is located and without the use of radar, approach and departure control services to aircraft operating under Instrument Flight Rules (IFR) to and from one or more adjacent airports.
6	Combined Control Facility	4	An air traffic control facility that provides approach control services for one or more airports as well as enroute air traffic control (center control) for a large area of airspace. Some may provide tower services along with approach control and enroute services.
7	Tower with Radar	129	An airport traffic control terminal that provides traffic advisories, spacing, sequencing and separation services to VFR and IFR aircraft operating in the vicinity of the airport, using a combination of radar and direct observations.
8	Air Route Traffic Control Center (ARTCC)	21	An air traffic control facility that provides air traffic control service to aircraft operating on IFR flight plans within controlled airspace and principally during the enroute phase of flight. When equipment capabilities and controller workload permit, certain advisory/assistance services may be provided to VFR aircraft.
9	Combined TRACON Facility	4	An air traffic control terminal that provides radar approach control services for two or more large hub airports, as well as other satellite airports, where no single airport accounts for more than 60 percent of the total Combined TRACON facility's air traffic count. This terminal requires such a large number of radar control positions that it precludes the rotation of controllers through all positions.
	Air Traffic Control System Command Center	1	The Air Traffic Control System Command Center is responsible for the strategic aspects of the NAS. The Command Center modifies traffic flow and rates when congestion, weather, equipment outages, runway closures or other operational conditions affect the NAS.

Figure 1-1. Types and number of FAA air traffic control facilities.

Source: U.S. DOT/FAA A Plan for the Future: 10-Year Strategy for the Air Traffic Control Workforce 2013-2022 (Chapter 2, page 11).

Airport Surface	Terminal Departure	En Route/Oceanic	Terminal Arrival	Airport Surface
Airport Traffic Control Tower (ATCT)	Terminal Radar Approach Control (TRACON)	Air Route Traffic Control Center (ARTCC)	Terminal Radar Approach Control (TRACON)	Airport Traffic Control Tower (ATCT)
Ground Controller Issues approval for push back from gate and issues taxi instructions and clearances. Local Controller Issues takeoff clearances, maintains prescribed separation between departure aircraft, provides departure aircraft with latest weather/field conditions. Clearance Delivery Issues IFR and VFR flight plan clearances. Flight Data Receives and relays weather information and Notice to Airmen.	Departure Controller Assigns headings and altitudes to departure aircraft. Hands off aircraft to the En Route Radar Controller. Flight Data - Radar Issues IFR flight plan clearances to aircraft at satellite airports, coordinates releases of satellite departures.	Radar Controller Ensures the safe separation and orderly flow of aircraft through En Route center airspace (includes oceanic airspace). Radar Associate Assists the Radar Controller Radar Associate (Flight Data) Supports the Center Radar Controller by handling flight data.	Arrival Controller Assigns headings and altitudes to arrival aircraft to establish aircraft on final approach course.	Local Controller Issues landing clearances, maintains prescribed separation between arrivals, provides arrival aircraft with latest weather/field conditions. Ground Controller Issues taxi instructions and clearances to guide aircraft to the gate.

Figure 1-2. Air traffic control position and facility overview. Source: U.S. DOT/FAA *A Plan for the Future...* (2012 edition, Chapter 3, page 21).

Regardless of where a controller works or the facility is located, the goal of the air traffic control system remains the same: ensure the safety of flight, meet the country's aviation needs, and provide for the efficient use of the National Airspace System. All air traffic controllers have a huge responsibility and take great pride in their profession. As civil servants, they provide a vital service to the aviation industry, its users, and the nation. The job requires quick, correct decision-making skills; employment in this field is not for everyone. Those who become fully-certified professional controllers are true professionals, dedicated to the mission of safe air travel in the U.S. and abroad.

ATC Facility Visits

It is often a rewarding experience for the applicant to visit an FAA air traffic control facility before or during the application process. FAA ATC facilities welcome visitors (with prior approval), especially those persons who are considering employment in the field. One should call first for an appointment during regular business hours and inform the facility representative of his/her interest in the FAA and air traffic control. Most facilities have career information on hand; see the end of this chapter (pages 12 through 14) for a map and list of phone numbers (Figure 1-5).

An ATC Career

This section (pages 5–10) is adapted from the 2012–2013 edition of the Occupational Outlook Handbook webpage.^{*} Here are some significant points regarding an ATC career:

- Nearly all air traffic controllers are employed by the FAA.
- Large numbers of air traffic controllers will be eligible to retire over the next decade, potentially creating many job openings.
- Air traffic controllers earn high pay and good benefits.
- The military services and private companies (both overseas and in the USA) also employ air traffic controllers. These controllers use the same rules as the FAA controllers do.
- Employment of new FAA controllers will most likely be limited to about 10,000 retirement replacements over the next decade.

The air traffic control system is a vast network of people and equipment that ensures the safe operation of commercial and private aircraft. Air traffic controllers coordinate the movement of air traffic to make certain that planes stay a safe distance apart. Their immediate concern is safety, but controllers also must direct planes efficiently to minimize delays. Some regulate airport traffic; others regulate flights between airports.

Although airport tower or terminal controllers watch over all planes traveling through the airport's airspace, their main responsibility is to organize the flow of aircraft into and out of the airport. Relying on radar and visual observation, they closely monitor each plane to ensure a safe distance between all aircraft and to guide pilots between the hangar or ramp and the end of the airport's air-space. In addition, controllers keep pilots informed about changes in weather conditions such as wind shear—a sudden change in the velocity or direction of the wind that can cause the pilot to lose control of the aircraft.

During arrival or departure, several controllers direct each plane. As a plane approaches an airport, the pilot radios ahead to inform the terminal of the plane's presence. The controller in the radar room, just beneath the control tower, has a copy of the plane's flight plan and has already observed the plane on radar. If the path is clear, the controller directs the pilot to a runway; if not, the plane is directed into the traffic pattern along with other aircraft waiting to land. As the plane nears the runway, the pilot is asked to contact the tower. There, another controller, who is also watching the plane on radar, monitors the aircraft the last mile or so to the runway, delaying any departures that would interfere with the plane's landing. Once the plane

^{*} http://www.bls.gov/ooh/transportation-and-material-moving/air-traffic-controllers.htm

has landed, a ground controller in the tower directs it along the taxiways to its assigned gate. The ground controller usually works entirely by sight, but may use radar if visibility is poor.

The procedure is reversed for departures. The ground controller directs the plane to the proper runway. The local controller then informs the pilot about conditions at the airport, such as weather, speed and direction of wind, and visibility. The local controller also issues runway clearance for the pilot to take off. Once in the air, the plane is guided out of the airport's airspace by the departure controller.

After each plane departs, airport tower controllers notify Enroute controllers who will next take charge. There are 21 air route traffic control centers located around the country, each employing 300 to 700 controllers, with more than 150 on duty during peak hours at the busier facilities. Airplanes usually fly along designated routes; each center is assigned a certain airspace containing many different routes. Enroute controllers work in teams of up to three members, depending on how heavy traffic is; each team is responsible for a section of the center's airspace. A team, for example, might be responsible for all planes 30 to 100 miles north of an airport and flying at an altitude between 6,000 and 18,000 feet.

To prepare for planes about to enter the team's airspace, the radar associate controller organizes flight plans coming off a printer. If two planes are scheduled to enter the team's airspace at nearly the same time, location, and altitude, this controller may arrange with the preceding control unit for one plane to change its flight path. The previous unit may have been another team at the same or an adjacent center, or a departure controller at a neighboring terminal. As a plane approaches a team's airspace, the radar controller accepts responsibility for the plane from the previous controlling unit. The controller also delegates responsibility for the plane to the next controlling unit when the plane leaves the team's airspace.

The radar controller, who is the senior team member, observes on radar the planes in the team's airspace and communicates with the pilots when necessary. Radar controllers warn pilots about nearby planes, bad weather conditions, and other potential hazards. Two planes on a collision course will be directed around each other. If a pilot wants to change altitude in search of better flying conditions, the controller will make sure no other planes will be along the proposed path. As the flight progresses, the team responsible for the aircraft notifies the next team in charge of the airspace ahead. Through team coordination, the plane arrives safely at its destination.

Both airport tower and enroute controllers usually control several planes at a time; often they have to make quick decisions about completely different activities. For example, a controller might direct a plane on its landing approach and at the same time, provide pilots entering the airport's airspace with information about conditions at the airport. While instructing these pilots, the controller would also observe other planes in the vicinity, such as those in a holding pattern waiting for permission to land, to ensure that they remain well separated.

In addition to airport towers and enroute centers, air traffic controllers also work in flight service stations operated at more than 100 locations. These flight service specialists provide pilots with information on the station's particular area, including terrain, pre-flight and in-flight weather information, suggested routes, and other information important to the safety of a flight. Flight service station specialists help pilots in emergency situations and initiate and coordinate searches for missing or overdue aircraft. They are not, however, involved in actively managing air traffic. Some air traffic controllers work at the FAA Air Traffic Control Systems Command Center in Herndon, Virginia, where they oversee the entire system. They look for situations that will create bottlenecks or other problems in the system, then respond with a management plan for traffic into and out of the troubled sector. The objective is to keep traffic levels in the trouble spots manageable for the controllers working at enroute centers.

Working Conditions

Controllers work a basic 40-hour week; however, they may work additional hours for which they receive overtime pay or equal time off. Most controllers rotate night and weekend shifts because all centers, and most large control towers, operate 24/7.

During busy times, controllers must work quickly and efficiently. Total concentration is required to keep track of several planes at the same time and to ensure all pilots receive correct instructions. The mental stress of being responsible for the safety of several aircraft and their passengers can be exhausting for some people.

According to the DOT/BLS data, there were about 23,000 jobs in 2012 at an average salary of \$118,430 per year. The vast majority were employed by the FAA. Air traffic controllers work at airports—in towers and flight service stations—and in air route traffic control centers. Some professional controllers conduct research at the FAA's national experimental center near Atlantic City, New Jersey. Others serve as instructors at the FAA Academy in Oklahoma City, Oklahoma. A small number of civilian controllers work for the U.S. Department of Defense. In addition to controllers employed by the federal government, some work for private air traffic control companies providing service to contracted non-FAA towers. These towers must follow the same rules as their FAA counterparts.

Training, Other Qualifications, and Advancement

To become an air traffic controller, a person must pass a pre-employment test that measures his or her ability to learn the controller's duties in order to qualify for job openings. The Collegiate Training Initiative (CTI) program is one of several methods used by the FAA to recruit and hire controller applicants; the others include military veterans, military retirees (Phoenix-20 program), FAA reinstatements (PATCO), Flight Service employees, AT-SAT direct hire, and Academy applications. As of November 2013, the AT-SAT pre-employment test is currently offered only to students in the CTI program but this might change if the FAA decides to start hiring again from the general population (known as "off-the-street"). In addition, applicants must have 3 years of full-time work experience or 4 years of college, or a combination of both. In combining education and experience, 1 year of undergraduate study (30 semester or 45 quarter hours) is equivalent to 9 months of work experience.

Upon successful completion of the CTI program, individuals who receive school recommendation and meet the basic qualification requirements, including age limit and a qualifying score on the FAA authorized pre-employment test, become eligible for employment as an air traffic controller. Candidates also must pass a medical exam, drug screening, and security clearance before they can be hired. After selection, employees attend the FAA Academy in Oklahoma City for 15 weeks of training, during which they learn the fundamentals of the airway system, FAA regulations, controller equipment, and aircraft performance characteristics, as well as more specialized tasks.

After graduation, it takes several years of progressively more responsible work experience, interspersed with considerable classroom instruction and independent study, to become a fully qualified controller. Controllers who fail to complete either the Academy or the on-the-job portion of the training are usually dismissed. Controllers must pass a physical examination each year and a job performance examination twice each year. Failure to become certified in any position at a facility within a specified time may also result in dismissal. Controllers are also subject to drug screening as a condition of continuing employment.

Air traffic controllers must be articulate, because pilots must be given directions quickly and clearly. Intelligence, a basic math aptitude, and a good memory are also important because controllers constantly receive information that they must immediately grasp, interpret, and remember. Decisiveness is also required because controllers have to make quick decisions. The ability to concentrate is crucial because controllers must make decisions in the midst of noise and other distractions.

At airports, new controllers begin by supplying pilots with basic flight data and airport information. They then advance to the position of ground controller, then local controller, departure controller, and finally, arrival controller. At an air route traffic control center, new controllers first deliver printed flight plans to teams, gradually advancing to radar associate controller and then radar controller.

If approved, controllers can transfer to jobs at different locations, advance to supervisory positions such as management or staff jobs in air traffic control, or to top administrative jobs in the FAA. However, there are only limited opportunities for a controller to switch from a position in an enroute center to a tower.

Job Outlook

According to the May 2012 U.S. Bureau of Labor Statistics data, employment of air traffic controllers through 2018 to 2020 is expected to grow 13%, as many FAA controllers are eligible and decide to retire. Steady-to-increasing air traffic will require more controllers to handle the additional work. The increasing automation of the air traffic control system and federal budget constraints may limit future employment growth; however, this growth is not expected to keep pace with growth in the number of aircraft flying. New computerized systems will help controllers make routine decisions, which will allow them to handle more traffic, thus increasing their productivity.

Although the majority of today's air traffic controllers will be eligible to retire over the next decade, not all are expected to do so. Replacement needs will nevertheless be substantial and will result in about 10,000 new controllers hired through 2021. Despite the increasing number of jobs coming open, competition to get into the FAA training programs is expected to remain keen, as there generally are many more applicants than there are openings. But those who graduate have good prospects of getting a job as a controller. Air traffic controllers who continue to meet the proficiency and medical requirements enjoy more job security than do most workers. The demand for air travel and the workloads of air traffic controllers decline during recessions, but controllers are seldom laid off.

Pay and Benefits

As of October 1, 2013, the initial salary was \$17,803 for 15 weeks while in training at the FAA's Oklahoma City Academy. FAA Academy students may receive up to \$52.20 per day for lodging and \$41.60 for meals and incidentals. If you stay with family/friends while at the Academy, you may not qualify for the lodging per diem as the government assumes you are not incurring costs for that lodging. The payments are not retroactive. Each class of students is briefed and provided the paperwork to prepare travel vouchers. *It is very important to note that you need to apply for the payments.*

The salary range for new controller candidates successfully completing the Academy is \$36,928 to \$46,075 depending on the facility of assignment. Most control towers pay less than enroute centers, with major international airport towers and TRACONs paying near or more than the enroute center scale. Academy Graduates (AG) are placed in a developmental status until they make CPC (fully rated in their area of facility assignment). Developmental status has three stages. After acquiring appropriate ratings, a controller can earn from \$95,745 (journeymen) to \$134,043 for a certified professional controller (CPC) plus locality pay; this does not include premium pay and/or benefits.

The 2012 range of controller compensation, including salary, premium pay, and benefits was \$136,000 to \$205,000 with the median at approximately \$165,000." Both the job responsibilities and complexity of the particular facility determine a controller's pay. Annual pay increases are tied to the federal government's general schedule and step increases; this pay increase schedule was spelled out in the March 14, 2012 contract agreement between the FAA and NATCA (union). Controllers who work at the FAA's busiest air traffic control facilities earn higher pay. Depending on length of service and or military time, air traffic controllers receive 13 to 26 days of paid vacation and 13 days of paid sick leave each year, life insurance, and health benefits. In addition, controllers can retire at an earlier age and with fewer years of service than other federal employees. Air traffic controllers are eligible to retire at age 50 with 20 years of service as an active air traffic controller, or after 25 years of active service at any age. There is a mandatory retirement age of 56 for active FAA controllers who manage air traffic, but they can seek other jobs (traffic management, administration, etc) with the FAA in order to remain in a salaried status.

Federal law also provides for exemptions to the mandatory age of 56, up to age 61, for controllers who have exceptional skills and experience. For more information see the Denver Center webpage, "FAA ATC Hiring" (see Appendix 6 for the web address).

Certified Professional Controllers (CPC)

A CPC is one who holds all of the appropriate ratings for their facility of assignment. Each air traffic control facility has its own criteria for certification. This is due to the type of air traffic service each facility provides and the amount of traffic handled on an annual basis. To determine pay levels, the facilities are first grouped by the type of air traffic service they provide: Flight Service Station (FSS), Airport Traffic Control Tower (ATCT), or Air Route Traffic Control Center (ARTCC). Then each group is divided into levels of activity representing the volume

^{*} Note from author: The above information regarding controller pay was current at the time of my research. Readers should check with the FAA for official salary and benefits information (varies for each facility) at time of application.

of air traffic services provided. ARTCCs are divided into three levels while ATCTs are divided into five. Level I is the lowest volume of air traffic related services provided. Heavier traffic greatly increases the controller's workload, thus the higher pay at busier facilities. Each facility keeps a careful record of its aviation related services so it will be classified correctly and staffed appropriately. A rural airport may have only a dozen or less controllers, whereas at a very busy airport, the large international tower may employ as many as 125 controllers and the enroute center over 300.

CPC Training Progression

The information in this section is adapted from the DOT/FAA publication, *A Plan for the Future: 10-Year Strategy for the Air Traffic Control Workforce.* Figure 1-3 depicts an example of training progression in a large FAA facility such as a combined radar approach control and tower radar. After completing the FAA Academy classes at Oklahoma City, new trainees are given Academy Graduate status and proceed to their assigned facility. They are then placed in a formal training program where they are monitored while working a control position, until certified at that position. They receive pay increases to different developmental levels (D1, D2, D3) working their way to CPC, a fully certified controller who can work all positions in their assigned facility unmonitored. Controllers can also receive trainer, night, holiday and weekend differential pay. Training completion is pass/fail and is not guaranteed.

See the 2012 "pay bands" example in Figure 1-4; the minimum is base pay with possible percentage increases each year, the maximum is the most you can earn at that level. These figures do not include locality percentage pay, which can add anywhere from 14.16% to 35.15% to base pay depending on your assigned facility. For example, an Academy Graduate assigned to the St. Paul, Minnesota downtown airport would receive \$44,839.87 (base pay \$37,070 plus locality percentage of 20.96%).

Trainees are awarded D1 status (and the corresponding increase in pay) after being checked out on several positions. Training can take between six months and three-plus years, depending upon the ability of the individual and the size/complexity of the facility. The levels of responsibility (and pay) gradually increase as a trainee progresses through training. Once developmental controllers are fully checked out at the D1 level, they can work several positions in the tower (Clearance Delivery, Ground Control and Local Control). Once checked out on the Runway Crossing Coordinator position, the developmental controller would be considered tower certified, but still not a CPC, as CPCs in this type of facility must also be certified on positions in the radar room.

The levels of responsibility continue to increase as one progresses toward CPC status, but trainees can and do control traffic much earlier in the training process. Historically, the FAA has used these position-qualified controllers to staff operations and free up CPCs for more complex positions as well as to conduct training.

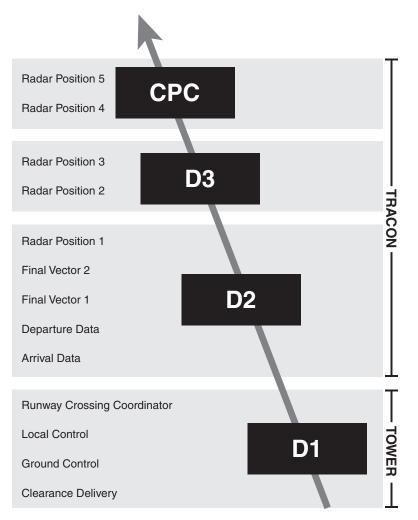


Figure 1-3. CPC training progression example.

Facili	ty Level \rightarrow	4	5	6	7	8	9	10	11	12
CDC	Maximum	\$65,077	\$73,861	\$81,618	\$90,189	\$99,660	\$110,122	\$126,641	\$133,287	\$139,953
CPC	Minimum	\$48,205	\$54,712	\$60,458	\$66,807	\$73,822	\$81,572	\$93,808	\$98,731	\$103,669
D3	Maximum	N/A	\$54,712	\$60,458	\$66,807	\$73,822	\$81,572	\$93,808	\$98,731	\$103,669
D5	Minimum	N/A	\$50,302	\$54,611	\$59,373	\$64,634	\$70,447	\$79,624	\$83,316	\$87,019
D1	Maximum	N/A	N/A	\$54,611	\$59,373	\$64,634	\$70,447	\$79,624	\$83,316	\$87,019
D2	Minimum	N/A	N/A	\$48,764	\$51,939	\$55,456	\$59,321	\$65,439	\$67,901	\$70,370
D1	Maximum	N/A	N/A	N/A	\$51,939	\$55,456	\$59,321	\$65,439	\$67,901	\$70,370
D1	Minimum	N/A	N/A	N/A	\$44,504	\$46,258	\$48,196	\$51,255	\$52,485	\$53,720
	Maximum	\$37,070	\$37,070	\$37,070	\$37,070	\$37,070	\$37,070	\$37,070	\$37,070	\$37,070
AG	Minimum	\$37,070	\$37,070	\$37,070	\$37,070	\$37,070	\$37,070	\$37,070	\$37,070	\$37,070

Figure 1-4. 2012 Pay bands (excluding locality pay). Source: http://www.govexec.com/pdfs/081309ar1_paybands.pdf

ARTCC Locations and Offices

The current Air Traffic Organization (ATO) regions consolidated nine regions into three (Western, Central, and Eastern), directed by the Congress under Presidential Executive Order 13180 in December 2000. See Figure 1-5. The FAA began designing the ATO in 2001 and implemented it in 2003-04. In March 2006, the FAA announced that all regional air traffic Terminal and Enroute/Oceanic service units would be located at the same offices.

ATO Regional Offices WESTERN:

Renton, WA (425) 227-2542 (was Alaska, Northwest Mountain, and Western Pacific) ARTCCs — Anchorage (ZAN), Albuquerque (ZAB), Denver (ZDV), Guam (ZUA), Honolulu (ZHN), Los Angeles (ZLA), Oakland (ZOA), Salt Lake City (ZLC), Seattle (ZSE)

CENTRAL:

Fort Worth, TX (817) 222-5599 (was Central, Southwest, and Great Lakes regions) ARTCCs — Chicago (ZAU), Cleveland (ZOB), Fort Worth (ZFW), Houston (ZHU), Indianapolis (ZID), Kansas City (ZKC), Minneapolis (ZMP)

EASTERN:

Atlanta, GA (404) 305-5630 (was Eastern, New England, and Southern regions) ARTCCs — Atlanta (ZTL), Boston (ZBW), Jacksonville (ZJX), Memphis (ZME), Miami (ZMA), New York (ZNY), San Juan (ZSU), Washington DC (ZDC)

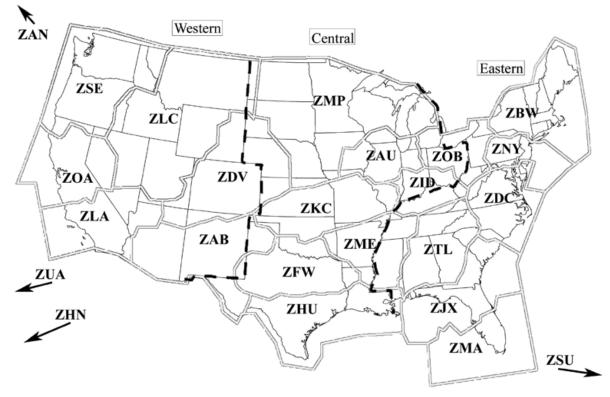


Figure 1-5. FAA service areas with ARTCCs listed.

Current us of Warth 20		
ARTCC	BUSINESS HOURS	BUS. PHONE
Albuquerque	7:30 a.m 4:00 p.m.	505-856-4580
Anchorage	7:30 a.m 4:00 p.m.	907-269-1137
Atlanta	7:30 a.m 5:00 p.m.	770-210-7601
Boston	7:30 a.m 4:00 p.m.	603-879-6633
Chicago	8:00 a.m 4:00 p.m.	630-906-8221
Cleveland	8:00 a.m 4:00 p.m.	440-774-0310
Denver	7:30 a.m 4:00 p.m.	303-651-4100
Ft. Worth	7:30 a.m 4:00 p.m.	817-858-7300
Houston	7:30 a.m 4:00 p.m.	281-230-5300
Indianapolis	8:00 a.m 4:00 p.m.	317-247-2231
Jacksonville	8:00 a.m 4:30 p.m.	904-549-1501
Kansas City	7:30 a.m 4:00 p.m.	913-254-8500
Los Angeles	7:30 a.m 4:00 p.m.	661-265-8200
Memphis	7:30 a.m 4:00 p.m.	901-368-8103
Miami	7:30 a.m 3:30 p.m.	305-716-1500
Minneapolis	8:00 a.m 4:00 p.m.	651-463-5510
New York	8:00 a.m 4:40 p.m.	631-468-1001
Oakland	7:30 a.m 4:00 p.m.	510-745-3332
Salt Lake City	7:30 a.m 4:00 p.m.	801-320-2500
Seattle	7:30 a.m 4:00 p.m.	253-351-3500
Washington	8:00 a.m 4:30 p.m.	703-771-3473
TRACON NAME	BUSINESS HOURS	BUS. PHONE
Atlanta	7:30 a.m 3:30 p.m.	404-669-1200
Chicago	8:00 a.m 4:00 p.m.	847-608-5509
Dallas/Ft. Worth	7:30 a.m 4:00 p.m.	972-615-2500
Denver	7:30 a.m 4:00 p.m.	303-342-1080
Houston	7:30 a.m 4:00 p.m.	281-233-0546
New York	8:00 a.m 4:30 p.m.	516-683-2890
Northern California	7:30 a.m 4:00 p.m.	916-366-4001
Southern CA	12:01 a.m 12:00 a.m.	858-537-5800

ARTCC, TRACON and Airport Telephone Numbers Current as of March 2014

Continued...

AIRPORT NAME	BUSINESS HOURS	BUS. PHONE
Albuquerque Intl, NM	8:00 a.m 5:00 p.m.	505-244-7700
Andrews AFB, MD	8:00 a.m 4:30 p.m.	301-981-1110
Atlanta Hartsfield Intl, GA	7:00 a.m 3:30 p.m.	800-897-1910
Baltimore-Washington Intl, MD	8:00 a.m 4:30 p.m.	410-859-7111
Boston Logan Intl, MA	7:30 a.m 4:00 p.m.	800-235-6426
Bradley Intl, CT	7:30 a.m 4:00 p.m.	860-292-2000
Charlotte Douglas Intl, NC	8:00 a.m 4:30 p.m.	704-359-4013
Chicago Midway, IL	8:00 a.m 4:00 p.m.	800-832-6352
Chicago O'Hare Intl, IL	8:00 a.m 4:00 p.m.	773-686-2200
Cleveland Hopkins Intl, OH	8:00 a.m 4:00 p.m.	216-265-6000
Cincinnati/No. Kentucky, OH	8:00 a.m 4:30 p.m.	859-767-3151
Dallas/Ft. Worth Intl, TX	8:30 a.m 5:00 p.m.	972-973-3112
Dayton Cox Intl, OH	7:30 a.m 4:00 p.m.	937-454-8200
Dayton Cox Inti, OIT Denver Inti, CO	7:30 a.m 4:00 p.m.	303-342-2000
Detroit Metro, MI	8:00 a.m 4:00 p.m.	734-247-7678
Fairbanks Intl, AK	-	907-474-2500
,	7:30 a.m 4:00 p.m.	
Fort Lauderdale Intl, FL	7:00 a.m 3:30 p.m.	954-359-1200
Intercontinental Houston, TX	7:30 a.m 4:00 p.m.	281-230-3100
Honolulu Intl, HI	7:30 a.m 4:00 p.m.	808-836-6411
Houston Hobby, TX	8:00 a.m 5:00 p.m.	713-640-3000
Indianapolis Intl, IN	8:00 a.m 4:00 p.m.	317-487-9594
Kahului/Maui, HI	7:30 a.m 4:00 p.m.	808-872-3830
Kansas City Intl, MO	7:30 a.m 4:00 p.m.	816-243-5237
Las Vegas McCarran, NV	7:30 a.m 4:00 p.m.	702-261-5211
Los Angeles Intl, CA	7:00 a.m 3:30 p.m.	310-646-5252
Memphis Intl, TN	7:30 a.m 4:00 p.m.	901-922-8000
Miami Intl, FL	7:00 a.m 4:00 p.m.	305-869-7000
Minneapolis/St. Paul, MN	8:00 a.m 4:00 p.m.	612-726-5555
Nashville Intl, TN	7:00 a.m 3:30 p.m.	615-275-1600
New Orleans Intl, LA	7:00 a.m 4:30 p.m.	504-464-0831
New York Kennedy Intl, NY	8:00 a.m 4:30 p.m.	718-244-4444
New York La Guardia, NY	8:00 a.m 4:30 p.m.	718-533-3400
Newark Intl, NJ	8:00 a.m 4:30 p.m.	973-961-6000
Ontario Intl, CA	7:30 a.m 4:00 p.m.	909-937-2700
Orlando Intl. FL	7:30 a.m 5:00 p.m.	407-825-2001
Philadelphia Intl, PA	8:00 a.m 4:30 p.m.	215-937-6937
Phoenix Sky Harbor Intl, AZ	7:30 a.m 4:00 p.m.	602-273-3300
Pittsburgh Intl, PA	8:00 a.m 4:30 p.m.	412-472-3525
Portland Intl, OR	7:30 a.m 4:00 p.m.	877-739-4636
Raleigh-Durham, NC	8:00 a.m 4:30 p.m.	919-840-2123
Reagan Washington National, DC	8:00 a.m 4:30 p.m.	703-417-8000
Salt Lake City, UT	7:30 a.m 4:00 p.m.	801-575-2400
San Antonio Intl, TX	8:00 a.m 4:30 p.m.	210-207-3433
San Diego Lindbergh Intl, CA	8:00 a.m 4:30 p.m.	619-400-2404
San Francisco Intl, CA	7:00 a.m 3:30 p.m.	650-821-8211
San Jose Intl, CA	7:30 a.m 4:00 p.m.	408-392-3600
San Juan Intl, PR	7:30 a.m 5:00 p.m.	787-253-2329
Seattle-Tacoma Intl, WA	7:30 a.m 4:00 p.m.	800-544-1965
St. Louis Lambert, MO	7:30 a.m 4:00 p.m.	314-426-8000
Tampa Intl, FL	7:30 a.m 4:00 p.m.	813-870-8700
Ted Stevens Anchorage Intl, AK	7:30 a.m 4:00 p.m.	907-465-3900
Teterboro, NJ	8:00 a.m 4:30 p.m.	201-288-1775
Washington Dulles Intl, DC	8:00 a.m 4:30 p.m.	703-572-2700
West Palm Beach, FL	8:00 a.m 4:30 p.m.	561-471-7400
Westchester Co, NY	8:00 a.m 4:30 p.m.	914-995-4860
	о.оо а.ш. т.оо р.ш.	71T 775-+000

Chapter Two The Entry Level ATC Position

Qualifications and Training

During the period from fiscal year 2007 to 2012, 3,151 controllers retired. During that same time, the FAA hired more than 7,500 new air traffic controller candidates. The projected number of new-hires is 6,200 over the next five years. This information comes from the FAA document, *A Plan for the Future: 10-Year Strategy for the Air Traffic Control Workforce, 2012–2021*, which was first released in December 2004 and is the agency's primary planning document for hiring and training new controllers. The FAA has updated the plan annually and makes adjustments to this document accordingly.^{*}

This chapter provides insight into the hiring process, the Oklahoma City Academy experience, and what training is like in the different facilities. Several Internet links are listed in Appendix 6 along with a list of forms needed for employment processing. If selected as an air traffic control candidate, you will be sent a packet of materials that includes the necessary forms.

Initial Training Requirements for ATC Specialists

To qualify for entry-level air traffic control specialist positions, applicants must achieve a qualifying score on the current FAA authorized pre-employment test. (Source: FAA JO 3120.4N, 9/30/13 Section 3.)

Many of the 981 controller candidates hired in FY 2012 had completed a two- or four-year degree from an approved CTI (College Training Initiative) college. After selection, they were required to attend and complete the FAA Academy part-task training and skills-building sessions at Oklahoma City.

The CTI program is only one of several methods the FAA uses to recruit applicants. Military veterans, military retirees (Phoenix-20 program), FAA reinstatements (PATCO), Flight Service employees, and the AT-SAT direct hire program (on a limited basis) are also methods used for recruiting. Hiring started in May 2005 and will continue possibly through 2021; normal hiring to adjust for attrition will be ongoing after that date. Direct hiring is dependent on FAA requirements.^{**}

^{*} Pages 15–20 of this chapter are adapted from page 45 of the abovementioned FAA document, and from the website, http://www.faa.gov/jobs/career_fields/aviation_careers/

^{**}See Pavel, S. R. (2012), The Evolution of the ATC Selection and Training Process. http://commons.erau.edu/jaaer/vol21/iss2/9

The FAA has increased its hiring efficiency by improving the screening process. The old nine-week screen was reduced to an eight-hour test (called AT-SAT) and saves the FAA about \$10,000 per candidate. Today, it costs the agency \$100–\$460 per candidate to administer the AT-SAT test. The old style air traffic control training academy experienced a 57 percent pass rate; numbers from the first classes in the summer of 2005 indicated a 95 to 97 percent pass rate. The FAA has added high fidelity simulation equipment to many ATC facilities to assist in training of new controller candidates who have passed the Academy courses.

It is important to note that all training is on a pass/fail basis, and depending on if and where a trainee fails, that person could be out of a job and on the street. Once a federal employee passes his or her probationary period (usually the first three to five years) they are considered permanent employees and are treated differently regarding separation. In the past, employees who failed at certain points in the training were offered employment at less complex facilities. For example, a trainee who fails enroute ARTCC might be placed in a low-level VFR tower, Automated Flight Service Station, or midsize approach-departure control facility. This may not be the case in the future because the less busy, less complex ATC facilities have been privatized.

Although the FAA Academy is no longer a screening program, it does train students in the following:

- Air Traffic Academics: principles of flight, federal aviation regulations (FAR), meteorology, and aircraft performance, characteristics, and procedures.
- Part-Task Training: applying basic controller skills, significant non-radar section.
- Skills Building: radar familiarization, radar associate training (closely mirrors actual control room environments).
- Performance Verification (Student Evaluations): current operational supervisors are brought in from the field to perform the final evaluations. (Williams, 2005, n.p.)*

See Figure 2-1 and Tables 2-1, 2-2 (pages 17–18), which outline the initial training requirements and "pathways" based on hiring source.

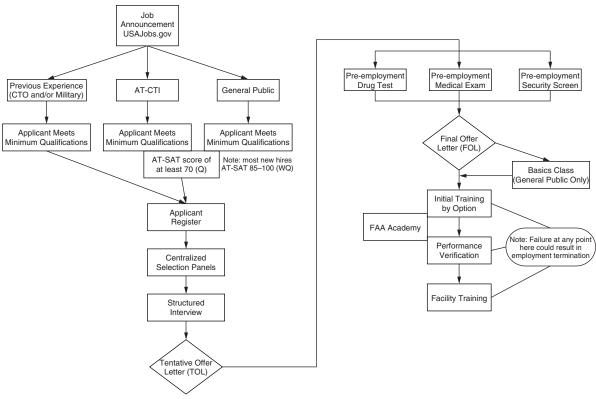
General Work Experience

General work experience is defined as any progressively responsible work. For example, a person working full-time (40 hours per week) for three years would meet the three-year general work experience requirement. A person who works part-time (20 hours per week) for six years would also meet the three-year general work experience requirement.

Education Requirements

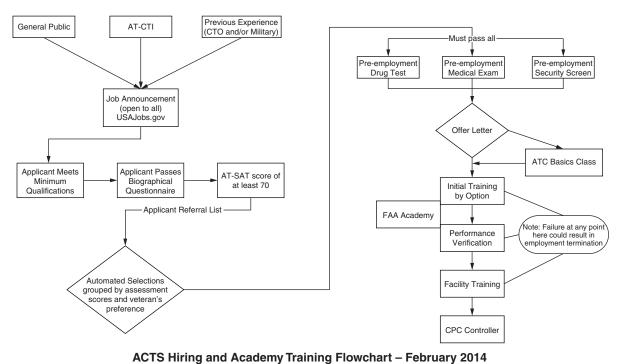
A qualifying education is defined as the successful completion of study in any field leading to a bachelor's or higher degree at an accredited college or university. In combining education and experience, one year of undergraduate study (30 semester or 45 quarter hours) is equivalent to nine months of general experience. Thus, if you had 60 semester hours or 90 quarter hours of college study, that would equal 18 months of general experience. You would need an additional 18 months of general work experience to meet the three-year work requirement. Students who will complete the amount of education needed to qualify within nine months of the test date may apply and be selected, but they must complete their studies before they begin work.

^{*} Note that sources such as this one and other helpful internet addresses are listed by chapter in Appendix 6 at the back of the book.



ACTS Hiring and Academy Training Flowchart – June 2013

Source: Adapted from "The Utility of the Air Traffic Selection and Training Test Battery in Hiring Graduates of an AT-CTI Program" DOT/FAA/AM-13/11 (June 2013, p. 2) Available http://www.faa.gov/data_research/research/research/med_humanfacs/oamtechreports/2010s/media/201311.pdf



Source: January 2014, "FAA information to AT-CTI Program schools and job announcement number," FAA-AMC-14-ALLSRCE-33537

Figure 2-1. New hiring process flowcharts (from 2013 and 2014 FAA sources).

TERMINAL FACILITY TRAINING						
Stage II Flight Data	Stage III Clearance Delivery	Stage IV Ground Control	Stage V Local Control/ Cab Coordinator	Stage VI Non-Radar Control Terminal Control	Stage VII Radar Control	
 Classroom OJT Certification 	 Classroom OJT Certification 	1. Classroom 2. OJT 3. Certification	1. Classroom 2. OJT 3. Certification	(if applicable) 1. Classroom 2. Simulation 3. OJT 4. Certification	(if applicable) 1. Classroom 2. Simulation 3. OJT 4. Certification	
Note: The order of	Stages III through V	II may be changed a	t the discretion of the	facility manager.		
		ENROUTE FACI	LITY TRAINING			
Stage IIStage IIIStage IVAssistant Controller (Flight Data)Non-Radar & Radar Associate (RA)Radar Control						
2. OJT2. Simulati3. Certification3. OJT		 Classroom Simulation OJT Certification 	Simulation DJT		 Classroom Simulation OJT Certification 	
		Note: Certification on two (2) positions qualifies a developmental to work independently and to proceed to Stage IV training.		Note: Certification positions qualifies a work independently	a developmental to	

Table 2-1. ATC facility training after passing "Stage 1"— the FAA Academy. (Note: all training is pass/fail.)

 Source: Training the Next Generation of Aviation Professionals, Reese, R. (April 2012, p.22)

 Available online at http://halldale.com/files/halldale/attachments/Reese.pdf

Hiring Source	Initial Training Requirement
General Public	Air Traffic Basics and initial qualification course(s) conducted at the FAA Academy for the appropriate option.
Air Traffic-Collegiate Training Initiative (AT-CTI)	Initial qualification course conducted at the FAA Academy for the appropriate option. AT-CTI hires are not required to attend Air Traffic Basics.
Veterans Recruitment Appointment (VRA) military controllers	VRA hires are not required to attend Air Traffic Basics. Terminal option: Initial qualification training. En Route option: En Route initial qualification training.
Retired military controllers (RMC)	Initial qualification training not required. Enter appropriate stage of field training determined by receiving facility. <i>Note:</i> Individuals assigned to RAPCON facilities must attend Course 50034, Terminal Basic Radar Training, at the FAA Academy.
Department of Defense (DOD) civilian controllers	DOD hires are not required to attend Air Traffic Basics. Terminal option: May attend initial qualification training or enter appropriate stage of field training as determined by the receiving facility. En Route option: En Route initial qualification training.
Alaskan Flight Service Training Initiative (AFTI) -or- Alaska Flight Services Air Traffic Control Specialist Hiring and Training Initiative	Initial qualification training conducted at an Alaskan Flight Service Station. <i>Note:</i> Individuals must complete Air Traffic Basics prior to initial qualification training. Enter appropriate stage of field training at an Alaskan Flight Service Station.
Former Federal Air Traffic Control Specialists (Reinstatements)	Initial qualification training not required. Enter appropriate stage of field training.

Table 2-2. Initial qualifications for new hires, based on hiring source.Source: FAA JO 3120.4N Page 4-1 09/30/13

Age Limitation

For most new-hires, the maximum entry age is 31. The maximum retirement age from actively working traffic is 56. See FAA policy websites listed in Appendix 6 for more information regarding age limitations.

Citizenship Requirements

In accordance with Presidential intent (as contained in Executive Order 11935) and congressional intent (as contained in the Treasury, Postal Service, and General Government Appropriations Act), initial appointments made after April 30, 1998 to positions in the Federal Aviation Service will be restricted to U.S. citizens and nationals (residents of American Samoa and Guam) unless, as determined by the selecting official, there is an insufficient number of well-qualified applicants; or, for a brief period, in an emergency.

Interview Requirement

Applicants must successfully complete an interview that demonstrates their ability to read, write, and understand the English language and speak it rapidly without accent or impediment of speech that would interfere with two-way radio conversation.

Medical Examination

Applicants for ATCS employment in an enroute center or a terminal must pass a rigid medical exam that includes:

Vision Standards—Applicants must have distant and near vision of 20/20 or better in each eye separately, without correction, or have lenses that correct distance and near vision to 20/20, each eye separately. Applicants for a flight service station specialist position must have distance and near vision of 20/20 or better in at least one eye, without correction, or have lenses that correct distance and near vision to 20/20, in at least one eye.

Color Vision Standards—Applicants must have normal color vision.

Hearing Standards—Applicants must have no hearing loss in either ear of more than 25 db at 500, 1000 and 2000 Hz, and no more than a 20 db loss in the better ear by audiometry, using ANSI (1969) standards.

Cardiovascular Standards—Applicants must have no medical history of any form of heart disease. A history of high blood pressure requiring medication will be subject to special review.

Neurological Standards—Applicants must have no medical history or clinical diagnosis of a convulsive disorder, or a disturbance of consciousness, without satisfactory medical explanation of the cause. They must not be under any treatment, including preventive, for any condition of the nervous system.

Psychiatric Standards—Any medical history or clinical diagnosis of a psychosis, or other severe mental disorder, is disqualifying.

Diabetes—A medical history or diagnosis of diabetes mellitus will require special review.

Substance Abuse/Dependency—A history of substance abuse/dependency, including alcohol, narcotic, non-narcotic drugs, and other substances will be investigated.

Psychological Exam—Individuals must take and pass a psychological exam (called the "16PF").

General Medical—All other medical conditions will be evaluated on an individual basis. All applicants' medical histories and current examinations will be carefully reviewed. This includes past medical records and, if applicable, a review of military medical records.

Suitability Determination and Security Investigation (SF-86)

In this U.S. government standard form #SF86, suitability adjudications will be made in accordance with applicable agency guidelines. Applicants must pass a rigid security and background investigation to qualify for Secret Security Clearance. The following issues are reviewed as part of the background and security check: general or dishonorable military discharge; government loyalty; evidence of dishonesty in an application or examination process (e.g., falsification of application); drug-related offenses; felony offenses; firearms or explosives offenses; alcohol-related incidents; willful disregard of financial obligations; derogatory employment terminations; and/or patterns and combinations of incidents that lead to questions about the applicant's behavior and intent.

Collegiate Training Initiative (CTI)

The CTI education and training program for air traffic control, developed to FAA standards, provides a pool of potential qualified applicants the FAA can consider for future air traffic control positions and increased employment opportunities for participating students. The list of schools with CTI programs in Table 2-3 is for informational purposes only. Inclusion in the list does not constitute an endorsement of any particular institution or program.

A light blue-colored state in Figure 2-2 means it has two-and four-year schools that have an agreement with the FAA, which established the CTI program in 1990.

CTI Qualification Process

CTI schools submit names of students enrolled in their program to the FAA's Aviation Careers Division (AMH-300). Names are maintained in the CTI database for tracking purposes until graduation and recommendation.

The FAA authorized pre-employment test is given just after enrollment in a CTI program. The purpose of the test is to determine whether an applicant has the aptitude to become an air traffic control specialist. Prior to testing, applicants complete and submit a citizenship paper stating that they are U.S. citizens. Those who are not U.S. citizens will not be allowed to test. After achieving a qualifying score on the FAA authorized pre-employment test, applicants are notified of the results. If an individual achieves a qualifying score, he or she is asked to complete several forms, including, for example, a geographic preference sheet and a veteran's "Self-Identification Form" for Veterans' Preference purposes.

Upon successful completion of an FAA-approved CTI program, individuals who receive school recommendation, and who meet basic qualification requirements, are included in the CTI database for employment consideration. Candidates who do not receive recommendation will not be considered for employment under this program and will not be included in the CTI database. Applicants have one chance for recommendation by school officials.

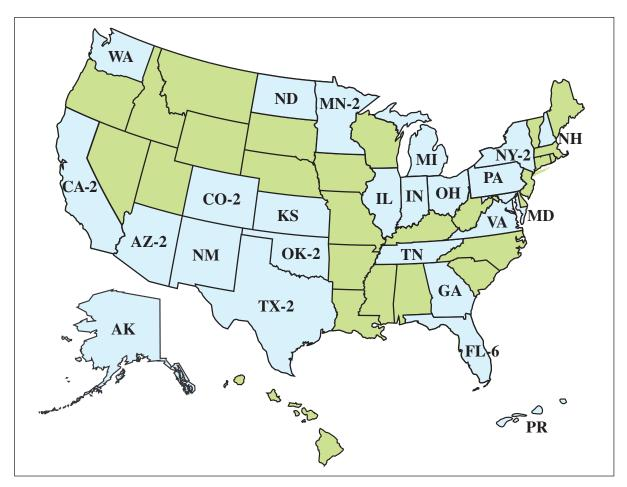


Figure 2-2. States with air traffic CTI schools (in blue). (As of December 2013.)

Note: The FAA has used the CTI program to fill vacancies in the past. At the time of publication of this book, the FAA changed the process (refer back to the flow charts in Figure 2-1). They may return to using the CTI schools in the future, therefore CTI school information is included here as well.

When it has been determined that ATCS vacancies can be filled from the CTI database, the human resources department in the various FAA regions will contact the Aviation Careers Division in Oklahoma City for a list of eligible graduates for that geographic location. Referral lists are issued based on the CTI graduates' primary geographic preference, and graduates are referred by GPA, with Veterans' Preference rules applied. Note that second and third geographic preferences are only used if a shortage exists in that location.

Candidates being considered for employment by the hiring region will begin the preemployment process, i.e., suitability, medical, and security clearances. If hired by the agency, they then attend the FAA Academy in Oklahoma City for training. Candidates who were referred but not selected are returned to the database for future referral until their eligibility expires, or they reach age 31, or they decline a position, or they are selected, whichever comes first. However, they must renew annually. Candidates may not reapply through this program if they fail to meet any qualification requirements or do not receive recommendation from school officials.

Two-year	Four-year	Two- & Four-year
Aims Community College (CO)	Arizona State University (AZ)	Middle Georgia College (GA)
Baltimore County CC (MD)	Daniel Webster College (NH)	University of Alaska (AK)
BC Community College (PA)	Dowling College (NY)	Vaughn College (NY)
Broward Community College (FL)	Embry Riddle-Prescott (AZ)	
Eastern NM University - Roswell (NM)	Embry Riddle-Daytona (FL)	
Florida Community College (FL)	Florida Institute of Technology (FL)	
Green River Community College (WA)	Hampton University (VA)	
Hesston College (KS)	IAU Puerto Rico	
Le Tourneau University (TX)	Jacksonville University (FL)	
MCTC (MN)	Kent State University (OH)	
Miami-Dade Community College (FL)	Lewis University (IL)	
Mt. San Antonio College (CA)	Metro State Denver (CO)	
Sacramento City College (CA)	Middle Tennessee State (TN)	
Texas State TC (TX)	Purdue University (IN)	
Tulsa Community College (OK)	St. Cloud State University (MN)	
	University of North Dakota (ND)	
	University of Oklahoma (OK)	
	Western Michigan University (MI)	

Note: See more information for these schools in the sources and websites listed in Appendix 6.

Table 2-3. CTI program schools

CTI Graduate Advice

Mr. Michael Lees, a CTI graduate and now a controller in Atlanta, offers some advice about the training process. This is a very basic description of how the CTI Program works. Please keep in mind that individual experiences will vary; in addition, the process might have changed since this was published, so check the FAA hiring notices for current details.

- 1. Complete all of the required classes for your degree and the CTI program.
- 2. Take the federal test being offered (AT-SAT).
- 3. Upon graduation from the CTI school and program, a notification will be sent to the CTI program director informing them that you completed the requirements (recommendation).
- 4. A service area will request a list of eligible candidates from the director. Your name will be on that list.
- 5. The FAA service area will mail you a packet of information and ask you to fill it out and send it back.
- 6. You will be scheduled for your psychological and medical tests. If qualified, your security clearance will be, "adjudicated in the positive," meaning that you have passed the security clearance. Your medical will be cleared as well.
- 7. Print your SF86 form and fill it out *early!* (It took me several months to complete.) You will also need to obtain your Selective Service Number for the SF-86 form.

- 8. Obtain a copy of all three of your credit reports: Experian, TransUnion, and Equifax. Each of these credit agencies has slightly different reporting policies, so it is not safe to assume that one report will be all you need. Check each report for accuracy of information, and correct any errors with all three agencies.
- 9. Start a list of past residences and the dates you lived in each one. Do the same thing for previous employers so you have accurate and current information. Go to the Clerk of Court in your county and ask for a Lifetime Driving Record. This will detail all your tickets and fines, which is information you need when filling out the SF86.

Training Perspective

Oklahoma City Academy Training

The following pages 23 to 39 are reprinted by permission from Michael Lees, who attended and successfully completed the FAA's Oklahoma City air traffic control training program during the summer of 2005. This journal is informational only and is not meant to be reflective of anyone else's experience.

Travel Day

You are officially on the clock beginning today and can use this travel time to prepare for the Academy. After arrival, I met other trainees for dinner, unpacked, and got ready for my first day of training.

You also need to fill out a packet of paperwork sent to you in advance. This packet contains maps, your travel voucher, and other pertinent items for your first day at work. There are several forms in the packet, many of which are a repeat of the SF 86 form. You will have to fill those out again noting any changes since your original application. They ask you to fill them out in advance, which most of us did; however, they give you plenty of time to do it there.

Day One

We found out that the north entrance to the Mike Monroney Aeronautical Center (MMAC) is the one that you want to use when you first get there. All visitors, including us, must stop at a nearby building to get the proper credentialing. At this point, they also give you a parking permit to display on your dash whenever you are on the property.

We had several people talk to us today to welcome us to the MMAC. We heard from Human Resources, the FAA Credit Union, Student Services, our instructors, Sick and Annual Leave, and a few other departments.

Some "highlights" of the day:

- Filled out lots of HR paperwork.
- Were sworn in as government employees and had to read the affidavit out loud and raise our right hands.
- Got our official MMAC identification badges.
- Took the CTI pre-hire test, which included some simple questions (IMO) about aviation and ATC, and some other questions whose answers I think we were just too tired to remember.
- Took five or so ten-minute breaks.

- Got a welcome packet with the new 7110.65 and all the updates.
- Received our aero map and lesson plans for the first chapter, and talked about some things we should concentrate on over the weekend.
- Talked about the layout of the MMAC campus with the security division.

Day Two

Today we went over the full lesson plan for the AeroCenter Map and had time to study and ask questions. We were also allowed some personal time to take care of anything we needed to take care of during business hours (all FAA or government related). Afterwards, we had a presentation on the Employee Assistance Program (EAP) and talked about the restrictions and confidentiality issues associated with seeking the help of the EAP.

Next, the medical department (CAMI) came over and spoke to us about the battery of tests and research that they use to track students over the years. To determine what qualities are most common in ATCSs, CAMI gave us a battery of psychological tests this morning that cannot be used against us and can remain anonymous if we so choose. We had the option to not take the exams, but all of us decided to take them. These tests included:

Minnesota Multiphasic Personality Inventory-2 (MMPI-2). This test contained 567 true or false questions. The answers were recorded on a scantron (which took a long time) and then submitted. This test most resembled the Cattell 16-PF exam that we all had to take to get hired in the first place.

Armstrong Laboratory Aviation Personality Survey (ALAPS). This test had 240 true or false questions. This exam was similar to the first one, except you could mark your answers on the page itself. This was a quick test to take.

Biographical Questionnaire. This test had 195 multiple choice questions asking about your biographical information. Very easy to fill out.

Applicant Background Assessment. This test had 142 multiple choice questions about education and background. Very easy to complete as well.

That is about all we did today. The battery of tests above took about 3.5 to 4.0 hours to complete.

Day Three

Today started out with a question and answer period (as has every day so far) to make sure there was nothing we were confused about or needed clarification on.

We met the program manager for the ATC program and he welcomed us to the MMAC and Oklahoma City. He then asked for volunteers to take the AT-SAT test for research and statistical purposes only.

We had the option to either take the test today, or remain behind and study our map for the entire day. If I am not mistaken, the entire class decided their time would be better spent studying and learning the map. Since it was an option, there were no consequences associated with either choice.

Day Four

Believe it or not, I don't think we met anyone new! We spent the first half of the day working on very basic phraseology and radio and interphone procedures. This was basic 7110.65 stuff. Some

people looked up the things we were talking about in the 7110 that was provided to each of us, and others just took notes and listened. We discussed hear-back and read-back errors and did some audio examples of each. After this session, we had more time to study and learn our maps, as that test is coming up next week.

After lunch, we started flight strip notations and the fundamentals of non-radar dictation on strips. We went through each box of the strip and determined which piece of information belonged there and who would update it. We then got a cheat sheet for figuring out how many miles per minute aircraft travel so we can determine how long it takes for each aircraft to get to each fix. We did several examples of this in class, and then some people headed up to the boards for problem-solving.

Another 2.5 hours on strips and markings tomorrow!

Day Five

We spent the entire day working on how to post a flight strip and flight strip markings. We covered two pages of different markings including the exact place of each marking on the actual flight strips. There are approximately 30 specific areas on a flight strip where information is placed. We have to know the exact placement location for each type of information.

We then discussed how to figure the distance and speed aircraft travel and started to learn non-radar procedures. We talked about clearances and fixes and determined how far each aircraft can travel in a given amount of time based on their true airspeed.

Everything we learned today was to prepare us for the non-radar environment. We began learning the degree divergence table found in the 7110.65, and determined how to use these tables in conjunction with our airspace.

Day Six

Today we began with a very depressing and anti-motivating briefing from an ATO representative. These are the people who will grade us on the performance evaluation ("PV") at the end of the course. They are the ones who will determine if we continue to our facility, or pack our bags and head home.

One of the ATO's responsibilities was to tell us that this is going to be very difficult for the next few weeks, and that we will most likely have a few more people drop out or fail. (We actually had one person drop out after the first day. Maybe this person's heart wasn't in it. Not exactly the most uplifting thing, however, for 0700 on a Monday morning.)

After that, we continued with our flight strip marking briefing and finished the remaining symbology that we will use on those strips while we are here at the Academy.

Our breaks appear to be getting shorter and shorter lately.

After lunch, we continued with interphone procedures for flight progress strips and learned how to communicate with each other, and other facilities, for most matters that relate to flight planning. We discussed passing inbounds, route changes, altitude changes, proper phraseology for those, and several other things.

We finished out our day with eight minutes of map study time (we are not able to leave until work is done at 1530). We will continue tomorrow on the flight strip posting, and will have our map test on Tuesday, which happens to be our first paycheck, a mere 20 days after we began our time here in OKC.

Oh yeah... plan ahead... save money... you may just need some when you get here!

Day Seven

Today we continued posting flight strips and practicing the various calls that go along with the posting and coordinating of flights through your airspace.

After lunch, we started non-radar procedures for flights through our airspace and delved into the 7110.65 to find information that was pertinent to today's briefing. We discussed some basic 7110.65 items and then headed upstairs to the non-radar lab where we looked at a non-radar problem and determined how to set up our boards for good management of the board.

We ended the day trying to run a very basic non-radar problem where we were all seriously behind the ball in both understanding and comprehension. With that said, tomorrow is a new day and holds lots of promise for us to start getting this stuff ironed out.

Tomorrow we will also take our preliminary map test to see where we are with the map and what else we need to study.

Day Eight

We started today with the continuation of non-radar board management techniques and learned how to organize and "see" traffic in a non-radar environment. We continued to delve into the letters of agreement (LOA) and SOPs that govern the decisions we make, and continued to look to the 7110.65 and rules of engagement for making decisions. After this, we all stepped outside for a class picture, which, I assume will be made available later.

We then did a map review session where each of us was called up to the front of the room and asked questions about the map. We practiced identifying the items and giving the distances between each of the fixes and airways overall. After this session, we started looking at IFR clearances and how to deliver them appropriately to FSS, pilots, and other recipients. We ended the day taking an in-depth look at a departure clearance and determining the items necessary for proper clearance. We will continue on this in the morning!

Day Nine

We finished covering departure procedures and did some practice exercises on giving clearances and departure instructions to aircraft. We also looked at how to protect holding airspace and strip marking that is associated with both of these. We also did some board management work in relation to this. We then started (and completed) altimeter and altitude lessons that deal with the 7110.65 and what it has to say about issuing altitudes and altimeter settings at different points in the NAS. We discussed where and when it is appropriate to give information on the altimeter and what the book says about proper issuance of information throughout your facility and sector. We then practiced the strip marking and phraseology associated with altimeter and altitude assignments, and then finished the day with map study time for our test in a few days.

Day Ten

Today the focus was on holding procedures. This dealt with a lot of IFR type information about holds, clearing aircraft to fixes, routing concerns, DME / RNAV fixes, standard and non-standard holding patterns and the phraseology that accompanies each. We then talked about delays into airports and how to stack and manage your holding pattern effectively.

After this, we talked about enroute arrival and approach procedures. These included strip marking and interphone procedures for calling facilities and FSS, relaying the proper information

to each, published vs. non-published routing clearances, and the phraseology that accompanies these.

We then started to learn the LOAs that directly affect the AeroCenter airspace and talked our way through several tasks we may be required to do in a non-radar and radar environment. We will have our first block exam in Day 11 and our 330 question map test on Day 12.

Day Eleven

Today was quite easy. We started by finishing all of the LOAs for the airspace that we will work and learned the radar and non-radar procedures that accompany the airspace. There are a few different fixes and procedures for when the radar and FDEP are working properly versus when they are out of service.

We then reviewed for our Block One Test. We had a question and answer period followed by the computerized test. We had an hour to complete the timed test, but most people finished in 20 to 30 minutes. This was a cumulative test on the first twelve lessons and required a little time to prepare.

We then completed an overview of Block 2, which starts tomorrow, and spent the rest of the day in personal map study time preparing for our 300 question map test at 0700 on Day 12.

Day Twelve

We started the day with our complete map test of all the airspace. Every detail is accounted for and graded. After this exam, we studied the non-radar vertical separation and applied the techniques to some strip marking and phraseology.

We then broke for lunch and, as coincidence would have it, there was a press conference about the FAA-NATCA contract negotiations being held in the MMAC building. It was interesting to see this happen right in front of us. However, there was no information given that was not covered in the other 21 press conferences that the FAA held today.

We ended the day with longitudinal separation as it applies to our airspace and non-radar procedures. We discussed some of the rules and regulations that apply to our airspace and began working on exercises to help solidify the concepts we have talked about.

Day Thirteen

We finished lateral separation techniques and ran several non-radar problems to solidify the concepts we discussed. We ran a non-radar problem, extremely slowly, explaining every move to everyone in the class. This is called a walk-through. Although there were only about 10 aircraft in the scenario, it took us several hours to walk through and coordinate everything that needs coordination. This is all we did today.

Day Fourteen

We did another walk-through on a non-radar problem to review Day 13. This problem had several other concepts we had yet to encounter in a non-radar situation, so this also took a while to complete.

We then had a lesson on longitudinal separation. At the conclusion of this lesson, we had several individual examples that we then discussed corporately. There are several different ways to solve non-radar problems, and we discussed a few of them. We also discussed the flight strip markings associated with longitudinal separation and learned all the rules for each. We ended the day with another non-radar problem that was timed. There was a little more pressure involved here, and several people felt overwhelmed. Despite that, we are all looking forward to continuing the classes.

Day Fifteen

We looked at the minimum divergence angles that can be used to minimize the standard separation for arrivals and departures. This includes multiple arrivals and departures and a mixture of the two. There are several rules a controller can use to minimize the separation standards to keep aircraft moving and get them off the ground or on the ground as requested. We also talked about the effectiveness of paper stops (non-radar) and how to use them effectively. We then prepped a scenario for us to study over the weekend and discussed a few more tips on how to figure out and solve non-radar problems.

Day Sixteen

We had several more walk-throughs of non-radar problems. If memory serves me, we ran three or four problems as an entire class. We all planned our approach to the problem, and then people were called on at random to give clearances and restrictions as necessary, based on the time in the scenario. It is becoming crucial that we know our mileages and boundary markings at this stage. We are seeing that there is little time to refer to the map, and we need to commit these items to memory.

Lastly, we began to look at the remote pilot (pseudo-pilot / pilot) position and some of the responsibilities associated with it. The remote pilot serves as the pilot for all aircraft and also serves as the approach control facilities, FSS, Class D towers, ZFW, ZHU and the AeroCenter sectors surrounding our area. The remote must keep track of everything in the scenario and make the appropriate calls at the correct times. The remote pilot is also responsible for determining exact locations of the aircraft at any given time based on the last reported fix and speed.

Day Seventeen

Today we looked at the remote pilot in detail. All of the scenarios (six in total) were geared toward teaching the remote pilot how to operate and properly serve as a remote pilot. Today was the first day we had one teacher for every two people. In each scenario, one person would act as the controller and issue as many clearances as they could, and the other would act as the remote pilot under the direction and watchful eye of the instructor. We ran five or six scenarios, each taking slightly over one hour to complete from the pre-planning stage until the end of the last aircraft. Again, while one person was serving as the controller, the focus was not on what the controller was saying, but rather on the remote pilot. The idea was to teach us how to be a good remote. While the remote pilot position is not a graded position, all strips and phraseology must be accurate at all times.

We were issued our official, rented headsets today, which we must return at the end of the course. These headsets are used in the classroom during the scenarios for practice in issuing control instructions over the radio. Even though your remote pilot is sitting next to you, using the headsets help build confidence and coordination when issuing control instructions.

Day Eighteen

We ran three more problems today. We controlled three and were the remote pilot for the same three so that all of us could run the scenario, as a controller, one time through. We ran two full scenarios before lunch and one after. We then broke and de-briefed for 30 or 45 minutes before heading home. All of the scenarios you are controlling for are graded by a teacher who is sitting right behind you and offering help from time to time. When I say graded in this case, I mean that the teacher comments on things you did well and things you did poorly. The scenarios run about 30 minutes with 15 minutes to prepare and 10 to 15 minutes to debrief the controller afterwards. During the de-briefing, you and the teacher go through all the comments and sign them. The controller gets a copy, and the other copy is placed in your MMAC file.

We will continue doing this same process for the next two weeks. More tomorrow!

Day Nineteen

As with yesterday, we completed three scenarios for each person in class to control. I failed to mention earlier that the instructors are anticipating high death tolls this first week and well into next week. This week alone, I collided enough aircraft to wipe out a small country. But that's the point! While all these problems are slightly out of the reach and comprehension of students, they force us to learn and push forward. They build on one another, so to speak. The first few scenarios were more geared toward the slight lateral separation needed to complete successfully. Most of us, however, did not successfully complete that task. The next few scenarios added departures and arrivals to the various airports and required holding for most airports. Most of us were not successful in these scenarios either, but we were now successful at the lateral separation asked for in the first few scenarios.

Today we were working with head-on situations and solving "down in front, up in back" scenarios. We also introduced holding at DME fixes instead of intersections or NAVAIDs, and added more departures and arrivals at the same time. Although we were only mildly successful at those, we are now starting to get the lateral, vertical, and longitudinal separation, and were even able to put aircraft into holding at different airports.

It appears the training is geared to keep you moving in a forward direction and pushing you to learn the previous material. This is all a push until you almost choke... then let off a bit... then push until you turn blue... then let off a bit... then push until you stop breathing... resuscitate you... then let off a bit.... I think you get the idea. I hope that puts a new perspective on this training thing we are doing out here.

Day Twenty

Today we completed four more non-radar problems before lunch and two after lunch. We started the day asking if anyone had questions and then ended the day with a review. The scenarios dealt with simultaneous departures and arrivals into most airports in the sector and several instances where re-routing must be done on the alternate airways to keep the aircraft separated.

We have been working towards a "skills check" day for all controllers. We will not be helped on anything. The teachers will merely sit back and record all violations we have. Nothing more, nothing less. From what I understand, it is used as a tool to judge our strengths and weaknesses and identify where we are in relation to where we should be. I think the majority of us are now feeling better about this non-radar beast that we are slowly starting to tame. We still have a full week of running problems before the final performance verification.

It ought to be a very interesting day tomorrow!

Day Twenty-one

We ran two scenarios each in the morning and then had our skills check scenario after lunch. Before you think it or ask... no, we cannot keep our strips for the skills check. They dispose of them immediately after the scenario. The skills check was like any other scenario with a more thorough report by the instructor on the controller's performance. The main difference was that the instructors were not allowed to speak at all until the end of the scenario, and therefore did not offer any help to us during the pre-planning stages or the scenario itself. Afterwards, we had a chalk-talk session about the days events, then headed home.

More of the same planned for tomorrow!

Day Twenty-two

More of the same today. Four scenarios in the morning, and two in the afternoon. Today we were pushed a bit further. We had multiple holding patterns happening at one time, simultaneous requests for departures, and multiple arrivals into multiple airports. Although the complexity of the problems has increased, there are only so many events they can throw at us before we have seen every situation. For example, ours today focused on using the rules for longitudinal separation (or aircraft in trail). The complexity of the scenarios just reflects the amount of tools we have in our tool box. The body counts are still high on average, but starting to subside. Instead of crashing 10 aircraft with 10 separate restrictions, most of us are killing four aircraft in one restriction. You will learn more about that later, but suffice it to say that if we fix the one bad restriction, everyone lives! Until tomorrow.

Day Twenty-three

Today we reviewed for our Block II test and took it first thing in the morning. The test covered all of the non-radar separation requirements in the 7110.65 to include lateral, longitudinal, vertical, and visual. After the test, we ran two more problems each of non-radar. We were all at about our non-radar threshold this morning. The week has been pretty long and mentally exhausting. After a quick review of the days events and an overview of the items that were missed on the test, we were dismissed an entire 4 minutes early in honor of the weekend! We only have a few more days of non-radar, a final exam and evaluation on non-radar, and then we start the radar portion of the class.

Day Twenty-four

We are slowly starting to wind-down the non-radar portion of the training. We ran three more problems today. They continue to increase in complexity and busy-ness as time goes on. We have two more days of practice and then have the non-radar performance verification written test and practical test on Thursday. That will be a long day!

Tomorrow we have two more problems, and then get to choose the problem or type of problem that we would like to work on for the last scenario of the day. We will continue to work on problems on Wednesday, and then be done on Thursday!

Day Twenty-five

Today we ran two more scenarios that were new, and then had the opportunity to run a scenario of our choice to prepare for the PV.

The scenarios were more difficult today than in the past. They appear to be getting more complicated and faster paced as time goes on. We have our final scenarios tomorrow. The two

today focused more on longitudinal separation and less on the other forms of separation. They changed several things throughout the problems, requiring us to do even more work.

Tomorrow holds the final three scenarios. They are, in theory, going to be the most complicated. It is like putting together a moving puzzle that is constantly changing. Interesting some say... frustrating as all get-out, others say.

Some classmates are rethinking their desire to be controllers as it seems like the pressure will never let up. Others think this is a big game and enjoy every minute of it. It just depends on the person.

Day Twenty-six

Today was more of the same. We ran three non-radar problems and continued to work with our teachers that come in to help us. The problems are getting increasingly more difficult. We just have a few more days to do this and we are done!

Things move fast here, but that is good because the days go by very quickly. More of the same tomorrow.

Day Twenty-seven

More of exactly the same thing we did yesterday. Nothing more than that. Sorry for the boring update.

Day Twenty-eight

Today was the performance evaluation (PV) written test, which we took at 0700. We showed up, they asked us if we had any questions, and we signed onto the computer to take our 50-question multiple-choice test, which was a combination of the other tests we have taken. After this exam, which we all passed, we began the non-radar practical performance verification. We had two groups of five and one group of four (to account for all 14 of us) going the first two runs. The scenarios were all different, so no one had an advantage over the other person.

Although slightly intimidating (at least for me), the evaluations went quite well, and all of us were asked to continue our training. That is a good thing! The biggest thing of all is that we are completely done with non-radar at the Academy. We have gotten through this part and are moving on to radar starting tomorrow. We ended the day with a briefing from the Traffic Management Unit (TMU) about how the TMU can help controllers in the field and the role that TMU plays in keeping traffic moving.

The PV non-radar practical will be taken in two groups of five and one group of four. If you are not a remote pilot or a person serving as a controller, you will be sent out of the room and on break until you are needed back in the room. All scenarios will be different tomorrow.

Day Twenty-nine

Finally, we started radar today! We began with a briefing on the radar airspace, which is slightly different from the non-radar airspace. We then talked about all the sectors, which own the airspace above those depicted on the maps, and how we do a few things in the radar room. We then reviewed all LOAs again and focused on the radar portion of them. After that, we jumped right into the DSR radar display and how things appear on the scope. We talked in depth about the full and limited data blocks and information in each. We looked at the different lists that can be moved around the screen and learned how to toggle things on and off on the radar scope.

We then moved onto beacon code assignments and talked about the requirements for assigning them and how to do that in a live environment. We briefly covered emergency situations including radio failure and hijacking. There were a few more things discussed here, but you will have to experience it in person.

Day Thirty

We started with radar identification procedures and how to determine what is an appropriate and air-tight way of identifying aircraft. We talked about the beacon code and non-beacon code identifications and how to carry them out. We looked at the different symbols shown on a radar scope, discussed the information they show, and where the information comes from. We then began looking at radar handoffs and point-outs in an automated and non-automated world. We discussed this for quite a while as there is a very important difference between the two, and this particular topic appears to be one that is a hot button with the ATO for our final PV check. After discussing the phraseology and procedural issues associated with both, we ran a very easy scenario using monitors at each station to serve as our radar scope. We then did all of our pointouts and handoffs for the scenario to acquaint us with how things are done in our sector.

Day Thirty-one

Today we continued with the radar portion of the class, particularly safety alerts, conflict alerts, mode C intruders, and E-MSAW alerts on the DSR screens and systems. We discussed radar vectoring for noise abatement, traffic, weather, and other situations that would require us to move aircraft off their requested or present routes. We talked about issuing altitude restrictions and no-gyro vectors, and finished with the MEAs and MIAs related to our airspace. We discussed radar departures and arrivals and how the approach gate, final approach fix, and final approach all come together to get the aircraft into the intended airport for landing. We learned about intercepting the ILS and how we do that in relation to the approach gate. The day ended discussion of visual approach clearances and special VFR activity and how they both relate. Lastly, we talked about contact approaches, who can issue and request them, and how they are completed.

Day Thirty-two

Today we started speed adjustments and emergencies in the enroute environment. We talked about several different scenarios where we must give speed adjustments to sequence aircraft throughout our airspace. There are certain altitudes where no speed adjustments can be made and certain aircraft that are restricted to minimum and maximum speeds, depending on altitudes. We then applied the LOAs we have learned and determined how to best meet the them with our current traffic flows. We ended this section with an instructor-led radar exercise.

In the emergencies section, we learned about a plethora of emergency situations and how the controller can be of assistance. In short, controllers just try to give any and all assistance to an aircraft in distress, and notify as many people as needed to help with the situation. We discussed VFR weather emergencies and military emergencies where additional workload is required to forward the information to the appropriate authorities. We covered unusual situations, radar and communication loss, and procedures to handle overdue aircraft.

Day Thirty-three

Today we looked at additional services and military operations. We spent quite a bit of time on issuing traffic advisories, how to effectively deal with merging targets and manage a holding stack and pattern, and information on weather, including HIWAS, FLIGHTWATCH, AWOS, ASOS, and PIREPs. The section ended with a discussion of bird advisories and the rules and regulations for those. We learned that additional services are not an optional part of the job, but mandatory if we can manage and handle the additional requests.

Next was military operations and the ins and outs of aerial re-fueling, minimums for special use airspace and ATC assigned airspace, ALTRV, military training routes, formation flights, special military flights and operations, and code names for special military operations. There are many items that need to be forwarded to different agencies when a military aircraft alters its course, so those items were also discussed in some detail. Although this section was lengthy, it was interesting.

We ended the day with a review for our Block 3 test and an overview of Block 4. We take the Block 3 test first thing in the morning.

Day Thirty-four

We began our day with the Block 3 test, and we all did relatively well. After this, we started on the position relief briefing that we will receive and give for each radar problem. We discussed all items in the briefing and listened to a few examples of a good one. Once this was done, we took a tour of the radar lab and the ghost and remote pilot labs to get a better idea of what happens in the radar room. We observed a class working on problems, so that allowed us to see a real scenario and how it all works.

After this, we discussed the PILOT system for controlling the aircraft and ran some scenarios where we were able to play around with the system and figure things out. We then went over all of the rules, regulations, and guidelines for being in the radar lab and discussed how things will run when we start there next week.

Day Thirty-five

We covered the first part of computer entry for the DSR radar units. We were in the classroom for the first part of the day going through the briefing, and then we went downstairs to practice for the first time in the radar lab.

We entered several flight plans, then practiced making changes and amendments to all the aircraft in the scenario. We only had one hour in the lab to work on the scenario, so it was a quick trip, to say the least.

After this, we were briefed on the benefit packages available to us on the last day of the Academy. We will be able to choose all of our health and federal benefits before we leave for our specific facilities. We were given this information now so we can look through it over the next three weeks and turn in our paperwork right before we leave. Our benefits will start shortly thereafter.

Day Thirty-six

We studied the voice switching and communication system (VSCS) used in conjunction with the DSR equipment at the Academy. We learned how to make and accept phone calls, holler lines, and other means of communication using the VSCS. We also continued our practice on DSR

computer entries to help set the foundation for the upcoming scenarios that start in two days. We learned a few short cuts today for entering flight plans and amending them, and learned how to manipulate the data on the radar scope. I must say that it is becoming more exciting as this is the stuff we will be doing at our facilities in just a few more weeks. All new lab instructors are joining us on the radar problems, so it is exciting to meet them and talk about their experiences.

Day Thirty-seven

We practiced entering flight plans into the D side Computer Readout Display (CDR) and making changes to active aircraft and amendments and for non-active aircraft. Then we started the first of nine-part tasking problems to get us familiar with the procedure we need to follow in certain situations. When problems are run at the Academy, we have an instructor serving as the radar controller, a student acting as a D-side controller, another student acting as a facility remote (in another room), and a Oklahoma University person acting as the pilot of the scenario (in the same room as the facility remote). As a general rule, the R-side and the pilot communicate, and the D-side and the facility remote, but we overcame it quickly.

The next few problems are geared toward allowing us to practice certain things at the same time. We will start again tomorrow.

Day Thirty-eight

We ran three problems that dealt with specific tasks we are supposed to learn. Similar to the non-radar portion of the class, we have one student act as the D-side, and we run the scenario again with that person acting as the facility remote. One of our problems had several departures as the main focus. We had to make sure there was no active traffic for the aircraft we were about to depart. This included several point-outs that needed to be done to allow the aircraft to get where it wanted to go. One of the scenarios dealt with manual handoffs to all facilities. We were simulating a computer failure at the different facilities we deal with. We then had to perform manual handoffs to each of these facilities.

Day Thirty-nine

We ran three more part-task radar problems today. We had a scenario with several IFR and VFR pop-ups that asked for flight plans and flight-following in all different areas of the scope. This accounted for two scenarios. This scenario was built on to the manual handoffs and point-outs we learned previously. The other scenario dealt with increasing our speed on scanning for traffic and point-outs, and more importantly, entering the information into the computer in a timely fashion. There were a few instances where we had to coordinate some departures in advance of releasing them because their flight time to the boundary was less than five minutes.

With that said, we only have about 13 working days left to get us up to speed for the performance evaluation on the last day. Hopefully we can all get this down by then!

Day Forty

We continued with our part-task exercises. We had to get through three more before the skills check, which is scheduled for tomorrow. As I said earlier, the part-task exercises are geared toward helping us learn a specific task in combination with what we already know and understand. Once we learn something new, we are off and running on changes to that knowledge or a new concept all together. These exercises are still one-on-one instruction with the

radar controller who is an instructor. There is a lot of interaction between the student and the instructor at this stage of the game, and we constantly communication about the aircraft on the scope and the flight strips.

Day Forty-one

Today we ran a targeted training exercise that allows us to work on the areas that we and the instructors feel are our weakest points. Once we got through these exercises, we did a skills check where a radar controller (instructor) talked to the aircraft but was not providing instruction to us. At the same time, we had an instructor who was grading us on the problem. The skills check comes before you even start running the problems, so that the instructor and student can determine which strengths and weaknesses should be addressed before the real radar problems begin. Once they do, we will have an instructor plugged in for teaching, and one on the scope to control traffic, making the experience a bit more realistic.

Day Forty-two

We ran our first three radar problems. There are two instructors per student. One acts as the radar controller and talks to the aircraft, and the other one teaches and monitors the student. There is also a paid remote pilot in the other lab that controls the movement of the aircraft and a student to serve as the other facilities. All in all, there are at least four people to help you run your problem.

Today's problems were a big step up from what we were used to in the part-task exercises, but they appeared manageable. Each problem builds on the previous one and attempts to keep comprehension just-out-of-reach of most students. This can be extremely frustrating, but it is perfectly normal. Three more tomorrow!

Day Forty-three

Same format today as yesterday. We ran two problems before lunch and one after lunch for each person. The problems are most definitely increasing in workload and complexity. Most of us are still able to keep up, but are at the brink of our speed and understanding of this whole concept. If you type fast, you are going to be a step ahead. If you cannot type fast, it is not a big deal, but it will mean that you have to be most accurate in your entries so that you do not have to go back and correct them later. Oh yeah... one thing that is messing us up a bit here. The keyboards we use in the enroute environment are different from the QWERTY and ARTS III keyboards you may have used in the past. Thankfully, the letters on the DSR keyboard are in the same place as the QWERTY keyboard, but a few of the other keys have been moved around. Not a huge big deal, but get this: The number pad, which is the only place where numbers exist on the keyboard, are just the opposite of a regular keyboard where the number 1 2 3 are on the bottom row, and the 7 8 9 are on the top row. The DSR keyboard is set up like a telephone keypad with 1 2 3 on the top and 7 8 9 on the bottom.

If you are someone who touch-types, this can really mess with your head when you get out here. You will try to enter N129SP and end up typing in a flight plan for N783SP instead. Once this is entered, you have to remove the old flight plan (with the incorrect information) and reenter a new one (with the correct information). Anyhow, it is not a big deal, these things are easy to do, just a pain in the backside to have to go back and change it when you are already behind!

Day Forty-four

Today was the same as the past two days. We all ran three problems and then went home. All problems from now on will be graded and kept in a file. We will have a total of four graded problems that will be sent to our respective facilities for their official records. No big deal! We will just keep pushing forward and focus on the immediate future. We only have seven more working days left, and then we have our final performance evaluation. We are all starting to get a bit nervous about this. LOL! We ran three problems today that started out busy and got busier as the scenario went along. According to our instructor, the last problem we ran today is a simulation of an actual work day in the center. We are constantly moving and barely able to keep up. Hopefully, in the next seven days, our speed and accuracy will continue to improve in preparation for the PV!

Day Forty-five

To help us get back into the swing of things after a long weekend, we started with Targeted Training, which is an easier problem. After we ran this scenario for all classmates, we completed a graded skills check problem to see where we were in relation to where they think we should be. The 4 to 5 graded skills checks are sent to our center as part of our Academy packet. Depending on the center that it is sent to, rumor has it there is little done with them once they arrive.

After we completed the skills check, we completed another DSR problem. This problem appeared to be easier than the previous problems, but it could just be that we are getting a bit better than we were last week. Afterwards, we had a lengthy de-briefing session with our lead instructor and talked about anything and everything that is still somewhat confusing. This helped clarify several things for us. Here's to just a few more days!

Day Forty-six

Today we were back into the full swing of things. We had, as usual, three more scenarios that increased in complexity and number of aircraft. Nothing out of the ordinary happened, though; just the same schedule as we have always had. Once again, it can be a bit frustrating to always feel behind in the problem and then hear your instructors tell you all the things you did wrong; however, it is just a phase we have to go through to get to the final performance evaluation. Nothing new to report today.

Day Forty-seven

We completed three more scenarios and talked about some of the things that we have collectively been doing wrong. We also finalized the PV schedule for Day 53, so we all know what time we are scheduled, who our radar person is going to be, and who our evaluator will be. Not that any of this helps us much (except knowing who our radar person will be). We were able to choose which instructor we wanted for our performance verification. Armed with this knowledge, we are now scheduling the scenarios carefully so that we can maximize the amount of time we have left to work with our radar person in the next three days of scenarios. For example, instead of having two random instructors for our teachers for the next few days, we will attempt to work with our PV radar person as much as possible. This way, we can iron out all of our movements and such before the actual PV.

Day Forty-eight

This morning we completed one more scenario, which had a TON of departures off every airport. This proved to be challenging for those of us who are struggling to give out clearances and listen to the radar person at the same time. Since we are on the phone so much giving departure clearances and coordinating, we are not able to listen to the radar person as much and continuously mark the strips. After this, we did another skills check problem that proved to be the most difficult one so far. This was yet another graded problem that lists our strengths and weaknesses and will be sent to our center when the time comes. Afterwards, we did a targeted training exercise with no grader behind us. The team was just us and the radar person. This was the most realistic experience thus far. We were forced to communicate well with only the radar person because there was no one else there to communicate with, i.e., the grading instructor. Our next three days will be composed of three scenarios per day as they get us ready for our final performance verification on Day 53.

Day Forty-nine

Today we ran three more scenarios that add significant workload to our daily routine. The focus appears to be building our speed on computer entries and getting it right the first time. When you have to go back and correct things, it becomes increasingly more time consuming, and you miss that much more of what is happening real time. Other than that, there was nothing too exciting that happened today.

Day Fifty

We continued doing radar problems. As usual, the complexity level is increasing, as is the importance of getting things done the first time. We are near the end of the radar problems, however, so most people are listening very carefully to instructors as they try to prepare us for the PV. You can feel the tension in the air as people begin preparing mentally for the final performance evaluation. We have multiple chalk talks to discuss the items that appear to be causing the majority of us problems. We have gotten extremely nit-picky with everything now. Even the smallest of things are being called on the carpet in hopes of teaching us how to do this in the real world. Only one more day of problems!

Day Fifty-one

Today we ran our last DSR problem. It was, without a doubt, one of the toughest and busiest problems we have had so far. We started it at 0700 and it was non-stop. This was the ultimate test to see if we could keep up! Afterwards, we ran a skills check problem as a final graded problem. This was a step down from the one we ran in the morning, but was still busy. This skills check was a final brush up before the PV tomorrow. Lastly, we ran one targeted training problem, which was not graded. There was no instructor sitting behind us; it was just for our benefit. This is how it will be for the PV, with the exception of the evaluator standing behind us, watching our every move and taking notes.

Most of us are running clearances in our heads, thinking about the restricted and MOA areas, deciphering what we are going to be doing with aircraft at the same altitude, and trying to calm our nerves. More tomorrow. Keep your fingers crossed!

Day Fifty-two...The Determining Factor

Holy cow! Although we were the first all-CTI class to pass the first time under the new system, it was not without a struggle. I have to say that the final PV was extremely fair, extremely even as far as traffic flow across the different scenarios, and well done.

Four of us ran the scenario at one time. The evaluator would come out of the radar room and call a name. You would meet him or her for the first time and have a brief conversation to help calm you down (doesn't help much IMO). Then an ATO person would come into the hall and verify that all of the pilots and ghosts in the lab were ready to go and plugged in. They would then check with all the students and make sure they were ready to go and waiting by the door. They would then head into the radar lab and make sure all of the instructors serving as our radar people and all of the evaluators, ATO, and FAA people who were there observing, were ready as well. When the green light was given, we were invited into the room with the scenario already running.

As I said before, all four people in the room were running different scenarios, so there was no need, or desire, to listen to others in hopes of catching something you may have missed. Likewise, although the scenarios were different, they were very much the same in the amount of work and calls that need to be completed.

It would not do me, or you, any good to walk you through the types of things that I saw in the scenario as they are constantly changing and being updated. With that said, I can tell you that you will run into approximately one of everything you did in class, but instead of everything happening all at one time, you will have a more steady and consistent pace that you can work at. Some problems from last week are an all-out race to try to get things done in a timely fashion and help you improve your speed. This is not the case on the PV. Things are more relaxed (as far as the timing in the scenarios). They are very reasonable.

Let me throw in one more thing here that is very important. I think some of the pomp and circumstance that went along with PV day could be a major contributor to someone not passing on the first try. For example, they will put paper up over all the windows so that you cannot see inside; you are not allowed to stand in the hallway by the radar room when scenarios are being done; the scenarios are started and stopped by the "head radar person" so there can be no unfair timing of scenarios; most evaluators do not tell you if you passed or failed until after you are sent out of the room and then called back in moments later; the ghosts and remotes are not allowed to converse with the students while the PVs are in session; however, we did see each other in the hall and expressed our mutual thanks and congratulations. The whole day looks really official with suits and ties walking around everywhere, but in reality, it is just you, your radar controller, and the evaluator that matter. The other people are for show only. I think this is what gets to people on PV day. It got to me!

I think it is best to just find your center and relax. I even suggest not being in the building when you are not running the scenario. This will help get your mind away from all the hustle and bustle that is happening behind the scenes. Our class came back together right before everyone was done with the PV to offer support and congratulate each other; however, we scattered as soon as the doors closed.

All in all, the Academy was a fast-paced experience that really brought a lot of us closer together. As with anything of this intensity, it was bitter-sweet to say our good-byes to the teachers who invested so much in our training.

P.S. If you get instructors named Buck, Gale, or Joe (JD), consider yourself extremely lucky. They will all do whatever it takes to make sure you are the most successful person you can be, both at the Academy and in your facilities. The three of them will be missed by everyone in our class. (I can only speak to these teachers because they were the ones assigned to our class. I have heard of other exceptional teachers, but did not have the privilege of working with them.)

I hope you were able to learn something from this journal. I just want people to know that it is a very personal and intense experience, and feelings of frustration, anger, hurt, and joy should be expected!

Best of luck to all of you, Michael

Facility Training

Some of the material on pages 39–40 is adapted from the FAA *"A Plan for the Future…"* document already mentioned (from pp. 21–22 in that document). During your training time, you will be allotted a certain amount of hours to certify or check out at the different positions. Many facilities now use high-fidelity simulation equipment to assist trainees and trainers. In order to achieve CPC status, the trainee must hold all ratings in their assigned area or facility. The FAA ATC publications website has a copy of the most current *Air Traffic Technical Training* (FAA Order 3120.4). This NASA website also has an excellent ATC tutorial (see footnote).*

Enroute Option

There are three main positions in the enroute center: A-side (assistant), D-side (non-radar associate or radar developmental), and R-side (radar controller). The main duty of the A-side position is to ensure that the printed flight progress strips are placed into the plastic strip holders and put into the proper sector; at times they may be asked to answer phone calls from other sectors and/or facilities. The implementation of the User Request Evaluation Tool (URET), which displays an electronic form of flight progress strips on a computer monitor, will make this position obsolete.

The D-side position is next to the R-side and assists with point-outs, resolves traffic conflicts, initiates aircraft reroutes, coordinates with other sectors and facilities via landlines and phones, and inputs revised flight information into the computer. URET allows this controller to update and reroute via a point-and-click function rather than typing on a keyboard; flight progress strips will be automatically updated with the new information.

The R-side functions as the main controller on this team and uses the radio to communicate with pilots, giving control instructions and safety alerts. He or she has overall responsibility for everything that happens in a sector, or when combined, two or more sectors (during low traffic periods or midnight to early AM work shifts).

Tower Cab Option

Air traffic controllers working in tower cabs manage traffic within a radius of a few miles of the airport. They instruct pilots during taxiing, takeoff and landing, and they grant clearance for aircraft to fly. Tower controllers ensure that aircraft maintain minimum separation distances between landing and departing aircraft, transfer control of aircraft to TRACON controllers

^{*} See http://www.faa.gov/air_traffic/publications/ and http://virtualskies.arc.nasa.gov/

when the aircraft leave their airspace, and receive control of aircraft for flights coming into their airspace. There are a variety of positions in the tower cab, such as Local Control, Ground Control, Flight Data, Coordinator, etc. Depending on the airport layout and/or size of the tower cabs (some airports have more than one tower), there can be more than one of the same types of position on duty

TRACON Option

Air traffic controllers working in TRACONs typically manage traffic within a 40-mile radius of the primary airport; however, this radius varies by facility. They instruct departing and arriving flights, and they grant clearance for aircraft to fly through the TRACON's airspace. TRACON controllers ensure that aircraft maintain minimum separation distances between landing and departing aircraft, transfer control of aircraft to tower or enroute center controllers when the aircraft leave their airspace, and receive control of aircraft for flights coming into their airspace.

TRACON airspace is divided into sectors that often provide services to multiple airports. Consolidated or large TRACONs located in major metropolitan areas provide service to several primary airports. Their airspace is divided into areas of specialization, each of which contains groups of sectors. Controllers are assigned to various positions such as Radar, Final Vector, Departure Data, etc., to work traffic within each sector. These positions may be combined or decombined based on changes in air traffic operations.

At airports with combined up/down facilities, controllers work both tower and radar traffic.

Chapter Three The AT-SAT Test

Introduction

The Air Traffic Selection and Training (AT-SAT) Examination is divided into eight separate parts—seven cognitive tests and one non-cognitive. The cognitive tests are Applied Math, Air Traffic Scenarios, Scan, Letter Factory, Analogies, Angles, and Dial Reading. The non-cognitive measuring portion of the AT-SAT, what was the "Experience Questionnaire," is now called the Biographical Questionnaire (BQ), and it is completed at the front end of the application process. Applicants who pass the BQ will be scheduled for the AT-SAT aptitude exam. Table 3-1 is a description of these AT-SAT cognitive ability tests.*

Subtest	Description
Dials (DI)	Scan and interpret readings from a cluster of analog instruments
Applied Math (AM)	Solve basic distance, rate, and time problems
Scan (SC)	Scan dynamic display to detect targets that change over time
Angles (AN)	Determine interior and exterior angle of intersecting lines
Letter Factory (LF)	Manage virtual production line, box products, perform quality control
Air Traffic Scenarios Test (ATST)	Direct aircraft to destination in low-fidelity radar simulation
Analogies (AY)	Solve verbal and non-verbal analogies
Experience Questionnaire (EQ)	Life experiences, preferences, and typical behavior in situations (The EQ was replaced by the BQ in February 2014 [note above] but the EQ may appear in later testing. To date we don't have any information about the BQ questions or format.)

Table 3-1. AT-SAT Subtests

Source: Broach, Byrne, Manning, et al, The Validity of the Air Traffic Selection and Training (AT-SAT) Test Battery in Operational Use, Page 3

Those who have taken this test reported the most difficult parts to be the Air Traffic Scenarios and the Applied Math. They also reported that one needs basic computer skills and familiarity with using a computer keyboard and mouse to take the test.

^{*} The parts of the AT-SAT are also described in detail by the "Heil and Agnew" study (April 2000), which is a source for some of the information in this chapter. The website URLs for both this study and FAA source for Table 3-1 (DOT/FAA/AM-13/3) are listed in Appendix 6.

If your AT-SAT exam score is between 70 and 84.9, you will be in the qualified group; over 85 is well qualified. FAA research found that new-hires (2007–2009) with higher AT-SAT scores had better odds of achieving CPC status than new-hires with lower AT-SAT scores (DOT/FAA/AM-13/3, March 2013).

The sample tests in this book illustrate the types of questions you will encounter on the exam, and are meant for practicing. The material is not intended to represent an actual AT-SAT exam; the actual exam may appear easier or more difficult than this practice material. Each test in the actual AT-SAT exam is conducted via computer terminal and no paper and pencils will be allowed into the test area.

The practice tests in the software that is available for download (www.asa2fly.com/reader/atc see the instructions on Page v) are meant to simulate the FAA AT-SAT test. Our programming team worked with documents related to the AT-SAT that were in public domain; we gathered anecdotal data to verify the format of the tests. All of your actual exams will be on computer—so it will be helpful to prepare for that by first getting a preview from reading these descriptions and sample tests here in the book, and then by using the software to practice test-taking. Visit the website to download updates and ensure you have the most current program and information.

The Air Traffic (ATST) and Letter Factory (LF) tests are dynamic scenario-based tests that require the use of the mouse. The scan test is also a dynamic test but requires use of the keyboard number pad. The analogies test is a static test that requires use of the mouse to view different parts of the screen and to select the correct response. The applied math, angles, and dial reading tests are static, page-turner tests that require only the use of the keyboard to select the correct response for multiple-choice questions (Heil and Agnew, 2000, p. 4).

Test-Taking Strategies

You will probably find a mix of very easy and extremely hard questions on the tests. Prioritize your work to achieve the highest possible score by skipping the hard ones and going back to them after you have answered all the easy ones. Determine what the question is asking; often the answer can be narrowed down quickly. Learn to use the process of elimination. This is especially helpful on questions that seem to demand a difficult solution. Some answers are obviously incorrect and can be eliminated immediately.

When you take the actual test, read the instructions for each part very carefully as the test monitor reads them aloud. Listen to everything that he or she says. If you do not understand something, ask questions. There is no such thing as a dumb question!

Use your time wisely as this is a timed test. Bring a watch with a second hand on it; place it in front of you on your table so you can keep accurate track of the time left for each section.

Stay calm and work rapidly. You should feel confident, but not overconfident. Do not worry that the person next to you has finished in supersonic time. When the exam is over you could have more correct answers and a higher score without finishing all of the questions.

Get a good night's sleep before exam day and eat a light breakfast. If you are tired, hungover, or eat too much, you will not be at your best. Arrive early to secure the seat you want, be mindful of where you park (not the short-term lot), and use the bathroom before the test starts. You will work mostly on the computer, but it is not a bad idea to bring pens or pencils in case you have to fill out any forms. Also bring two forms of identification, one with a photo.

Cheating on the exam is a serious offense and can disqualify a candidate. If you studied and are feeling confident, you should do well on the test. Take the time to read this book in its entirety and work through the practice tests. This book has valuable information about the FAA, how to fill out the application forms, and related applicant information.

The Practice Tests

The practice tests in this book—and in the downloadable software—are similar to the actual exam's tests for which you are given 8 hours to complete. Individual test times will vary, but we believe these reflect and simulate true exam conditions. Complete each test, correct for accuracy, then review your incorrect answers to determine how the mistakes were made. Concentrate on accuracy first, then speed. See the sample tests following each individual test's description to get an idea of test content; then use the software to practice taking a simulated AT-SAT exam.

Air Traffic Scenarios

"This test simulates air traffic situations and measures the ability to safely and efficiently guide airplanes. The test uses simple rules and does not require that candidates have knowledge of air traffic control. Candidates are presented with simulated air traffic situations as aircraft appear on the screen and must be routed to an appropriate exit or airport. All situations involve the movement of aircraft and scoring of the test is based on how quickly and accurately the aircraft are directed to their destinations. There are practice and graded scenarios of different lengths and numbers of aircraft. All inputs to the computer are by mouse button." (FAA pamphlet, p. 11)

The Air Traffic Scenarios Test (ATST) is a low-fidelity simulation of an ATC radar screen that is updated every seven seconds. The goal is to maintain, as efficiently as possible, separation and control of a varying number of simulated aircraft—represented as data blocks—within the designated airspace. Aircraft in flight can pass through the airspace or land at one of two airports within the airspace. Each aircraft's data block indicates its present heading, speed, and altitude. There are eight different headings representing 45 degree increments, three different speeds (slow, moderate, fast), and four different altitude levels (1 = lowest and 4 = highest). You will use your computer mouse to communicate and coordinate with each aircraft by clicking on the data block representing the aircraft and providing instructions such as changes to the current heading, speed, or altitude. This is how you will achieve separation and control. The ATST produces three scores for air traffic (AT): AT Efficiency, AT Safety, and AT Procedural Accuracy (Heil and Agnew, 2000, p. 3).

The basic rule for the ATC scenarios is aircraft must have five miles of radar or 1,000 feet vertical separation when flying over the same point or intersection. If these criteria are not met then they are said to be in conflict or on a collision course.

An airplane is shown with an arrow pointing in the direction of flight along with a data block. The data block shows speed (S)slow, (M)medium, or (F)fast, and altitude is indicated by 1, 2, 3, or 4 (1 is the lowest, 4 is the highest). Destination is represented by A, B, C, D being external gates, and e & f are airports. An example data block might look like "M4D fl". This plane is flying west at medium speed at the highest altitude, and will exit gate D. Planes going through an exit must leave fast and at the highest altitude, and those going to an airport need to be slow and at the lowest altitude. All planes must also be kept at least 5 miles apart from other planes or the boundary, except for airports. The plane must not touch the airport boundary.

Select a plane by clicking on the arrow. Then select the item you want to change from the list on the side of the screen. For example, click the compass to change the heading. The landing direction required for the planes to land at the airports may change randomly from the left or the right. The pilot response will be through your headset, but sometimes they ignore commands or say the wrong response. Aircraft targets will appear at random on your screen and sometimes pilots will not follow your commands. Pay attention to everything that is happening on the screen in case a pilot responds or acts incorrectly to the commands and you have to take corrective action. Separation errors, aircraft wrong exits, altitudes, or speeds are considered operational or procedural errors and points are deducted from your score. Perseverance in spite of mistakes seems to matter in the test scoring.

Some test takers have said experience with PC gaming can help with this type of test (multitasking after gathering a lot of information). A screen similar to that shown in Figure 3-1 will be presented and your task is to answer 30 questions in about 30 minutes. You can practice with the electronic version of the AT scenarios practice test included in the software available for download (www.asa2fly.com/reader/atc). These websites also may help:

ATCSimulator2: http://www.atcsimulator.com/

Big Fat Aviation Simulations: http://www.bigfatsimulations.com/



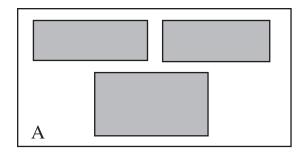
Figure 3-1. ATC Scenarios test screen

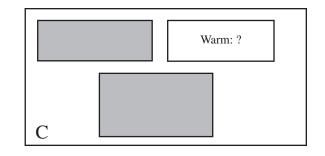
Analogies

"Air traffic controllers must solve reasoning problems by knowing which rules apply to a situation and then applying those rules. The analogies test measures reasoning ability in applying the correct rules to solve the problem." (FAA pamphlet, p. 9)

Note in the word and symbol examples (Figures 3-2 and 3-3) that some boxes are covered. You will be able to view only one at a time. As you move the mouse over a box, it will reveal the information; when you move it off, the box is covered again (follow the steps 1-4 in the figures below). The top left box contains the first word or object pair, and the top right box contains only the first word or object of the second pair. The bottom box contains the choices of the second word or object of the second pair. You can continuously go back and forth between boxes. At the time this book went to press, an electronic version of the analogy practice test was in development. Samples of analogies are provided for you to practice. The test has 57 items: 30 word analogies and 27 visual analogies. You will have 45 minutes to complete the test.

The analogies test measures a person's ability to apply correct rules and their efficient use of the rules to solve a given problem. Analogies are based on words, pictures, or figures and appear in three windows on the same screen for a given item. Test takers use a mouse to move freely between the three windows, view the different parts of the analogy, and select their answer. However, they can view only one window at a time. Window A presents the first part of the analogy, which requires subjects to infer the underlying rule. Window B contains the second part of the analogy, which requires subjects to apply the inferred rule. Window C provides subjects the opportunity to confirm their choice by selecting their answer from the available response options (Heil and Agnew, 2000, p. 3).





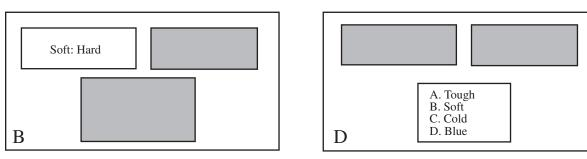


Figure 3-2. Word example

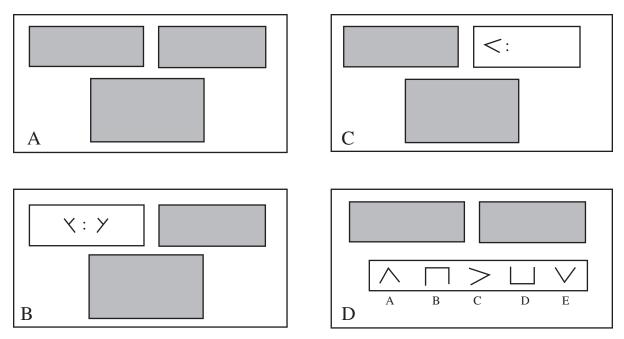


Figure 3-3. Symbols example

You can practice with the electronic version of this test included in the software available for download (mentioned at the beginning of this chapter). You might want to check with your local college or technical school career assessment office to see if they offer help in practicing with these types of tests. Additionally, these websites might help you practice:

GRE Test Preparation Practice Exercises: http://www.syvum.com/gre/

Miller Analogy Test Online Course: http://www.testprepreview.com/mat_practice.htm Abstract Reasoning Symbols: http://www.kent.ac.uk/careers/tests/spatialtest.htm

Letter Factory

"This test measures three abilities required to perform the air traffic controller job (1) preplanning and decision making; (2) thinking ahead, and (3) maintaining situational awareness. In the first of several scenarios, letters move down each conveyer belt as shown in Figure 3-4. Candidates must place the correctly colored letter in the correct color box at the bottom of the diagram using the computer mouse. Candidates are asked to move empty boxes from the storage area to the loading area, order new boxes when supplies become low, and call Quality Control when "defective" letters appear. Using the mouse, the student clicks on a colored box to fill with the same color letters." (FAA pamphlet, p. 10)

The Letter Factory test (LF) simulates four factory assembly lines, each of which manufactures one of four letters of the alphabet (A, B, C, or D) in one of three colors. The test requires that subjects use a mouse to perform multiple and concurrent tasks. Each test section begins with letters that appear at the top of the conveyor belts and move down toward the loading area, as shown in Figure 3-4. The object of the test is to load each of the colored letters into boxes that correspond to the letter's color (e.g., an orange letter must go into an orange box). Based on the letters on the conveyor belts, subjects immediately begin selecting and moving boxes to the loading area to provide just the right number and color of boxes to correctly place all

letters. Other tasks performed during the simulated factory settings include ordering new boxes when supplies become low and calling Quality Control when defective letters appear (letters that are not As, Bs, Cs, or Ds). The LF test produces two scores: LF situational awareness and LF planning and thinking ahead (Heil and Agnew, 2000, p. 3).

Every now and then the system will pause and ask a series of four questions pertaining to the previous situation. Candidates are asked to answer multiple situational awareness questions based on the rules provided for this test and previous test scenarios. A sample question would be "Which letter caused you to move the green box over?" or, "If all the letters remaining on the belt were put in their respective boxes, which letter would you need to complete the orange box?" Figure 3-5 shows the second type of question used in this test. Figure 3-4 cannot be used to answer Figure 3-5. (The figures on the actual test may be different than those depicted here.)

Along with the electronic version of the Letter Factory included in the software (available for download), you may want to practice using a computer game that requires you to focus on the screen action along with keyboard input (such as "Pong" or "Tetris").

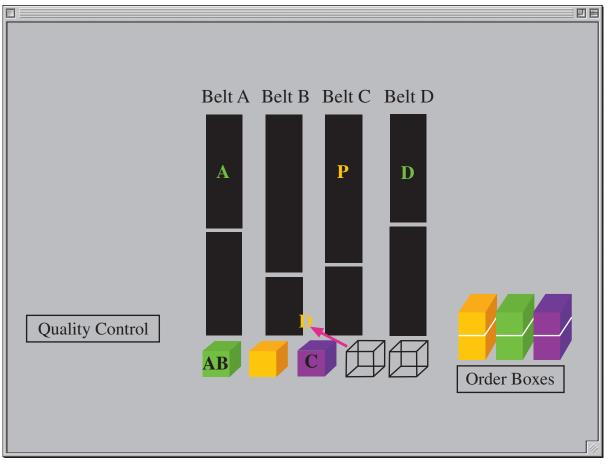


Figure 3-4. Letter factory #1–Control room Source: Morath, R., Cronin, B. & Heil, M., 2004

Which boxes should be in the loading area in order to correctly place all the letters on the belts?

- 1. One purple box and one orange box.
- 2. One green box, one purple box, and one orange box.
- 3. Two purple boxes, one green box, and one orange box.
- 4. Two green boxes, one orange box, and one purple box.

Figure 3-5. Letter factory #2–Questions Source: Morath, R., Cronin, B. & Heil, M., 2004

日日

Scan

"In this test, multiple moving blocks of data appear at random on the computer screen. The numbers that appear in the data blocks will be either inside or outside a specific range displayed on the bottom of the computer screen. Scoring is based on how quickly and accurately candidates can identify data blocks with numbers outside the specified range. You will have 18 minutes to answer as many questions as you can correctly." (FAA pamphlet, p. 4)

After the test proctor explains this test, you will be given time to practice. In the Scan test, subjects monitor a field on the screen that contains discrete objects (data blocks) that are ½-inch tall and are moving in different directions. Data blocks appear in the field, travel in a straight line for a short period of time, and then disappear. During the test, the subject sees a blue field that fills the screen, except for a two-inch white bar at the bottom. In this field, up to 12 green data blocks may be present. Each data block contains two lines of letters and numbers separated by a horizontal line. The upper line is the identifier and begins with a letter followed by a two-digit number. The lower line contains a three-digit number. Throughout the test, a range of numbers (for example 360-710) is displayed at the bottom of the screen. Subjects are scored on the time it takes them to notice and respond to lower line numbers that fall outside the specified



Figure 3-6. Scan Test screen Source: Morath, R., Cronin, B. & Heil, M., 2004

range. To respond, the subject types the two-digit number from the upper line of the block and presses enter (Heil and Agnew, 2000, p. 3).

Planes appear and disappear on the computer screen seemingly from out of nowhere, and the targets move in all different directions at dissimilar speeds. Each target will be tagged with data consisting of a name (call sign is letter and two numbers) and its speed. A speed range will be printed at the bottom of the screen, which may change at any given time during the test. You have to eliminate all planes outside of this range and ignore all those within it. To eliminate a plane, you type in the two-number designation from the call sign and press enter; the plane will change color and disappear. Your score is based on accuracy and speed.

Figure 3-6 shows planes and a range of 306-710; C20/390, F75/560, V41/610, P45/580, V85/710, T65/120, K23/250, B12/810. You will ignore (NOT key in) 20, 75, 41, 45 and 85 as these fall within the range, but you will key in 65, hit enter, key in 23, hit enter, key in 12, hit enter, etc. until the clock stops or you have no more planes to enter. Knowledge and proficiency with the computer numeric keypad on right side of a keyboard may give you an advantage.

You can practice for this test with a computer game, like Pong or Tetris, which requires you to focus on the screen action along with keyboard input.

Angles

"Air traffic controllers must recognize angles and perform calculations on those angles. The Angles test measures the ability to perform these tasks." (FAA pamphlet, p. 6)

The Angles test measures the subject's ability to recognize the measurement of angles. This test contains 30 multiple-choice questions with four response options; the goal is to work quickly and accurately (you'll have about 10 minutes). There are two types of questions on the test. The first type presents a picture of an angle and requires the subject to estimate (in degrees) the correct size of the angle (see Figure 3-7). The second type presents a measure in degrees (e.g., 35°) and asks the subject to choose the depicted angle that best represents that degree measurement (Heil and Agnew, 2000, p. 4). See Figure 3-8.

Examples of the Angles Test

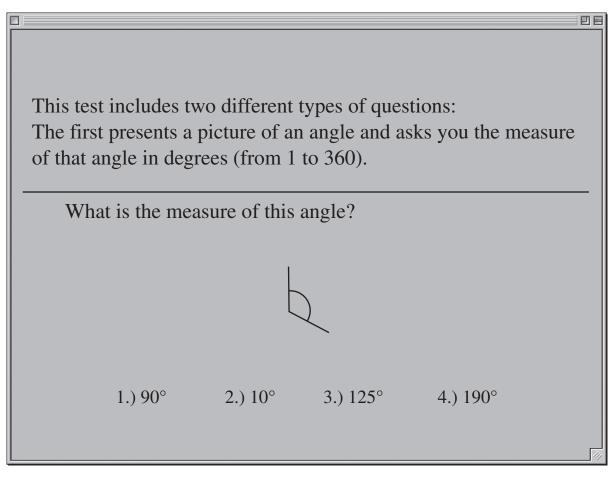


Figure 3-7. Angles test screen example Source: FAA Pamphlet

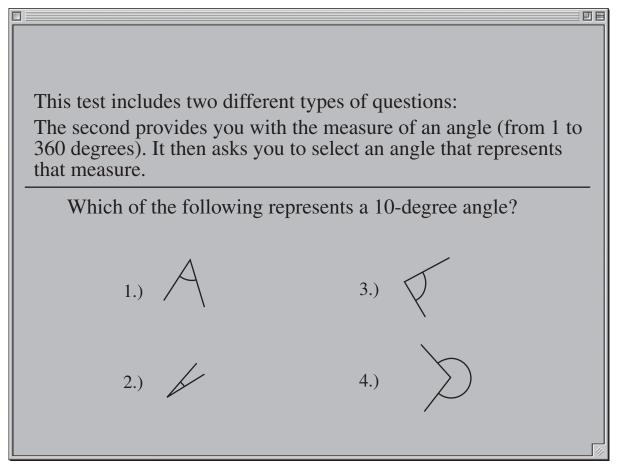


Figure 3-8. Angles test screen example Source: FAA Pamphlet

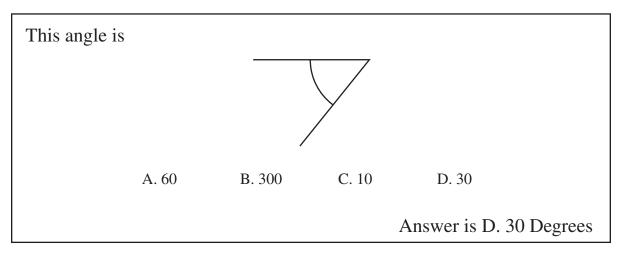


Figure 3-9. Angles test

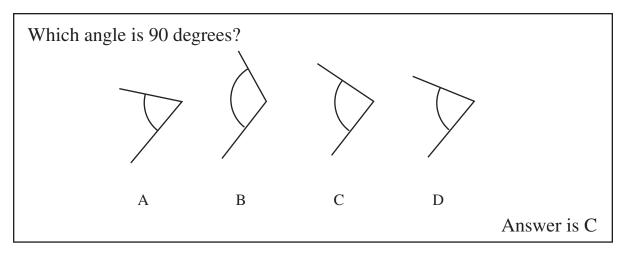
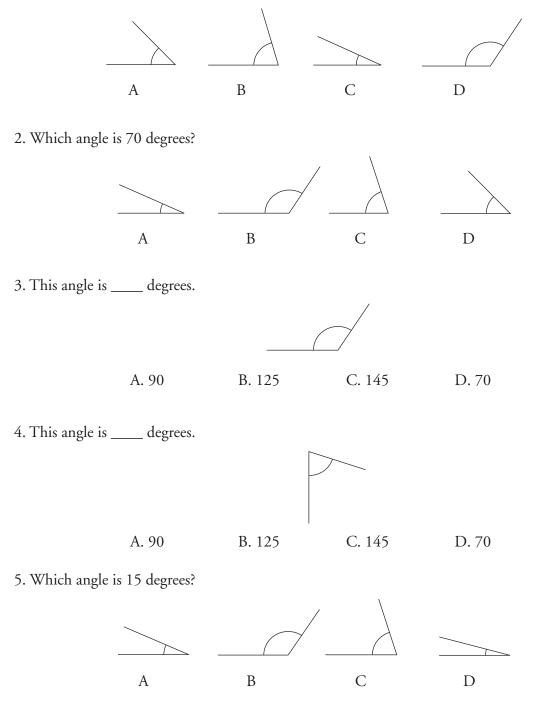


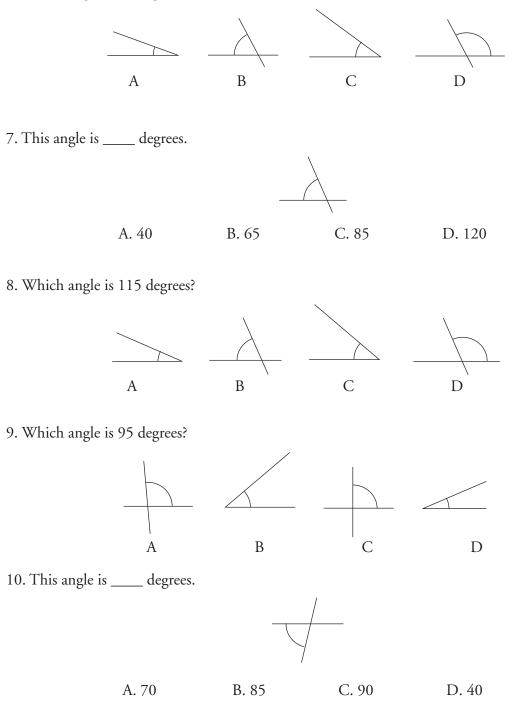
Figure 3-10. Angles test

Angles Sample Test

1. Which angle is 45 degrees?




6. Which angle is 40 degrees?



11. Which angle is 125 degrees?

А

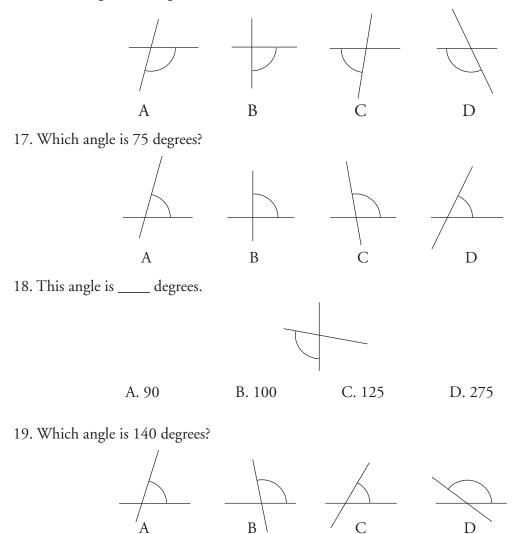


В

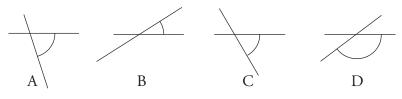
D

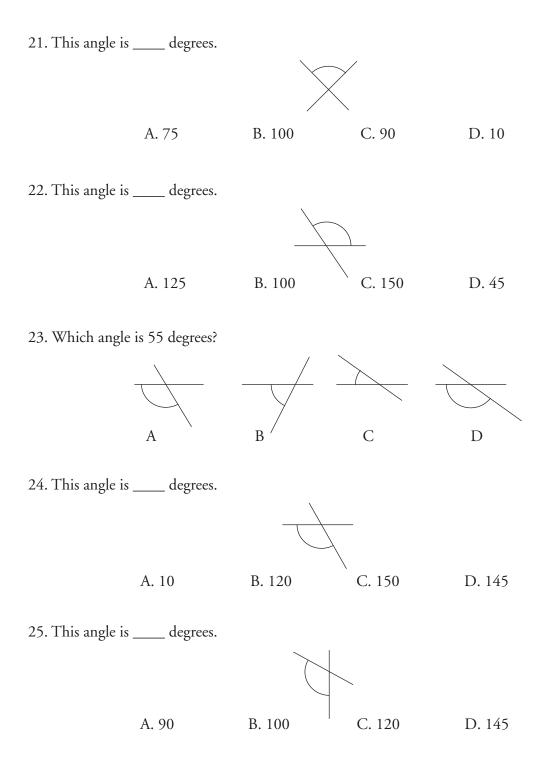
С

16. Which angle is 80 degrees?

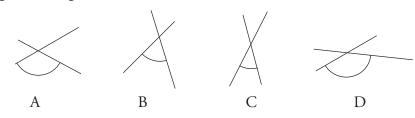


20. Which angle is 35 degrees?

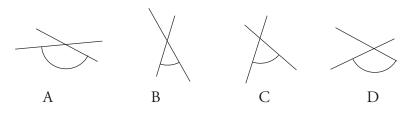




26. Which angle is 35 degrees?



27. Which angle is 145 degrees?



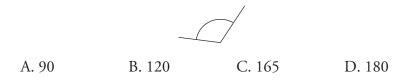
28. This angle is <u>degrees</u>.



29. Which angle is 180 degrees?



30. This angle is <u>degrees</u>.



Applied Math

"This test consists of word math problems with four possible answers for each problem. All of the questions involve calculating time, distance, or speed based on information given in the problem. All problems involve the movement of aircraft. Knowledge of knots or nautical mile terminology is not required to determine the answer. Scoring of the test is based on the number of problems answered correctly." (FAA pamphlet, p. 7)

Use the following formula (Figure 3-11) to calculate the time for the applied math part of the exam: Where T is time in minutes (60 minutes is one hour), speed is in knots or miles per hour; most questions will need this translated into miles per minute. (360 KPH or MPH / 60 minutes = 6 miles per minute.)



Figure 3-11. Calculating time

The Applied Math test contains 30 multiple-choice questions. The first five items are practice questions followed by 25 scored questions. An example of an Applied Math question is: "A plane has flown for three hours with a ground speed of 210 knots. How far did the plane travel?" Each of these questions requires the subject to make calculations based on time, speed, and distance to identify the correct answer from among four choices. (Heil and Agnew, 2000, p. 3.)

An aircraft has flown 375 miles in 90 minutes. What is the aircraft's ground speed? A. 150 kts B. 200 kts C. 250 kts D. 300 kts Answer is C. 250 knots (375=D/1.5). 1.5 is 90 minutes in hourly format.

> Figure 3-12. Math problem example Source: FAA Pamphlet

These basic math problems deal with time, speed, and distance ($D = S \ge T$). Practicing with standard math word problems might help you prepare for this test. No calculator or scratch paper is provided, and you must figure everything out in your head, similar to what a controller has to do on the job. Examples:

 1. A jet at 2,000 feet is climbing at 500 feet per minute after 12 minute; what is the altitude?

 A. 10,000
 B. 5,000
 C. 8,000
 D. 6,000

 Answer: C (D = 500 x 12)

 2. How far will a plane travel in 75 minutes if its speed is 300 KPH?

 A. 250
 B. 375
 C. 300
 D. 150

 Answer: B (D = S x 1.25) 1.25 is 75 minutes in hour format.

Figure 3-13. More math problem examples

Applied Math Sample Test

All distances are in miles; the speed is given or calculated in miles per hour (MPH).

- 1. How many miles has the aircraft traveled if it flies at 450 MPH for 2¹/₂ hours?
 - A. 1050
 - B. 1075
 - C. 1100
 - D. 1125
- 2. If a plane was traveling 200 MPH with a 15 MPH tailwind, how many miles would the plane fly in 1 hour and 45 minutes?
 - A. 315
 - B. 376
 - C. 350
 - D. 370
- 3. How many miles will an aircraft cover if it flies for 4 hours at 220 MPH?
 - A. 820
 - B. 880
 - C. 900
 - D. 980
- 4. The distance from Minneapolis to Milwaukee is 350 miles. What speed will N2540G have to maintain in order to fly this route under three hours?
 - A. 100
 - B. 110
 - C. 117
 - D. 105
- 5. An aircraft takes 9 hours to fly 1800 miles; what is the average speed in MPH?
 - A. 250
 - B. 150
 - C. 180
 - D. 200

- 6. An aircraft (150 MPH) flew over ABC airport at 1000Z and touched down at XYZ airport at 1230Z. How many miles apart are the two airports?
 - A. 375
 - B. 500
 - C. 300
 - D. 200
- 7. What time will N4105C (180 MPH) arrive at ABC airport if they departed XYZ airport (360 miles apart) at 0615Z?
 - A. 0800Z
 - B. 0915Z
 - C. 0815Z
 - D. 2015
- 8. How many miles did N74810 fly if it flew for 3¹/₂ hours at a speed of 155 MPH?
 - A. 425
 - B. 543
 - C. 625
 - D. 245
- 9. An aircraft flies from ABC to CDE to EFG and back to ABC airports every day. The distance between ABC and CDE is 90 miles; CDE to EFG 120 miles and ABC and EFG is 90. What is the average speed of the aircraft if the total flight time takes 2 hours?
 - A. 200
 - B. 180
 - C. 150
 - D. 250
- 10. N74JPC (180 MPH) is 20 minutes from flying over ABC airport. How many miles is the aircraft from this airport?
 - A. 60
 - B. 90
 - C. 20
 - D. 45

- 11. About how long would it take an aircraft (180 MPH) to make a round trip of 345 miles?
 - A. 1 hour, 30 minutes
 - B. 1 hour, 50 minutes
 - C. 2 hours, 30 minutes
 - D. 2 hours, 10 minutes
- 12. The distance between Akron, OH and Pittsburgh is 120 miles. If an aircraft can make the trip in 1 hour, 30 minutes what is the average speed in MPH?
 - A. 120
 - B. 180
 - C. 60
 - D. 80
- 13. If a plane was descending at 500 feet per minute from an altitude of 18,000 feet traveling at 165 MPH, how many miles would the plane have traveled as it descended to 14,500 feet?
 - A. 25
 - B. 19
 - C. 12
 - D. 30
- 14. What altitude will N74985 be at after 3½ minutes if they are passing 10,000 feet and climbing at 500 feet per minute?
 - A. 12500
 - B. 11500
 - C. 11750
 - D. 12000
- 15. N34285 just left 8,000 feet descending and will reach 6,000 feet in 4 minutes; what is the descent rate per minute?
 - A. 750
 - B. 250
 - C. 500
 - D. 150

- 16. If N44285 (120 MPH) left ABC airport at the same time as N72085 (180 MPH) going in opposite directions, how many miles apart would they be in 9 minutes?
 - A. 45
 - B. 27
 - C. 18
 - D. 30
- 17. After passing each other how many miles apart will N74JPC (150 MPH) and N9502A (90 MPH) be in 3 minutes?
 - A. 20
 - B. 15
 - C. 24
 - D. 12
- 18. How many miles has N74GJM flown after 18 minutes at a speed of 360 MPH?
 - A. 208
 - B. 108
 - C. 125
 - D. 648
- 19. The distance from Omaha to Des Moines is 135 miles. What is N700SC's speed if it takes 75 minutes to fly this route?
 - A. 108
 - B. 170
 - C. 135
 - D. 216
- 20. How many miles has the aircraft traveled if it flies at 250 MPH for 2 hours 45 minutes?
 - A. 500
 - B. 857.5
 - C. 1100
 - D. 687.5

- 21. N74985 (240 MPH) is climbing at 1,500 feet per minute and has just left ABC airport. How far from the airport and at what altitude will the aircraft be at after 5 minutes of flight?
 - A. 10 miles, 5500 feet
 - B. 40 miles, 7500 feet
 - C. 20 miles, 7500 feet
 - D. 75 miles, 500 feet
- 22. How many miles apart are New York City and Cleveland if N74985 (280 MPH) takes 1 hour, 30 minutes to fly between these cities?
 - A. 500
 - B. 420
 - C. 280
 - D. 685
- 23. What is N700SC's speed (in MPH) if it can fly 75 miles every 15 minutes?
 - A. 450
 - B. 150
 - C. 275
 - D. 300
- 24. How many minutes will it take N74GJM (360 MPH) to fly from Des Moines to Omaha (135 miles).
 - A. 23
 - B. 36
 - C. 15
 - D. 30
- 25. Phoenix to Tucson roundtrip is 200 miles. How many minutes will it take N74985 to fly from Tucson to Phoenix at a speed of 240 MPH?
 - A. 15
 - B. 35
 - C. 25
 - D. 30

26. How many miles will an aircraft cover if it flies for 1 hour, 15 minutes at 180 MPH?

- A. 175
- B. 225
- C. 180
- D. 360
- 27. After passing each other how many miles apart will N74985 (180 MPH) and N1502E (180 MPH) be in 5 minutes?
 - A. 16
 - B. 12
 - C. 24
 - D. 30
- 28. If a plane was taking off and climbing at 380 feet per minute at 205 MPH, what is the altitude of the plane after it traveled 115 miles?
 - A. 12,750
 - B. 10,500
 - C. 18,000
 - D. 15,000
- 29. N749PA (150 MPH) is climbing at 600 feet per minute and has just left CDE airport. What altitude and how far from the airport will the aircraft be after 10 minutes of flight?
 - A. 5500 feet, 20 miles
 - B. 7500 feet, 40 miles
 - C. 6000 feet, 25 miles
 - D. 60000 feet, 25 miles
- 30. How many miles did N48101 (270 MPH) fly if it if it took 1hour, 30 minutes to get to the destination airport?
 - A. 270
 - B. 405
 - C. 135
 - D. 540

Dial Reading

"Air traffic controllers must be able to perceive visual information quickly and accurately and perform simple processing tasks like comparisons. The Dial Reading test assesses ability to read dials quickly and accurately." (FAA pamphlet, p. 5).

The Dial Reading test measures the subject's ability to quickly identify and accurately read certain dials on an instrument panel. Subjects are asked to choose from one of five answers for each question about a given display. The test consists of 20 questions. Individuals pace themselves against the display of time remaining in the subtest. They are advised to skip difficult items and return to them at the end of the test. Each panel consists of seven dials in two rows. Each of the seven dials contains unique flight information, e.g., air speed, fuel, temperature. (Heil and Agnew, 2000, p. 4.)

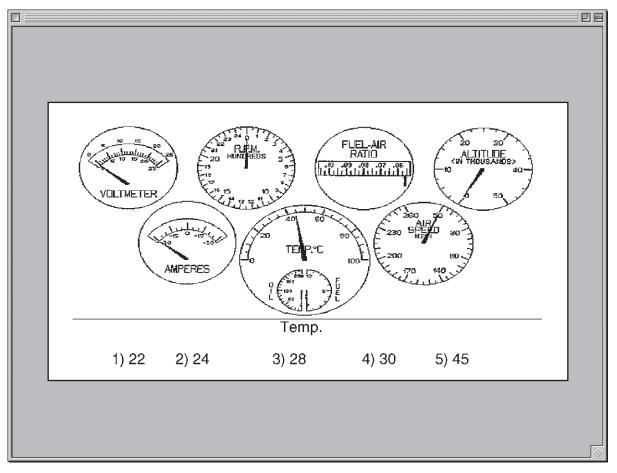


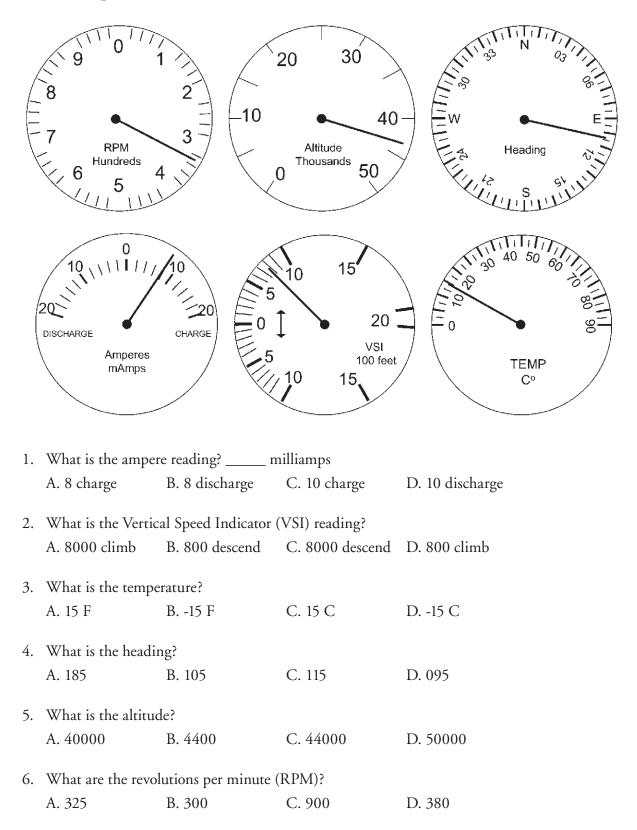
Figure 3-14. Dials test screen example Source: FAA Pamphlet

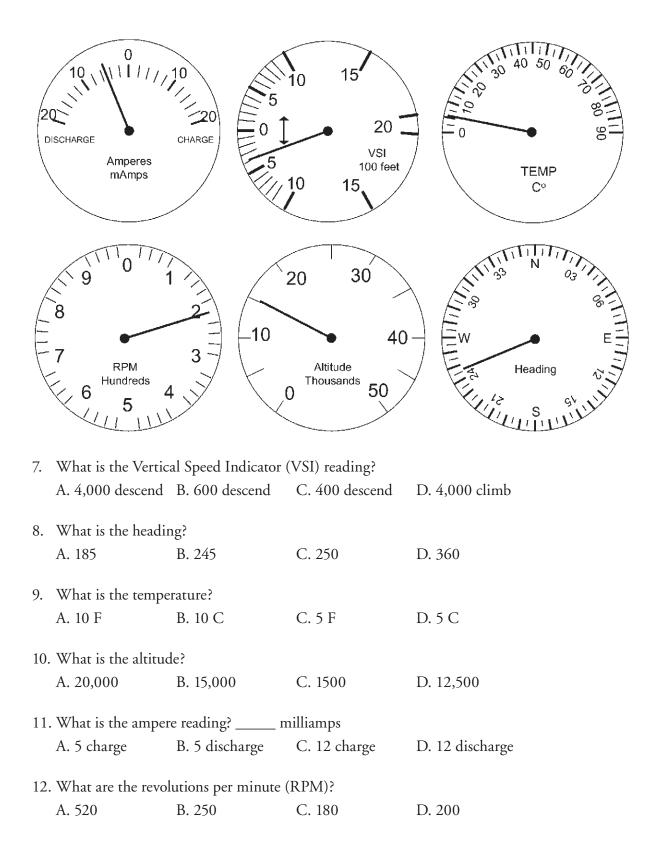
This test requires the applicant to answer multiple-choice questions based on information presented in multiple airplane instruments (explanation on how to read each instrument is given). Examples of the questions:

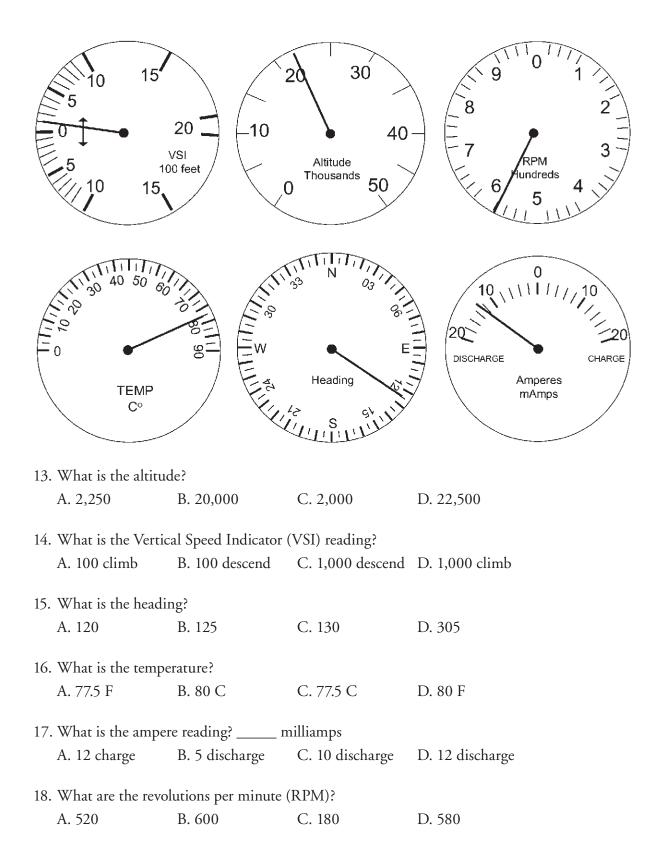
```
What is the altimeter reading?
A. 10,500 ft. B. 13,000 ft. C. 10,000 ft. D. 1,050 ft.
Answer: D
What is the voltmeter reading?
A. 8 Volts B. -8 Volts C. 10.5 Volts D. 9 Volts
Answer: B
```

Figure 3-15. Dials test questions example

Dials Sample Test







Heading		TEMP C°	0 10 10 11 11 11 10 10 20 20 20 20 20 Discharge Charge Mamps	
8 7 RPM Hundreds 6 5 11 11 0 17 0 17 17 17 17 17 17 17 17 17 17		20 30 4 Altitude Thousands 50	0 10 15 0 20 VSI 100 feet 10 15	
19. What is the headin A. 170	ng? B. 165	C. 160	D. 345	
20. What is the temperature?				
A. 65 C	B. 75 C	C. 65 F	D. 75 F	
21. What are the revolutions per minute (RPM)?				
A. 700	B. 670	C. 660	D. 6600	
22. What is the altitude?				
A. 30,000	B. 35,000	C. 3,500	D. 40,000	
23. What is the Vertical Speed Indicator (VSI) reading?A. 500 descend B. 5,000 descend C. 5,000 climb D. 500 climb				
24. What is the ampere reading? milliampsA. 10 chargeB. 7 dischargeC. 7 chargeD. 10 discharge				
			0	

Experience Questionnaire

"Air traffic controllers must possess certain work-related attributes to perform their job well. This test determines whether candidates have these attributes by asking about past experience. There are no correct or incorrect answers. People respond differently based on what is true for themselves." (FAA pamphlet, p. 8)

It is unknown if the Experience Questionnaire results count toward your final AT-SAT score so it is a good idea to do your best on this part. It is similar to the psychological PF-16 exam, and responses are kept confidential. On the following example pages, there are phrases describing people's behaviors. The test will have one of the rating scales below for you to describe how accurately each statement describes you. Describe yourself as you generally are now, not as you wish to be in the future. Describe yourself as you honestly see yourself in relation to other people of the same sex and similar age. Read each statement carefully and then answer with the response that corresponds to the number on the scale. Scale values could be something similar to the list below. There are no correct answers—respond to each statement as if you are saying. "I [statement]."

- A. Definitely True D. Somewhat False
- B. Somewhat True E. Definitely False
- C. Neither True nor False

Experience Questionnaire Sample

- 1. Am a very private person.
- 2. Am hard to get to know.
- 3. Am not interested in other people's problems.
- 4. Am skilled in handling social situations.
- 5. Can handle a lot of information.
- 6. Do things according to a plan.
- 7. Enjoy being reckless.
- 8. Feel others' emotions.
- 9. Get caught up in my problems.
- 10. Get upset easily.
- 11. Have a strong need for power.
- 12. Have persuaded others to do something really adventurous or crazy.
- 13. Leave a mess in my room.
- 14. Love order and regularity.
- 15. Make plans and stick to them.
- 16. Pay attention to details.
- 17. Rarely get irritated.
- 18. Start conversations.
- 19. Talk to a lot of different people at parties.
- 20. Waste my time.
- 21. Am always prepared.

- 22. Am indifferent to the feelings of others.
- 23. Am on good terms with nearly everyone.
- 24. Am the life of the party.
- 25. Carry the conversation to a higher level.
- 26. Don't get excited about things.
- 27. Feel at ease with people.
- 28. Feel threatened easily.
- 29. Get caught up in the excitement when others are celebrating.
- 30. Grumble about things.
- 31. Have a vivid imagination.
- 32. Inquire about others' well-being.
- 33. Leave my belongings around.
- 34. Love to help others.
- 35. Neglect my duties.
- 36. Prefer friends who are excitingly unpredictable.
- 37. Rarely worry.
- 38. Sympathize with others' feelings.
- 39. Think of others first.
- 40. Will not probe deeply into a subject.
- 41. Am exacting in my work.
- 42. Am interested in people.
- 43. Am quick to understand things.
- 44. Avoid dangerous situations.
- 45. Catch on to things quickly.
- 46. Don't like to draw attention to myself.
- 47. Feel comfortable around people.
- 48. Find it difficult to approach others.
- 49. Get chores done right away.
- 50. Have a good word for everyone.
- 51. Have difficulty imagining things.
- 52. Know how to captivate people.
- 53. Like order.
- 54. Love to think up new ways of doing things.
- 55. Often feel uncomfortable around others.
- 56. Push myself very hard to succeed.
- 57. Shirk my duties.
- 58. Take charge.
- 59. Try to surpass others' accomplishments.
- 60. Worry about things.
- 61. Am full of ideas.

- 62. Am not highly motivated to succeed.
- 63. Am quiet around strangers.
- 64. Become overwhelmed by events.
- 65. Continue until everything is perfect.
- 66. Don't mind being the center of attention.
- 67. Feel excited or happy for no apparent reason.
- 68. Follow a schedule.
- 69. Get irritated easily.
- 70. Have a rich vocabulary.
- 71. Have excellent ideas.
- 72. Know how to comfort others.
- 73. Like to act spontaneously.
- 74. Make friends easily.
- 75. Often forget to put things back in their proper place.
- 76. Rarely enjoy behaving in a silly manner.
- 77. Show my gratitude.
- 78. Take offense easily.
- 79. Wait for others to lead the way.
- 80. Worry about what people think of me.
- 81. Am good at many things.
- 82. Am not interested in abstract ideas.
- 83. Am relaxed most of the time.
- 84. Begin to panic when there is danger.
- 85. Do not have a good imagination.
- 86. Don't talk a lot.
- 87. Feel little concern for others.
- 88. Get angry easily.
- 89. Get so happy or energetic that I am almost giddy.
- 90. Have a soft heart.
- 91. Have little to say.
- 92. Know how to get around the rules.
- 93. Like to tidy up.
- 94. Make people feel at ease.
- 95. Often worry about things that turn out to be unimportant.
- 96. Rarely get caught up in the excitement.
- 97. Spend time reflecting on things.
- 98. Take time out for others.
- 99. Want to be in charge.
- 100. Would never go hang gliding or bungee jumping.

From "International personal Item Pool: (http://ipip.ori.org), 2001.

Chapter Four ATC Knowledge Questions

These questions are not on the AT-SAT test, but you should start acquiring this knowledge if you plan to pursue an ATC career. This knowledge comes from study of the FAA's *Air Traffic Control Handbook*, or "Order FAAH 7110.65," and the *Aeronautical Information Manual* (AIM)'s sections on air traffic control and procedures. Answers with explanations and references for these questions begin on page 98.

- 1. Course alignment accuracy of the VOR is plus/minus _____ degrees.
 - A. 1
 - B. 3
 - C. 2
 - D. 4
- 2. It is the responsibility of the ______ to determine the final (within 2 miles of the airport) landing sequence between aircraft under its control.
 - A. approach controller
 - B. center controller
 - C. flight service station
 - D. control tower
- 3. When the wind is less than 5 knots, which of the following runways should be used?
 - A. Pilot's choice
 - B. Any runway
 - C. Controller's choice
 - D. Calm wind

- 4. The _____ controller manages aircraft operations on the airport movement area except the active runway(s).
 - A. ground
 - B. local
 - C. radar
 - D. non-radar
- 5. Airport Traffic Control Towers (ATCT) provide for both preventive and positive control of VFR and IFR aircraft around airports where they are located.
 - A. True
 - B. False
- 6. What is the minimum vertical separation (in feet) required between IFR aircraft below FL 290?
 - A. 1,000
 - B. 2,000
 - C. 3,000
 - D. 4,000
- 7. A controller provides ______ separation until some other type of separation can be established for IFR aircraft on the same route in the same direction.
 - A. visual
 - B. lateral
 - C. vertical
 - D. longitudinal
- 8. In radio communications, the phrase *"have numbers"* is not the same as the pilot having the information contained in the current ATIS broadcast.
 - A. True
 - B. False
- 9. Glidepath information for the ILS is useable when flying
 - A. outbound-back course.
 - B. inbound-front course.
 - C. inbound-back course.
 - D. outbound-front course.

- 10. In handling a normal IFR aircraft on a flight from Chicago to Las Vegas, the facilities involved could include ______.
 - A. center
 - B. tower
 - C. approach control
 - D. all of the above
- 11. Letters of Agreement (LOA) are used between centers and towers to ensure correct procedures or delegate airspace control.
 - A. True
 - B. False
- 12. What is the first duty priority of controllers?
 - A. providing advisories within 10 miles of the airport
 - B. issuing weather advisories
 - C. vectoring aircraft to the airport
 - D. none of the above are correct
- 13. Tower Local Control provides both positive and preventive control instructions.
 - A. True
 - B. False
- 14. Spaces 10-18 on the approach/departure control flight progress strip are used for
 - A. altitude data.
 - B. route information.
 - C. facility specific data.
 - D. aircraft identification data.

15. A degree divergence chart is primarily used to apply ______ non-radar separation.

- A. vertical
- B. lateral
- C. longitudinal
- D. visual

- 16. Which aircraft equipment suffix (transponder) indicates the aircraft is equipped with DME and altitude data capabilities displayed on ATC radar scopes?
 - А. Х
 - B. C
 - C. A
 - D. T
- 17. Flight progress strips are pieces of paper used to record aircraft movement.
 - A. True
 - B. False
- 18. Corrections for altitude data on a flight progress strip are made by using a single line to delete the wrong information.
 - A. True
 - B. False
- 19. _____ is usually the lowest altitude that can be assigned by ATC on a Victor airway.
 - A. MXA
 - B. MSA
 - C. MVA
 - D. MEA

20. The transfer of _____ point is _____.

- A. communications; after the aircraft crosses the receiving controller's airspace.
- B. control; after the aircraft crosses the receiving controller's airspace.
- C. communications; before the aircraft crosses the receiving controller's airspace.
- D. control; before the aircraft crosses the receiving controller's airspace.
- 21. When using vertical separation, the lead aircraft must always be same speed or faster.
 - A. True
 - B. False

22. When using lateral separation, the lead aircraft must always be same speed or faster.

- A. True
- B. False

- 23. When using longitudinal separation, the lead aircraft must always be same speed or faster.
 - A. True
 - B. False

24. Holding pattern airspace to be protected is a form of lateral separation.

- A. True
- B. False
- 25. Radar separation is ____ miles when both aircraft are less than 40 miles from the antenna.
 - A. 3
 - B. 5
 - C. 10
 - D. none of the above
- 26. Two or more aircraft estimated to occupy the same airspace in less than ten minutes are considered to be
 - A. separated.
 - B. in conflict.
 - C. separated if they are talking to different ATC facilities.
 - D. no problem, if one of the aircraft are in the clouds (the no-see'em factor).
- 27. Two of more air traffic control facilities can control an aircraft at the same time.
 - A. True
 - B. False
- 28. _____ are used between two facilities (external coordination) and ______ are used for facilities (external coordination).
 - A. Letters of Agreement; Ops letters
 - B. Ops letters; Letters of Agreement
 - C. AIM; Ops letters
 - D. Letters of Agreement; 7110.65

- 29. When using ______ separation minima the transfer of communication shall be made _____ minutes before the aircraft is estimated to reach the boundary unless otherwise agreed to by the control and/or communication facilities concerned.
 - A. nonradar; 3
 - B. nonradar; 5
 - C. radar; 3
 - D. radar; 5
- 30. Air traffic control is defined as the orderly, safe and careful flow of airplanes through designated airspace.
 - A. True
 - B. False
- 31. Letters of Agreement (LOA) are used between centers and pilots to ensure correct phraseology.
 - A. True
 - B. False
- 32. The transfer of control point is ______ the aircraft crosses the receiving controller's airspace.
 - A. any time after
 - B. five minutes after
 - C. five minutes before
 - D. when
- 33. ATC is described as being "situational" with weather conditions being the primary factor in delays.
 - A. True
 - B. False
- 34. A Certified Professional Controller (CPC) has all the appropriate ratings for his or her area of assignment.
 - A. True
 - B. False

- 35. The first three items in an ATC departure clearance are aircraft identification,
 - A. clearance limit, and route of flight.
 - B. clearance limit, and altitude.
 - C. altitude, and route of flight.
 - D. clearance limit, and holding instructions.
- 36. The pilot-in-command of an aircraft shall comply with all provisions of an ATC clearance unless an amended clearance has been obtained or
 - A. conducting formation flight operations.
 - B. participating in a speed run.
 - C. operating aircraft in IFR conditions.
 - D. in an emergency situation.
- 37. The purpose of an ATC clearance is to
 - A. relieve controller stress.
 - B. provide classified instructions to pilots.
 - C. prevent collision between known aircraft.
 - D. provide for emergency situations.
- 38. VFR aircraft operating in uncontrolled airspace
 - A. should set their transponder to 1200.
 - B. must always use air traffic control services.
 - C. can contact ATC by radio.
 - D. are prohibited from contacting ATC.
 - E. A and C are correct.
- 39. Flight progress strips are unofficial government documents used to record aircraft movements.
 - A. True
 - B. False
- 40. Which is NOT a part of the clearance items spoken by a controller?
 - A. aircraft ID
 - B. departure speed
 - C. clearance limit
 - D. route of flight

- 41. ATIS is the continuous broadcast of recorded
 - A. information alerting pilots of radar-identified aircraft when their aircraft is in dangerous proximity to terrain or an obstruction.
 - B. nonessential information to reduce radio congestion.
 - C. non-control information in selected high activity terminal areas.
 - D. sky conditions report limited to ceilings below 1,000 feet and visibility less than 3 miles.
- 42. A conflict is defined as two or more aircraft
 - A. (IFR) estimating the same fix at the same altitude within 10 minutes of each other.
 - B. (IFR) holding at the same fix at the same altitude at the same time.
 - C. IFR and VFR departures within one minute of each other.
 - D. all of the above are correct.
 - E. A and B are correct.
- 43. A departure leaves the airport climbing through an arrival, which is over a point 45 miles northwest; both are converging toward the same VORTAC (ETA within 10 minutes).
 - A. Separation is required as the protected airspace for each does NOT overlap.
 - B. The controller must provide some type of separation.
 - C. The transferring controller must make sure there are at least 1,000 feet between the two aircraft.
 - D. No separation is required as there is no conflict.
- 44. Two aircraft are arriving at the same airport and one is estimating to be over IAF for the ILS twenty (20) minutes before the second aircraft.
 - A. Separation is required as the protected airspace for each does NOT overlap.
 - B. The controller must provide some type of separation.
 - C. The transferring controller must make sure there are at least 1,000 feet between the two aircraft.
 - D. No separation is required as there is no conflict.
- 45. An aircraft, arriving at the airport, has reported leaving 8,000 for 4,000 and another aircraft is overflying the airport VORTAC at 6,000 (both estimating a common fix at 9 minutes apart).
 - A. Separation is required as the protected airspace for each does NOT overlap.
 - B. The controller must provide some type of separation.
 - C. The transferring controller must make sure there are at least 1,000 feet between the two aircraft.
 - D. No separation is required as there is no conflict.
- 84 Air Traffic Control Career Prep

- 46. Two aircraft are in the approach controller's airspace and are arriving at the same airport, assigned to hold over the IAF fix for the ILS at least 1,000 feet apart.
 - A. Separation is required as the protected airspace for each does NOT overlap.
 - B. The controller must provide some type of separation.
 - C. The transferring controller must make sure there are at least 1,000 feet between the two aircraft.
 - D. No separation is required as there is no conflict.
- 47. Two aircraft are requesting to depart the same airport at the same time and are assigned courses which will take one northeast and the other to the west (courses diverge by 135 degrees).
 - A. Separation is required as the protected airspace for each does NOT overlap.
 - B. The controller must provide some type of separation.
 - C. The transferring controller must make sure there are at least 1,000 feet between the two aircraft.
 - D. No separation is required as there is no conflict.
- 48. VORs are identified by _____ letters in Morse Code.
 - A. 1
 - B. 2
 - C. 3
 - D. 4

49. The navigational aid designed specifically for military needs is

- A. VORTAC.
- B. VOT.
- C. TACAN.
- D. VOR.

50. What is the correct phraseology for issuing the runway?

- A. Runway Thirty
- B. Runway One Zero
- C. Nine is the Runway
- D. Runway Forty

51. The President of the United States uses what call sign when flying aboard a civil aircraft?

- A. Air Force One
- B. Marine One
- C. Executive One
- D. President One

52. Pilots can be cleared for the contact approach

- A. only between sunset and sunrise.
- B. when issued by the controller.
- C. anytime a controller feels they will have an operationally advantage.
- D. if pilot requests and ground visibility is at least 1 SM.

53. What are the emergency radio frequencies for aviation use?

- A. 122.5 and 243.0
- B. 121.5 and 240.1
- C. 121.5 and 243.0
- D. 122.0 and 235.0

54. Which of the following can be found on a Sectional Chart?

- A. Airports
- B. Airspace
- C. NAVAIDs
- D. All of the above
- 55. What does the abbreviation ATIS mean?
 - A. Aviation Training in Service
 - B. Automatic Traffic Information Service
 - C. Automatic Terminal Information Service
 - D. Applied Traffic Intrail Separation

56. _____ need not be given when radar identification is made by position correlation.

- A. Location
- B. Turns
- C. Time check
- D. Position information

57. The number 9 is spoken

- A. nine.
- B. niner.
- C. neine.
- D. none of the above.

58. Aircraft may discontinue reporting over compulsory reporting points

- A. after the first fix.
- B. never.
- C. any time they feel like it.
- D. after radar contact by ATC.
- 59. The first duty priority of an air traffic controller is
 - A. providing radar advisories.
 - B. separation of IFR traffic.
 - C. coordinating search and rescue.
 - D. relaying traffic advisories to VFR aircraft.
- 60. The emergency transponder code is
 - A. 7700.
 - B. 7100.
 - C. 7600.
 - D. 1200.
- 61. Clear aircraft to hold over different fixes at the same altitude whose holding pattern airspace areas
 - A. do not touch.
 - B. are at least 7 miles apart.
 - C. do not overlap.
 - D. are at least 10 miles apart.
- 62. Standard Instrument Departure (SID) procedure is
 - A. used to simplify clearance delivery.
 - B. used to assist IFR pilots to avoid obstacles during departure.
 - C. an ATC coded departure procedure.
 - D. all of the above are correct.

- 63. How does a controller make corrections on a flight progress strip?
 - A. Draw a single line through the error (except altitude data; "X" that out).
 - B. Erase the mistake completely.
 - C. Scratch out the error.
 - D. Inform his/her supervisor.
- 64. A Category III aircraft landing behind a Category I aircraft requires ______ feet of runway separation.
 - A. 1,500
 - B. 6,000
 - C. 4,500
 - D. 3,000

65. A red "E" marked on a flight progress strip is used to show

- A. an aircraft in excellent condition.
- B. clearance has been issued to land.
- C. the type of fuel on board a VFR aircraft.
- D. an aircraft in an emergency condition.
- 66. The correct phraseology to determine the altitude of an aircraft is "_____ altitude."
 - A. Report
 - B. Say
 - C. Verify
 - D. What is your
- 67. The standard longitudinal separation minima required between two IFR aircraft is _____ DME or ____ minutes.
 - A. 10, 20
 - B. 20, 10
 - C. 5, 10
 - D. 15, 5

- 68. If the runway is not reported in sight by a pilot making a radar approach prior to a prescribed point, tell the pilot to
 - A. execute a missed approach.
 - B. continue approach to mid-runway area.
 - C. contact the weather station.
 - D. contact the tower immediately.
- 69. How can a military airport be identified at night?
 - A. Alternate white and green beacon light flashes.
 - B. Dual peaked (two quick) white flashes between green flashes.
 - C. White flashing beacon lights with steady green at the same site.
 - D. Alternate white and red beacon light flashes.
- 70. Airport taxiway edge lights are identified at night by
 - A. white directional lights.
 - B. blue omnidirectional lights.
 - C. white and red lights.
 - D. a green, yellow, and white rotating beacon.
- 71. An airport's rotating beacon operated during the daylight hours shows
 - A. there are obstructions on the airport.
 - B. the airport is temporarily closed.
 - C. the Airport Traffic Area is not in operation.
 - D. that weather at the airport is below basic VFR weather.
- 72. Prior to entering Class D airspace, a pilot
 - A. must contact the tower for clearance to enter.
 - B. should monitor ATIS for weather and traffic advisories.
 - C. should contact approach control for vectors to the traffic pattern.
 - D. should contact the AFSS for airport and traffic advisories.
- 73. Basic radar service in the terminal area is described as
 - A. traffic advisories and limited vectoring to VFR aircraft.
 - B. mandatory radar service provided by the ARTS program.
 - C. windshear warning at participating airports.
 - D. sequencing an d separation service to IFR aircraft only.

- 74. An ATC radar facility issues the following advisory to a pilot flying on a heading of 090: "TRAFFIC 3 O'CLOCK, 2 MILES, SOUTHBOUND..." Where should the pilot look for this traffic?
 - A. East
 - B. South
 - C. West
 - D. North
- 75. An ATC radar facility issues the following advisory to a pilot flying on a heading of 360: "TRAFFIC 10 O'CLOCK, 2 MILES, SOUTHBOUND..." Where should the pilot look for this traffic?
 - A. Northwest
 - B. Northeast
 - C. Southwest
 - D. Southeast
- 76. An ATC radar facility issues the following advisory to a pilot during a local flight: "TRAFFIC 2 O'CLOCK, 5 MILES, NORTHBOUND..." Where should the pilot look for this traffic?
 - A. Directly ahead.
 - B. Between directly ahead and 90 to the left.
 - C. Between directly behind and 90 to the right.
 - D. Between directly ahead and 90 to the right.
- 77. An ATC radar facility issues the following advisory to a pilot flying north in a calm wind: "TRAFFIC 9 O'CLOCK, 2 MILES, SOUTHBOUND..." Where should the pilot look for this traffic?
 - A. East
 - B. South
 - C. West
 - D. North

78. After landing at a tower controlled airport, where should the pilot contact ground control?

- A. Prior to turning off the runway.
- B. After reaching a taxiway that leads directly to the parking area.
- C. After leaving the runway and crossing the runway holding lines.
- D. When advised by the tower to change frequencies.

- 79. NonRadar separation includes
 - A. vertical.
 - B. lateral.
 - C. longitudinal.
 - D. all of the above.
- 80. The ATC facility that provides air traffic control services to aircraft on IFR flight plans during the enroute phase of flight is
 - A. ATCT.
 - B. ARTCC.
 - C. TRACON.
 - D. AFSS.
- 81. If instructed by ground control "Taxi to Runway 9," a pilot may proceed
 - A. via taxiways and across runways to, but not onto, Runway 9.
 - B. to the next intersecting runway where clearance is required.
 - C. via taxiways and across runways to Runway 9, and make an immediate takeoff.
 - D. via any route at the pilot's discretion onto Runway 9 and hold until cleared for takeoff.
- 82. The definition of nighttime is
 - A. sunset to sunrise.
 - B. 30 minutes after sunset to 30 minutes before sunrise.
 - C. 1 hour after sunset to 1 hour before sunrise.
 - D. from the end of evening twilight to the beginning of morning twilight.
- 83. Unless otherwise authorized or required by Air Traffic Control, what is the maximum indicated airspeed (knots) at which a pilot may operate an aircraft below 10,000 ft. MSL?
 - A. 156
 - B. 180
 - C. 200
 - D. 250

- 84. When may Air Traffic Control request a detailed report of an emergency even though a rule has not been violated?
 - A. After priority has been given.
 - B. Anytime an emergency is declared.
 - C. When the emergency occurs in controlled airspace.
 - D. None of the above.
- 85. An Air Traffic Control clearance provides
 - A. authorization for flight in uncontrolled airspace.
 - B. priority over all other traffic.
 - C. separation from all traffic.
 - D. authority to go under specified conditions in controlled airspace.
- 86. A steady green ATC light signal directed to an aircraft in flight is a signal that the pilot
 - A. is cleared to land.
 - B. should give way to other aircraft and continue circling.
 - C. should return for landing.
 - D. should exercise extreme caution.
- 87. A flashing white light signal from the control tower to an aircraft taxiing is an indication
 - A. to taxi at a faster speed.
 - B. to taxi only on taxiways and not cross runways.
 - C. to return to the starting point on the airport.
 - D. that instrument conditions exist.
- 88. If the control tower uses a light signal to direct a pilot in flight to give way to other aircraft and continue circling, the light will be
 - A. flashing red.
 - B. steady red.
 - C. alternating red and green.
 - D. flashing green
- 89. Which light signal from a control tower clears a pilot to taxi?
 - A. Flashing green
 - B. Flashing white
 - C. Steady green
 - D. Steady red
- 92 Air Traffic Control Career Prep

- 90. Unless otherwise authorized, two-way radio communications with ATC are required for landing and takeoffs
 - A. within control zones regardless of the weather conditions.
 - B. at all tower controlled airports regardless of the weather.
 - C. at all tower controlled airports only when weather conditions are less than VFR.
 - D. at tower controlled airports within control zones only when weather conditions are less than VFR.
- 91. Ceiling, as used in weather reports, is the height above the Earth's surface of the
 - A. lowest reported obscuration and the highest layer of clouds reported as overcast.
 - B. lowest layer of clouds reported as broken or overcast and not classified as thin.
 - C. lowest layer of clouds reported as scattered, broken, or thin.
 - D. highest layer of clouds reported as broken or thin.
- 92. What leg(s) of a standard traffic pattern is (are) flown perpendicular to the downwind leg?
 - A. Base, crosswind
 - B. Base, final
 - C. Crosswind, final
 - D. Final only
- 93. A VOR federal airway is considered
 - A. controlled airspace.
 - B. a control zone.
 - C. a positive control area
 - D. a transition area.
- 94. What is the correct way to state radio frequency of 122.95?
 - A. One two two niner five
 - B. One two two point niner five
 - C. One hundred two two point niner five
 - D. Twenty-two niner five
- 95. What is the correct way to identify Piper N431AQ on initial radio contact?
 - A. Piper Alpha Quebec
 - B. Piper four three one A Q
 - C. Piper four three one Alpha Quebec
 - D. Piper four thirty one A Q

96. Which of the following terms means that a transmission has been received and understood?

- A. Affirmative
- B. Over
- C. Roger
- D. Verify

97. The primary training facility for new FAA ATC candidates is in

- A. Atlantic City, NJ.
- B. Washington, DC.
- C. Oklahoma City, OK.
- D. Minneapolis, MN.
- 98. The National Airspace System includes
 - A. ATC.
 - B. airmen and aircraft.
 - C. airports.
 - D. all of the above.
- 99. The FAA has operated under the DOT since 1967 and has a dual role in aviation—the promotion and regulation of air transportation.
 - A. True
 - B. False

100. The first enroute ARTCC was established by the airlines about 1940.

- A. True
- B. False

Appendices

Appendix 1: Answers to Practice Exams	
Angles, Math, Dials, and Chapter 4 ATC Knowledge Questions	97
Appendix 2: Instruction/Evaluation Report	
FAA Form 3120-25	
Appendix 3: FAA FG-2152-1 Documents	111
Appendix 4: Study Maps and Symbology	117
Appendix 5: FAA Flight Progress Strips	
Appendix 6: Internet Resources	
Pilot-Controller Glossary	
•	

Appendix 1: Answers to Practice Exams

All answers are listed so you can check your work on each sample test.

Angles	Math	Dials
1. A	1. D	1. A
2. C	2. B	2. D
3. B	3. B	3. C
4. D	4. C	4. B
5. D	5. D	5. C
6. C	6. A	6. A
7. B	7. C	7. C
8. D	8. B	8. B
9. A	9. C	9. D
10. A	10. A	10. B
11. D	11. B	11. B
12. C	12. D	12. D
13. B	13. B	13. D
14. A	14. C	14. A
15. D	15. C	15. B
16. C	16. A	16. C
17. A	17. D	17. D
18. B	18. B	18. D
19. D	19. A	19. B
20. B	20. D	20. A
21. C	21. C	21. C
22. A	22. B	22. B
23. B	23. D	23. A
24. B	24. A	24. B
25. C	25. C	
26. C	26. B	
27. A	27. D	
28. C	28. A	
29. C	29. C	
30. B	30. B	

Answers and Explanations — Chapter 4 ATC Knowledge Test

Below are the answers (correct letter choice) for the test given in Chapter 4 on air traffic control knowledge, along with a reference and explanation for the correct answer. The references give the source from which the answers and explanations were derived, so you can go back to those sources for further reading. The principle source is the FAA Order (FAAO) 7110.65 *Air Traffic Control Handbook*, along with the *Aeronautical Information Manual* (AIM) and other FAA handbooks.

1. A.1

The Aeronautical Information Manual (AIM), in paragraph 1-1-3 states that the accuracy of course alignment of the VOR is excellent, being generally plus or minus 1 degree.

2. D. control tower

At a towered airport, the local controller has Class D airspace and will set the spacing and landing sequence instructions.

3. D. calm wind

In FAA Order 7110.65 Section 3-5-1 it says the calm wind runway is used when the wind is less than 5 knots.

4. A. ground controller

See FAAO 7110.65 Section 3-1-4: The ground controller is responsible for the safe and efficient use of airport movement areas.

5. A. True

Towers use a mix of instructions to provide positive control (landing and takeoff clearances) of aircraft and they issue safety alerts when they know where other aircraft are. VFR aircraft are responsible to see and avoid each other.

6. A. 1,000 feet

See FAAO 7110.65 Section 4-5-1: "Vertical Separation Minima."

7. C. vertical

Vertical separation is applied first, as this is sometimes the easiest, first-used separating method until a better one is found and applied.

8. A. True

See AIM paragraph 4-1-8: Note that pilot use of "have numbers" does not indicate receipt of the ATIS broadcast.

9. B. inbound—front course.

AIM 1-1-9: glide slope radiates its signal in the direction of the localizer front course.

10. D. all of the above.

Chicago tower to depart, center once en route, and Las Vegas approach once you're in the Las Vegas area (see FAA-H-8083-15, Instrument Flying Handbook for reference).

11. A. True

In FAAO 7110.65 Section 1-1-8, the letters of agreement spell out the procedures that are applied jointly or require the cooperation of more than one facility.

12. D. none of the above are correct

Instead, read FAAO 7110.65 Section 2-1-2: "Duty Priority. Give first priority to separating aircraft and issuing safety alerts as required in this order. Good judgment shall be used in prioritizing all other provisions of this order based on the requirements of the situation at hand."

13. A. True

See FAAO 7110.65 Section 3-1-2 and 3-1-3: "Preventive Control. Provide preventive control service only to aircraft operating in accordance with a letter of agreement. When providing this service, issue advice or instructions only if a situation develops which requires corrective action. ...The local controller has primary responsibility for operations conducted on the active runway and must control the use of those runways."

14. C. facility specific data.

See FAAO 7110.65 Section 2-3-3: "Terminal Data Entries. Facility managers can authorize omissions and/or optional use of spaces 2A, 8A, 8B, 9A, 9B, 9C, and 10–18, if no misunderstanding will result. These omissions and/or optional uses shall be specified in a facility directive."

15. B. lateral

See FAAO 7110.65 Section 6-5, Lateral Separation: (6-5-2-b.) "...to determine the distance required for various divergence angles to clear the airspace to be protected. For divergence that falls between two values, use the lesser divergence value to obtain the distance."

16. A. X

See FAAO 7110.65 Table 2-3-7, Aircraft Equipment Suffixes.

17. A. True

See FAAO 7110.65 Section 2-3-1: "Flight Progress Strips. General—Unless otherwise authorized in a facility directive, use flight progress strips to post current data on air traffic and clearances required for control and other air traffic control services."

18. B. False

FAAO 7110.65 Section 2-3-1 (a)(1) reads as follows: 1. Do not erase or overwrite any item. Use an "X" to delete a climb/descend and maintain arrow, an at or above/below symbol, a cruise symbol, and unwanted altitude information. Write the new altitude information immediately adjacent to it and within the same space. (See also 2-3-1 (a)(2).)

19. D. MEA

FAAO 7110.65 Section 4-5-6 says "Except as provided in subparagraphs (a) and (b) below, assign altitudes at or above the MEA for the route segment being flown."

20. C. communications; before the aircraft crosses the receiving controller's airspace. See FAAO 7110.65 Section 8-2-2: "Transfer of Control and Communications. The control of an aircraft shall be transferred from one control unit to another at the time the aircraft is estimated to cross the control boundary or at such other point or time agreed upon by the two units. Where nonradar separation minima are being applied, the transfer of air-ground communications with an aircraft shall be made 5 minutes before the time at which the aircraft is estimated to reach the boundary unless otherwise agreed to by the control and/or communication units concerned."

21. B. False

In FAAO 7110.65 Section 4-5-1, "Altitude Assignment and Verification," under "Vertical Separation Minima," there is no mention of speed in this section with regard to separation purposes.

22. B. False

See FAAO 7110.65 Section 6-5-1, Lateral Separation, Separation Methods: the application of lateral separation is not based on aircraft speed.

23. A. True

FAAO 7110.65 Section 6-4, Longitudinal Separation: The lead aircraft and trailing aircraft must be 10 minutes or 20 NM apart with DME.

24. A. True

Controllers must provide vertical and, in the case of adjacent airspace, lateral separation when placing aircraft into a holding pattern.

25. A. 3

See FAAO 7110.65 Section 5-5-1, Radar Separation Application.

26. B. in conflict.

IFR aircraft must be at least 10 minutes apart in a nonradar situation.

27. B. False

See FAAO 7110.65 Section 8-2-2(a). Only one facility can control aircraft until transfer of control has been issued.

- 28. A. Letters of Agreement; Ops letters See FAAO 7110.65 Section 5-4-5.
- 29. B. nonradar; 5 See FAAO 7110.65 Section 8-2-2.

30. B. False

"The safe, orderly, and expeditious flow of air traffic" is the commonly accepted definition of ATC; note that the order of words is important.

31. B. False

These are only used to coordinate between facilities (FAAO 7110.65 Section 1-1-9).

32. D. when

See FAAO 7110.65 Section 8-2-2(b). This transfer occurs when the aircraft reaches or crosses this point, because only one air traffic control unit shall control an aircraft at any given time.

33. A. True

ATC is based on situations arising out of a controller actions when he/she reacts to pilots flying through assigned airspace (in the controller's area of responsibility). ATC often gets the blame for delays, however it is the weather that causes most delays in the aviation system.

34. A. True

According to the U.S. Department of Labor, CPCs are to be certified for all of the ATC positions within a defined area of a given facility.

35. A. clearance limit, and route of flight. See FAAO 7110.65 Section 4-3-2, Departure Clearances.

36. D. in an emergency situation.

See FAAO 7110.65 Section 4-4-1, "Clearance: Pilots are required to obey clearances unless they are at risk of an incident or accident."

37. C. prevent collision between known aircraft.

See FAAO 7110.65 Glossary definition for air traffic clearance.

38. E. A and C are correct

Aircraft flying VFR, if transponder equipped, should set their transponder to 1200. Aircraft flying in uncontrolled airspace can contact ATC, if desired, by radio.

39. B. False

See FAAO 7110.65 Section 2-3: "Flight Progress Strips. Flight progress strips are official government documents kept on file for future reference."

40. B. departure speed

See FAAO 7110.65 Section 4-4-1, "Clearance." Departure speed is not one of the required listed parts of a clearance.

- 41. C. non-control information in selected high activity terminal areas. See FAAO 7110.65 or AIM Glossary definition of ATIS.
- 42. E. A and B are correct

A conflict is defined as two IFR aircraft occupying the same airspace while violating ATC safe airspace rules and regulations.

43. B. The controller must provide some type of separation. A conflict is defined as two IFR aircraft occupying the same airspace while violating ATC safe

airspace rules and regulations. If there is a conflict, a controller is responsible to separate the aircraft.

- 44. D. No separation is required as there is no conflict. No separation is required because there has not and will not be a violation of ATC rules and regulations.
- 45. B. The controller must provide some type of separation.FAAO 7110.65 Section 6-4-2 explains that some type of separation is required since both airplanes are estimated to be over the same fix within 10 minutes of each other.

46. D. No separation is required as there is no conflict. FAAO 7110.65 Section 6 (nonradar) states that 1,000 feet of vertical separation is required.

47. B. The controller must provide some type of separation.

See FAAO 7110.65 Section 6-3, "Initial Separation of Departing and Arriving Aircraft": clear departing aircraft to fly specified headings which diverge by at least 45 degrees.

48. C. 3

This is the signal put out electronically in international Morse Code.

49. C. TACAN.

See FAAO 7110.65 or AIM Glossary for tactical air navigation (TACAN) definition.

50. B. Runway One Zero

FAAO 7110.65 Section 2-4-17 explains number usage for ATC and pilots—the correct way to say the runway would be One Zero.

51. C. Executive One

FAAO 7110.65 Section 2-4-20, Example 7(b) states that when the president is aboard a civil aircraft, it is called Executive One.

- 52. D. if pilot requests and ground visibility is at least 1 SM. FAAO 7110.65 Section 7-4-6 states that the pilot must request it, and you need one statue mile of ground visibility.
- 53. C. 121.5 and 243.0 See FAAO 7110.65 10-2-2: emergency frequencies are 121.5 and 243.0.
- 54. D. All of the above

See the FAA's Aeronautical Chart User's Guide for legends and examples of all the items found on a sectional chart.

55. C. Automatic Terminal Information Service See FAAO 7110.65 Section 1-2-6, Abbreviations.

56. D. Position information

In FAAO 7110.65 Section 5-3-6, it states, "Inform an aircraft of its position whenever radar identification is established by means of identifying turns or by any of the beacon identification method."

57. The number 9 is spokenB. niner.See FAAO 7110.65 Section 2-4-17, number clarification.

58. D. after radar contact by ATC.

FAAO 7110.65 Section 5-1-12: After an aircraft receives the statement "radar contact" from ATC, it discontinues reporting over compulsory reporting points. It resumes normal position reporting when ATC informs it "radar contact lost" or "radar service terminated."

- B. separation of IFR traffic. In FAAO 7110.65 Section 2-1-2, it states the first duty is to separate aircraft.
- 60. A. 7700 See FAAO 7110.65 Glossary, "discreet codes."
- C. do not overlap.
 FAAO 7110.65 Section 4-6-1 says holding pattern airspace may touch, but cannot overlap.
- 62. D. all of the above are correct.

FAAO 7110.65 Section 3-9-1, and Section 4-3-1: The SID is only valid if you are following all of the directions on the chart. If anything changes, altitude, heading etc., then the SID is no longer in effect. SIDs are an effective way to send aircraft out on their various routes in a planned and organized fashion.

- 63. A. Draw a single line through the error (except altitude data; "X" that out). See FAAO 7110.65 Section 2-3-1.
- 64. B. 6,000

FAAO 7110.65 Section 3-10-3 states, when a category III is involved, there is an automatic 6,000 feet runway of separation needed.

- 65. D. an aircraft in an emergency condition. In FAAO 7110.65 Fig. 2-3-7, the red E means emergency.
- 66. B. Say

FAAO 7110.65 Section 4-5-7: to get altitude information, you must state "Say altitude" to the aircraft.

67. A. 10, 20

In FAAO 7110.65 Section 6-4-2, there must be 10 miles of separation when two aircraft are on the same path.

68. A. execute a missed approach.

FAAO 7110.65 Section 5-10-14, Final Approach Abnormalities: "Instruct the aircraft if runway environment not in sight, execute a missed approach if previously given; or climb to or maintain a specified altitude and fly a specified course whenever the completion of a safe approach is questionable because one or more of the following conditions exists. The conditions in subparas a, b, and c do not apply after the aircraft passes decision height on a PAR approach."

- 69. B. Dual peaked (two quick) white flashes between green flashes. See FAAO 7110.65 Glossary, airport rotating beacon.
- B. blue omni-directional lights. See FAA-H-8083-15 Instrument Flying Handbook.
- 71. D. that weather at the airport is below basic VFR weather. Operation of an airport beacon during daylight hours at a controlled airport may indicate that the visibility at the surface may be less that 3 statute miles and/or a ceiling of less than 1,000 feet.
- 72. A. must contact the tower for clearance to enter. FAAO 7110.65 Section 3-1-13: Pilots are required to establish two-way radio communications before entering the Class D airspace. If the controller responds to a radio call with, "(a/c call sign) standby," radio communications have been established and the pilot can enter the Class D airspace. If workload or traffic conditions prevent immediate provision of Class D services, inform the pilot to remain outside the Class D airspace until conditions permit the services to be provided.
- 73. A. traffic advisories and limited vectoring to VFR aircraft. Read FAAO 7110.65 Section 7-6-1, "Application."
- 74. B. South

Pilots are given traffic information relative to their own position, and are provided distance in nautical miles, direction of flight, altitude, and type of aircraft. When calling out traffic, controllers use the 12-hour clock. Visualize a clock face and the numbers 12 (top-north), 3 (right-east), 6 (bottom-south), and 9 (left-west). Example: traffic 3-o'clock means the traffic is off the right wing.

75. A. Northwest

Pilots are given traffic information relative to their own position, and are provided distance in nautical miles, direction of flight, altitude, and type of aircraft. When calling out traffic, controllers use the 12-hour clock. Visualize a clock face and the numbers 12 (top-north), 3 (right-east), 6 (bottom-south), and 9 (left-west). Example: traffic 3-o'clock means the traffic is off the right wing.

76. D. Between directly ahead and 90 to the right

Pilots are given traffic information relative to their own position, and are provided distance in nautical miles, direction of flight, altitude, and type of aircraft. When calling out traffic, controllers use the 12-hour clock. Visualize a clock face and the numbers 12 (top-north), 3 (right-east), 6 (bottom-south), and 9 (left-west). Example: traffic 3-o'clock means the traffic is off the right wing.

77. C. West

Pilots are given traffic information relative to their own position, and are provided distance in nautical miles, direction of flight, altitude, and type of aircraft. When calling out traffic, controllers use the 12-hour clock. Visualize a clock face and the numbers 12 (top-north), 3 (right-east), 6 (bottom-south), and 9 (left-west). Example: traffic 3-o'clock means the traffic is off the right wing.

78. C. After leaving the runway and crossing the runway holding lines.

Hold lines are used to keep aircraft clear of runways and at controlled airports are used as that separates the responsibilities of ground control and tower. (See FAA-H-8083-15, Instrument Flying Handbook.)

79. D. all of the above.

In FAAO 7110.65 Section 6-2, the diagrams indicate all 3 methods are used in the separation of aircraft.

80. B. ARTCC

AIM paragraph 4-1-1: "Centers are established primarily to provide air traffic service to aircraft operating on IFR flight plans within controlled airspace, and principally during the en route phase of flight."

81. D. via any route at the pilot's discretion onto Runway 9 and hold until cleared for takeoff. AIM paragraph 4-3-18 (a)(5): "When ATC clears an aircraft to 'taxi to' an assigned takeoff runway, the absence of holding instructions authorizes the aircraft to 'cross' all runways which the taxi route intersects except the assigned takeoff runway. It does not include authorization to 'taxi onto' or 'cross' the assigned takeoff runway at any point." 82. D. from the end of evening twilight to the beginning of morning twilight.14 CFR Section 1.1 (definitions): Night means the time between the end of evening civil twilight and the beginning of morning civil twilight, as published in the American Air Almanac, converted to local time.

83. D. 250

14 CFR Section 91.117(a): Unless otherwise authorized by the Administrator, no person may operate an aircraft below 10,000 feet MSL at an indicated airspeed of more than 250 knots (288 m.p.h.).

84. B. Anytime an emergency is declared.

This is the voluntary NASA safety reporting system.

85. D.

AIM paragraph 4-4-1(a): A clearance issued by ATC is predicated on known traffic and known physical airport conditions. An ATC clearance means an authorization by ATC, for the purpose of preventing collision between known aircraft, for an aircraft to proceed under specified conditions within controlled airspace.

86. A. is cleared to land.

FAAO 7110.65 Section 3-2-1: The table indicates aircraft in flight are cleared to land when a steady green light is indicated.

87. C. to return to the starting point on the airport.

FAAO 7110.65 Section 3-2-1: The table indicates aircraft on the ground are cleared to land when a flashing white light is indicated.

88. B. steady red.

FAAO 7110.65 Section 3-2-1: The table indicates aircraft in flight are cleared to land when a steady red light is indicated.

89. A. Flashing green

FAAO 7110.65 Section 3-2-1: The table indicates aircraft on the ground are cleared to land when a flashing green light is indicated.

90. B. at all tower controlled airports regardless of the weather.

FAAO 7110.65 Section 3-1-13: Pilots are required to establish two-way radio communications before entering the Class D airspace.

- 91. B. lowest layer of clouds reported as broken or overcast and not classified as thin. A ceilometer is a device that uses a laser or other light source to determine the height of a cloud base. Meteorologists also make visual and balloon observations to determine ceiling height. Ceilings are either broken (5/8 to 7/8 sky cover) or overcast (sky is completely covered) and can be estimated, measured, or indefinite.
- 92. A. Base, crosswind See AIM Figure 4-3-2: "Traffic Pattern Operations."
- 93. A. controlled airspace See AIM Paragraph 3-2-6, Class E Airspace.
- 94. B. One two two point niner five FAAO 7110.65 Section 2-4-17, Numbers Usage... "j. Frequencies. 1. The separate digits of the frequency, inserting the word "point" where the decimal point occurs."
- 95. C. Piper four three one Alpha Quebec
- 96. C. Roger See FAAO 7110.65 Glossary.
- 97. C. Oklahoma City, OK. See FAA Air Traffic Control internet home page.
- 98. D. all of the above.

It is a common misconception in the aviation industry that the NAS consists of only air traffic control. All parts (ATC, airmen and aircraft, and airports) must be considered in order to reflect a true systems approach to aviation.

99. A. True

Although their role in the promotion of aviation has diminished over the past decade and the FAA seems more involved in regulation today, this is their history.

100. A. True

FAA and Air Traffic Control Association (ATCA) history says that the airlines were concerned about safety during the early years of commercial flight and the eastern routes were becoming congested.

Appendix 2: Instruction/Evaluation Report, FAA Form 3120-25

This is the form the FAA uses during On-the-Job (OTJ) training/instruction to allow the trainer to document progress and deficiencies of the developmental or controller in training.

	ATCT/ARTCC OJT INSTRUCTION/EVALUATION REPORT									
1. N	ame		2. Date	3. S	cena	rio/Po	sition	(s)		
	/eather VFR MVFR IFR Other	6. Complexity Not Difficult Occasionally Mostly Difficul Very Difficult		lt			 7. Hours 8. Total Hours This Position 			
9. P	urpose 🔲 OJT	□ OJF □ Familiarization □ Scenario	I Instructional [Scenario	⊒ Eva Sce	aluatic enario		10.	Routin	g	
	Skill Check	Certification Recertification	Skill Enhancemen	t [] Ot	her				
11.	Job Task	Job Subtask			Observed	Comment	Satisfactory	Needs Improvement	Unsatisfactory	Simulation Training
	A. Separation	1. Separation is ensured.								
		2. Safety alerts are provided.								
	B. Coordination	3. Performs handoffs/pointouts.								
		4. Required coordinations are performed.								
	C. Control Judgment	5. Good control judgment is applied.								
		6. Priority of duties is understood.								
		7. Positive control is provided.								
		8. Effective traffic flow is maintained.								
	D. Methods and	9. Aircraft identity is maintained.								
	Procedures	10. Strip posting is complete/correct.								
		11. Clearance delivery is complete/correct and timely.								
		12. LOAs/directives are adhered to.								
lce		13. Additional services are provided.								
Performance		14. Rapidly recovers from equipment f	ailures and emergen	icies.						
for		15. Scans entire control environment.								
Pe		16. Effective working speed is maintain	ned.							
	E. Equipment	17. Equipment status information is ma	aintained.							
		18. Equipment capabilities are utilized	/understood.							
	F. Communication	19. Functions effectively as a radar/tov	wer team member.							
		20. Communication is clear and concis	20. Communication is clear and concise.							
		21. Uses prescribed phraseology.								
		22. Makes only necessary transmissio	ns.							
		23. Uses appropriate communications	method.							
		24. Relief briefings are complete and a	accurate.							
	G. Other									

Figure B-2. FAA Form 3120-25

FAA Form 3120-25 (5-98) Supersedes Previous Edition

NSN: 0052-00-900-2002

12. Comments		12A. References
Girratura		
Signature:	Date:	
13. Recommendation Certification Skill Check	 Certification Skill Enhancement Training 	□ Suspension of OJT
14. Employee's Comments:		
This report has been discussed with me (Signature)	Date:	
15. Certification/Recertification I certify that this employee meets qualification requ	irements and is capable of working u	nder general supervision.
Signature of Certifier:		

Figure B-2. FAA FORM 3120-25 (Continued)

FAA Form 3120-25 (5-98) Supersedes Previous Edition

Appendix 3: FAA FG-2152-1 Documents

These three documents show the FAA ATC new-hire qualifications for initial employment and pay they will receive while attending the Oklahoma City Academy. These documents replaced the long-standing practice of paying new ATC hires their initial facility level salary and per diem rates while undergoing initial screening and training. Appendix 6 lists the URLs for these documents.

1. Position Description Academy ATC Specialist Trainee:

POLICY BULLETIN #33: QUALIFICATION STANDARD FOR AIR TRAFFIC CONTROL SPECIALIST TRAINEE – FAA ACADEMY (FG-2152-1) Standard Position Description (SPD) Air Traffic Control Specialist TRAINEE Federal Aviation Administration (FAA) Academy FG-2152-1

I. Introduction

This position serves as a trainee in the air traffic control occupation. Upon initial hire the employee has met either basic or specialized air traffic control qualifications, and serves in a temporary appointment while in training status at the FAA Academy.

These are not permanent positions. The trainees who successfully complete training and pass all required evaluations established by the Air Traffic Organization may be given permanent appointments in terminal or en route air traffic facilities at the appropriate pay level at their assigned facilities.

II. Major Duties and Responsibilities

- Academy students receive basic air traffic control training at the FAA Academy, which includes:
 - a. A complete occupational indoctrination including highlights of Federal employment, familiarization with organizational structure and functions, aircraft, the air traffic control system, and the aviation industry.
 - b. Classroom instruction and workshop exercises relating to the air traffic control system.
 - c. Skills training related to the work of air traffic control specialists in the target option, i.e., at air traffic control terminal facilities and air route traffic control centers.

III. Supervision Received

While at the FAA Academy, the trainees are under the direct supervision of instructors and FAA Mike Monroney Aeronautical Center staff who observe the work on a continuing basis to insure the proper performance of tasks and to provide training in basic controller skills.

2. Qualification Standard Academy ATC Specialist Trainee:

QUALIFICATION STANDARD AIR TRAFFIC CONTROL SPECIALIST TRAINEE FEDERAL AVIATION ADMINISTRATION (FAA) ACADEMY (FG-2152-1)

This is a single agency qualification standard for terminal and en route air traffic control specialists participating in initial air traffic control training at the FAA Academy.

The provisions of EMP. 1.13 Citizenship Requirements, EMP 1.20 Maximum Entry and Retention Age for Air Traffic Control Specialists, and EMP. 1.24 Suitability apply to these positions. Security clearances may be required in accordance with applicable rules, policies, and regulations.

The following qualification requirements apply to these positions:

EXPERIENCE AND EDUCATION REQUIREMENTS

Applicants may meet minimum qualification requirements on the basis of experience, education, or one of the alternate provisions as described below.

EXPERIENCE

General Experience Three years of progressively responsible experience that demonstrated the potential for learning and performing air traffic control work.

OR

Specialized Experience: Experience in a military or civilian air traffic facility that demonstrated possession of the knowledge, skills, and abilities required to perform the level of work of the specialization for which application is made. This experience must have provided a comprehensive knowledge of appropriate air traffic control laws, rules, and regulations.

• Examples of specialized experience include:

For Terminal Positions: Issuing control instructions and advice to pilots in the vicinity of airports to assure proper separation of aircraft and to expedite their safe and efficient movement. This specialization also requires:

- Ability to act decisively under stressful situations and to maintain alertness over sustained periods of pressure;
- kill to coordinate plans and actions with pilots and other controllers; and
- Judgment to select and take the safest and most effective course of action from among several available choices.

For Center Positions: Controlling aircraft operating enroute along the airways to assure proper separation and safe and expeditious movement of such aircraft. This specialization also requires:

- Skill to control aircraft operating at very high speeds over great distances;
- Skill to arrange air traffic in patterns that assure maximum safety and minimum delay at points where such aircraft are "handed off" or transferred to other facilities or other sectors within the center; and
- Judgment to estimate when and where traffic congestion will build to a point that necessitates changing patterns, and to plan accordingly.

For all specializations, qualifying specialized experience must have provided the ability to:

- Arrive quickly at well-reasoned solutions to complex problems;
- Adjust quickly to different assignments, changing conditions, and workload fluctuations;
- Remain calm and controlled during and after long periods of tension and fatigue; and
- Speak rapidly, clearly, and distinctly.

Level of Experience: Creditable experience must have equipped applicants with the knowledge, skills, and abilities to perform the full range of duties of the position for which application is being made.

OR

EDUCATION

Superior academic achievement at the baccalaureate level or 1 full year of graduate study.

OR

ALTERNATE REQUIREMENTS

Applicants who pass the written test qualify if they:

- Hold or have held an appropriate facility rating and have actively controlled air traffic in civilian or military air traffic control terminals or centers;
- Hold or have held an FAA certificate as a dispatcher for an air carrier;
- Hold or have held an instrument flight rating;
- Hold or have held an FAA certificate as a navigator or have been fully qualified as a Navigator/Bombardier in the Armed Forces;
- Have 350 hours of flight time as a copilot or higher and hold or have held a private certificate or equivalent Armed Forces rating;
- Have served as a rated Aerospace Defense Command Intercept Director; or
- Have three years of progressively responsible experience that demonstrated the potential for learning and performing air traffic control work and pass the written test with an appropriately higher score.

MAXIMUM ENTRY AGE

Under the provisions of 5 U.S.C. 3307, a maximum entry age has been established for Terminal and Center positions.

TEST REQUIREMENTS

Applicants for appointment and inservice placement to all positions covered by this standard must pass a written test unless the individuals have previously been certified as control tower operators according to FAA standards or received air traffic control specialist certification according to FAA standards.

PERSONAL QUALITIES

In addition to meeting all other requirements, applicants must demonstrate possession of the traits and characteristics important in air traffic control work. Applicants who qualify in the written test and/or meet the experience and training requirements will be required to appear for a pre-employment interview to determine whether they possess the personal characteristics necessary for performance of air traffic control work.

ADDITIONAL SCREENING REQUIREMENTS

Applicants who have passed the written test (and the interview, if required) may be required to pass additional air traffic control aptitude screening for positions in the Department of Transportation, Federal Aviation Administration. Persons who do not pass the aptitude evaluation testing requirements will not be appointed to these positions.

TRAINING REQUIREMENTS

At all trainee and developmental levels, employees must learn the skills needed for operation at

higher levels of responsibility. Failure of employees to meet training requirements for or accept promotion to higher grade air traffic control specialist positions may constitute grounds for reassignment, demotion, or separation from employment.

CERTIFICATE AND RATING REQUIREMENTS

Air traffic control specialists in all specializations must possess or obtain, within uniformly applicable time limits, the facility ratings required for full performance at the facility where the position is located.

Applicants must possess or obtain a valid Air Traffic Control Specialist Certificate and/ or Control Tower Operator Certificate, if appropriate. These certificates require demonstrating knowledge of basic meteorology, basic air navigation, standard air traffic control and communications procedures, the types and uses of air navigation aids, and regulations governing air traffic.

Facility ratings require demonstration of a knowledge of the kind and location of radio aids to air navigation, the terrain, the landmarks, the communications systems and circuits, and the procedures peculiar to the area covered by the facility.

MEDICAL REQUIREMENTS

In general, air traffic control specialist applicants and employees must have the capacity to perform the essential functions of these positions without risk to themselves or others. The provision of sufficient information about physical capacity for employment requires that before appointment applicants undergo appropriate pre-employment physical/medical evaluations. The medical standards for initial entry into terminal and en route air traffic control specialist positions apply to positions covered by this standard and are published in FAA Directive 3933A ATCS Health Program (or successor document).

3. Entry-Level Pay Grade for ATC Academy Trainee: ENTRY-LEVEL PAY AND GRADE FOR AIR TRAFFIC ACADEMY TRAINEES POLICY BULLETIN #33

This policy bulletin applies to: All air traffic control specialist new hires serving on temporary excepted appointments who receive air traffic control specialist training at the FAA Academy. Policy bulletin effective date: March 25, 2005. This policy bulletin remains in effect until cancelled by AHR-1. Use this policy bulletin in conjunction with: EMP-1.11 Temporary External Hiring and Policy Bulletin #31 Eligibility Period for Air Traffic Control Collegiate Training Initiative Graduates.

1. PURPOSE: This policy bulletin establishes that new air traffic control hires who must attend initial (entry-level) air traffic control training at the FAA Academy are to be hired at grade FG-1 on temporary excepted appointments. Individuals in these positions who successfully complete the entry-level training at the FAA Academy and successfully complete all other requirements for continuing employment, including all evaluations required by the Air Traffic Organization (ATO), may be given permanent appointments in air traffic terminal and en route facilities at the appropriate pay levels for Academy graduates at the facilities.

2. POLICY:

(a) Temporary Excepted Appointments: New hires into air traffic control positions who must attend initial (entry-level) training at the FAA Academy will be placed on temporary excepted appointments not to exceed six months while they are attending initial training.

- (b) Position Description: The Air Traffic Control Specialist Trainee FAA Academy standard position description (SPD) shall be used as the position description for these positions. This SPD will be entered into PDLibrary. However, it is to be used effective immediately.
- (c) Grade: These trainees will be assigned grade FG-1 and paid according to the pay for that grade, including any appropriate locality pay that applies to employees with a duty station at the Mike Monroney Aeronautical Center.
- (d) Qualification Standard: The single agency qualification standard for air traffic control specialist trainee FAA Academy shall be used for making qualifications and eligibility determinations, as appropriate.
- (e) Permanent Appointments: Individuals in these positions who successfully complete the initial training at the FAA Academy and all other requirements for continuing employment, including all evaluations required by the ATO, may be given permanent appointments as developmental air traffic control specialists in air traffic terminal and en route facilities and be paid at the appropriate pay levels for Academy graduates at the facilities.

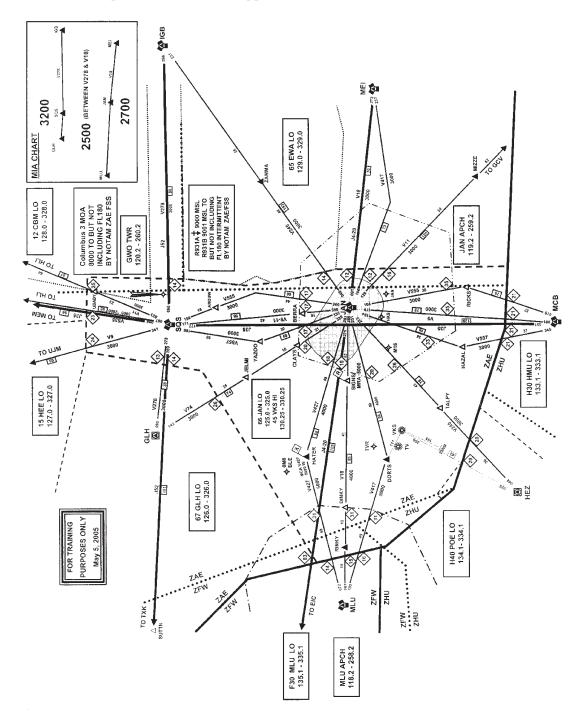
3. EFFECT ON OTHER POLICIES:

- (a) This policy bulletin does not change any training requirements for the subject positions.
- (b) This policy bulletin applies to candidates and selectees from the following sources: former Office of Personnel Management inventory/register, Air Traffic Collegiate Training Initiative (AT-CTI) inventory, and applicants/selectees from the general public if they must attend initial (entry-level) air traffic control training at the FAA Academy. This policy bulletin does not apply to candidates or selectees from the following recruitment sources: former PATCO inventory, former military controllers hired under Veterans Readjustment Appointments, and Employment of Retired Military Air Traffic Controllers (RMC) Program.
- (c) Candidates from the covered inventories who are not currently officially referred for employment consideration to FAA regions or service areas: Individuals who are officially notified of the new policy established by this policy bulletin and who choose to continue to be considered for positions under the new policy shall have their eligibility on the inventory extended as if they first entered into the inventory on the date their acceptance is received by AMH-300. This does not apply to AT-CTI candidates.
- (d) Individuals from the covered sources who are currently referred on certificates of eligibles/ referral lists for the subject positions or who have been selected for the subject positions:
 - (1) If the candidates are officially notified of the new policy established by this policy bulletin and choose to continue to be considered for positions under the new policy, the change in policy shall not remove them from consideration for employment by the region or service area.
 - (2) If the candidates who choose to continue to be considered for positions under the new policy were considered to be in-process under Policy Bulletin #12, In-Process Rule for Air Traffic Control Specialist Positions, the change in policy shall not remove them from being in-process under Policy Bulletin #12.

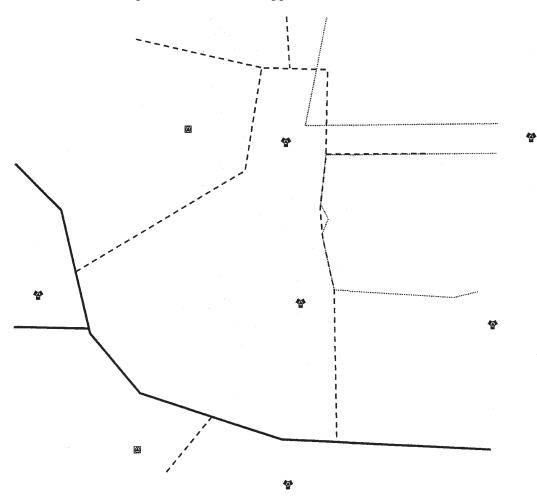
4. POINTS OF CONTACT: Questions about this guidance should be directed to Jay Aul, Manager, ATO Support Team, AHR-4, on (202) 267-9862.

Appendix 4: Study Maps and Symbology

These maps are used for the nonradar and radar training at the Academy. A supplemental document is included to assist the reader in understanding the AeroCenter map symbols. The material from the FAA-H-7110.65 starting on page 143 is a list of sections from the air traffic manual that a new-hire would need to know for initial Academy nonradar and radar training.

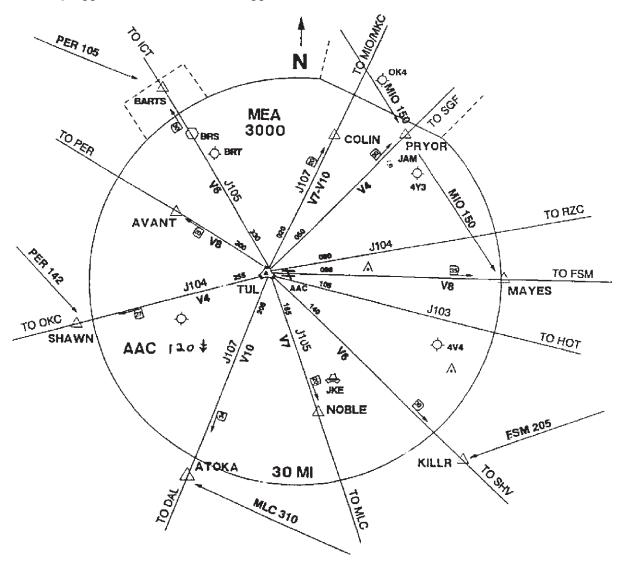


AeroCenter map (ZME 66 sector) [Appdx 4-A]

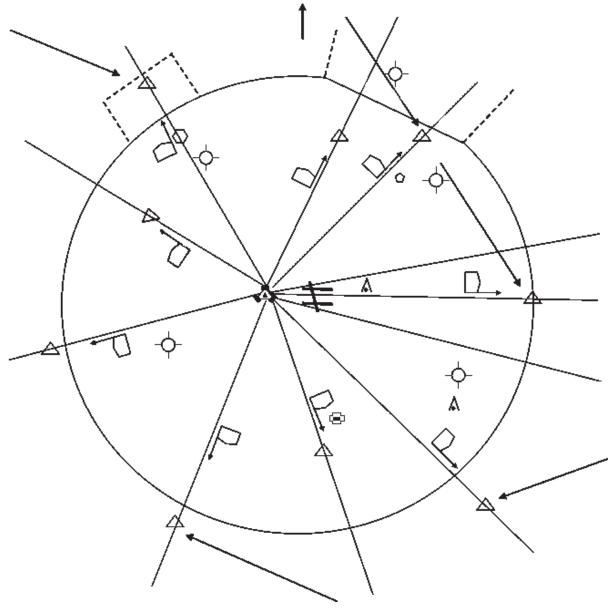


AeroCenter blank map (ZME 66 sector) [Appdx 4-B]

Academy Approach Control (Tulsa) [Appdx 4-C]



Academy Approach Control (Tulsa) blank [Appdx 4-D]



7110.65 Sections NonRadar

Flight Strip Marking: Chapter 2-3-2. Enroute Data Entries 2-3-3 and 2-3-4; 2-3-10 to 2-3-13 NonRadar Procedures Chapter 6.

Appendix D. Standard Operating Practice (SOP) for the Transfer of Position Responsibility

7110.65 Sections Radar

Full Data Blocks: 5-4-11;

Beacon Code Assignment: 5-2-1 thru 5-2-10, 5-2-13, 5-2-14, 5-2-16, 5-2-21, 5-2-22, 10-2-6 **Radar Identification:** 5-1-12, 5-1-13, 5-3-1 thru 5-3-8

Radar Handoff & Point-out: 2-1-17, 2-3-1, 2-3-9, 5-4-2 thru 5-4-11,

Radar Separation & Safety Alerts: 2-1-2, 2-1-6, 2-1-21, 5-1-8, 5-2-9, 5-2-17 thru 5-2-20, 5-5-1 thru 5-5-11, 5-14-1, 5-14-2, 5-14-7, 7-2-1, 9-4-2

Radar Vectoring: 5-6-1 thru 5-6-3

Radar Departures & Arrivals: 4-2-8, 5-8-1, 5-9-1 thru 5-9-4, 7-4-1 thru 7-4-6

Speed Adjustment: 3-1-11, 5-7-1 thru 5-7-4

Emergencies: 5-1-3, 5-1-6, 5-2-15, 5-3-3, 10-1-1 thru 10-1-5, 10-2-1 thru 10-2-17, 10-3-1,

10-3-4 thru 10-3-7, 10-4-3, 10-4-4, 10-5-1, 10-7-1 thru 10-7-5

Additional Services: 2-1-2, 2-1-21, 2-1-22, 2-6-2 thru 2-6-4, 5-1-8 thru 5-1-10

Military Operations: 2-1-4, 2-1-12, 2-1-13, 4-5-7, 5-3-1, 5-1-13, 5-5-5, 5-5-8, 9-3-6 thru 9-3-8, 9-3-12, 9-3-16, 9-4-1 thru 9-4-3, 9-5-1 thru 9-5-5

Position Relief Briefing: Reference Appendix D

Map Symbology Review

Extending from NAVAIDs (such as JAN, SQS, MLU, MCB, MEI, etc.) are the Victor airways and Jet Routes. Victor airways are routes which typically extend from 1,200 AGL up to but NOT including FL180, and the protected airspace is 4 miles either side. Jet routes are from FL180 up to FL450. Each airway is labeled. A Victor airway is named with a V and a number (ex.: V245), pronounced "Victor Two Forty-Five"; a jet route is J52, "J Fifty-Two." Along each airway are boxes with numbers in them indicating the distances between NAVAIDs and the intersections (triangles).

NAVAIDS

- TXK Texarkana VORTAC, AR
- GLH Greenville VOR/DME, MS
- HEE Thompson-Robbins NDB (Helena-West, AR)
- UJM Marvell VOR/DME (Helena-West, AR)
- MEM Memphis VORTAC, TN
- HLI Holly Springs VORTAC, MS
- SQS Sidon VORTAC, MS
- CBM Caledonia VORTAC (Columbus, MS)
- IGB Bigbee VORTAC (Columbus, MS)
- EWA Kewanee VORTAC, MS
- MEI Meridian VORTAC, MS
- JAN Jackson VORTAC, MS
- GCV Greene County VORTAC (Leakesville, MS)
- MCB Mc Comb VORTAC, MS

- VKS Vicksburg NDB, MS
- POE South Fan MARKER (Fort Polk, LA)
- HMU Hammond VOR, LA
- MLU Monroe VORTAC, LA
- BLE Lake Providence NDB, LA
- EIC Belcher VORTAC (Shreveport, LA)
- HEZ Natchez VORTAC
- BLE Byerly NDB
- TV Outer Marker/NDB for TVR

Airports

- JAN Jackson
- GWO Greenwood
- VKS Vicksburg
- 0M8 Byerley Lake Providence, Louisiana
- M16 John Bell Williams Raymond, MS
- TVR Vicksburg Tallulah, MS
- HKS Hawkins Field Airport (Jackson, MS)
- MLU Monroe
- TVR Tallualah

Centers

- ZAE Aero Center
- ZHU Houston
- ZFW Fort Worth

Appendix 5: FAA Flight Progress Strips

These are examples and explanations for the paper flight progress strips that controllers use in their jobs every day. If you are assigned to an ARTCC (the Zs) you should search the internet for User Request and Evaluation Tool (URET) information, as this system is slowly being introduced into all ARTCCs and will replace paper strips. This material is taken directly from the FAA-H-7110.65 document.

Enroute (ARTCC)

2/19/04

FAAH 7110.65 pages www.faa.gov/atpubs/ATC/ATC.pdf

7110.65P

2-3-2. EN ROUTE DATA ENTRIES (ARTCC)

FIG 2-3-2 Flight Progress Strip (7230-19)

3	I	2	11	15	16	20	21	25	27 28	
4 5 6			12 13				22			
7	8 9		14	17	18		23			
L		10	14a	19		20a	24	26	29	30
DAI	L542	1	7HQ 1827	30 18		330		FLLJ14 ENO 000212 COD PHL	2675	
T 46	753/A 8 G555 16 16		1627							
486	0	9		РХТ		RA [†] 1828			*Z	CN

a. Information recorded on the flight progress strips (FAA Forms 7230-19) shall be entered in the correspondingly numbered spaces:

Block	Information Recorded
1.	Verification symbol if required.
2.	Revision number. DSR–Not used.
3.	Aircraft identification.
4.	Number of aircraft if more than one, heavy aircraft indicator "H/" if appropriate, type of aircraft, and aircraft equipment suffix.
5.	Filed true airspeed.
6.	Sector number.
7.	Computer identification number if required.
8.	Estimated ground speed.
9.	Revised ground speed or strip request (SR) originator.
10.	Strip number. DSR– Strip number/Revision number.
11.	Previous fix.
12.	Estimated time over previous fix.
13.	Revised estimated time over previous fix.

TBL 2-3-1

Block	Information Recorded
14.	Actual time over previous fix, or actual departure time entered on first fix posting after departure.
14a.	Plus time expressed in minutes from the previous fix to the posted fix.
15.	Center-estimated time over fix (in hours and minutes), or clearance information for departing aircraft.
16.	Arrows to indicate if aircraft is departing (\uparrow) or arriving (\downarrow) .
17.	Pilot-estimated time over fix.
18.	Actual time over fix, time leaving holding fix, arrival time at nonapproach control airport, or symbol indicating cancellation of IFR flight plan for arriving aircraft, or departure time (actual or assumed).
19.	Fix. For departing aircraft, add proposed departure time.
20.	Altitude information (in hundreds of feet) or as noted below.
NOTE-	Altitude information may be written in thousands of feet provided the procedure is authorized by the facility manager, and is defined in a facility directive, i.e. FL 330 as 33, 5,000 feet as 5, and 2,800 as 2.8.

Flight Progress Strips

Terminal (ATCT and Approach-Departure Control)

7110.65P CHG 1

FAAH 7110.65 pages www.faa.gov/atpubs/ATC/ATC.pdf

Block	Information Recorded	Block	Information Recorded
20a.	OPTIONAL USE, when voice recorders are operational; REQUIRED USE, when the voice recorders are not operating and strips are being use at the facility. This space is used to record reported RΛ events. The letters RΛ followed by a climb or descent arrow (if the climb or descent action	26.	Pertinent remarks, minimum fuel, point out/radar vector/speed adjustment information or sector/position number (when applicable in accordance with para 2–2–1, Recording Infor- mation), or NRP. High Altitude Redesign (HAR) or Point-to-point (PTP) may be used at facilities actively using these programs.
	is reported) and the time (hhmm) the event is	27.	 Pertinent remarks, minimum fuel, po out/radar vector/speed adjustment informat or sector/position number (when applicable accordance with para 2-2-1, Recording Int mation), or NRP. High Altitude Redes (HAR) or Point-to-point (PTP) may be use facilities actively using these programs. Mode 3/A beacon code if applicable. Miscellaneous control data (expected furt clearance time, time cleared for approa etc.). -30. Transfer of control data and coordinat indicators. Latitude/longitude coordinates may be use fine waypoints and may be substituted uadapted NAVAIDs in space 25 of domestic te flight progress strips provided it is necessar commodate a random RNAV or GNSS re uest.
21.	reported. Next posted fix or coordination fix.	e26.Pertinent remarks, minim out/radar vector/speed adjusts or sector/position number (wi accordance with para 2-2-1, mation), or NRP. High Ali (HAR) or Point-to-point (PT facilities actively using theses27.Mode 3/A beacon code if app 28.s27.Mode 3/A beacon code if app 28.accordance time, time cleare etc.).29-30.b.Latitude/longitude coordinates define waypoints and may be s nonadapted NAVAIDs in space 25 route flight progress strips provided accommodate a random RNAV or request.b.C.c.Facility Air Traffic managers m	Miscellaneous control data (expected further clearance time, time cleared for approach,
22.	Pilot's estimated time over next fix.		
23.	Arrows to indicate north (\uparrow) , south (\downarrow) , east (\rightarrow) , or west (\leftarrow) direction of flight if required.	29-30.	
24.	Requested altitude.	b. La	titude/longitude coordinates may be used to
NOTE-	Altitude information may be written in thousands of feet provided the procedure is authorized by the facility manager, and is defined in a facility directive, i.e., FL 330 as 33, 5,000 feet as 5, and 2,800 as 2.8.	nonadap route flij accomn	oted NAVAIDs in space 25 of domestic en ght progress strips provided it is necessary to nodate a random RNAV or GNSS route
25.	Point of origin, route as required for control and data relay, and destination.	c. Fa	cility Air Traffic managers may authorize the

c. Facility Air Traffic managers may authorize the optional use of spaces 13, 14, 14a, 22, 23, 24, and 28 for point out information, radar vector information, speed adjustment information, or transfer of control data.

8/5/04

Flight Progress Strips

2-3-3. TERMINAL DATA ENTRIES (ATCT)

a. Arrivals:

Information recorded on the flight progress strips (FAA Forms 7230–7.1, 7230–7.2, and 7230–8) shall be entered in the correspondingly numbered spaces. Facility managers can authorize omissions and/or optional use of spaces 2A, 8A, 8B, 9A, 9B, 9C, and 10–18, if no misunderstanding will result. These omissions and/or optional uses shall be specified in a facility directive.

			F10 2-	5-5			
1		5	8	9 91	6 10	П	12
2	2A	6	8A		-13	[4	15
4		7	88	9A 90	16	17	18

FIC: 2_3_2

TBL	2-	3-	-2

		DIOCK
Block	Information Recorded	8B.
1.	Aircraft identification.	
2.	Revision number (FDIO locations only).	
2A.	Strip request originator. (At FDIO locations this indicates the sector or position that requested a strip be printed.)	
3.	Number of aircraft if more than one, heavy aircraft indicator "H/" if appropriate, type of aircraft, and aircraft equipment suffix.	
4.	Computer identification number if required.	0
5.	Secondary radar (beacon) code assigned.	<u>9.</u>
6.	(FDIO Locations.) The previous fix will be printed. (Non-FDIO Locations.) Use of the inbound airway. This function is restricted to facilities where flight data is received via interphone when agreed upon by the center and terminal facilities.	<i>NOTE-</i> 9A.
7.	Coordination fix.	
8.	Estimated time of arrival at the coordination fix or destination airport.	
8A.	OPTIONAL USE.	NOTE-

Block	Information Recorded
8B.	OPTIONAL USE , when voice recorders are operational; REQUIRED USE , when the voice recorders are not operating and strips are being used at the facility. This space is used to record reported RA events when the voice recorders
	are not operational and strips are being used at the facility. The letters RA followed by a climb or descent arrow (if the climb or descent action is reported) and the time (hhmm) the event is reported.
9.	Altitude (in hundreds of feet) and remarks.
NOTE-	Altitude information may be written in

- thousands of feet provided the procedure is authorized by the facility manager, and is defined in a facility directive, i. e., FL 230 as 23, 5,000 feet as 5, and 2,800 as 2.8.
- 9A. Minimum fuel, destination airport/point out/radar vector/speed adjustment information. Air Traffic managers may authorize in a facility directive the omission of any of these items, **except minimum fuel**, if no misunderstanding will result.
- **NOTE-** Authorized omissions and optional use of spaces shall be specified in the facility directive concerning strip marking procedures.

9B. **OPTIONAL USE.**

9C. OPTIONAL USE.

10–18. Enter data as specified by a facility directive. Radar facility personnel need not enter data in these spaces except when nonradar procedures are used or when radio recording equipment is inoperative.

Flight Progress Strips

7110.65P

7110.65P

b. Departures:

Information recorded on the flight progress strips (FAA Forms 7230-7.1, 7230-7.2, and 7230-8) shall be entered in the correspondingly numbered spaces. Facility managers can authorize omissions and/or optional use of spaces 2A, 8A, 8B, 9A, 9B, 9C, and 10-18, if no misunderstanding will result. These omissions and/or optional uses shall be specified in a facility directive.

			FIG 2-	3-4				
I	24	5	8	9	9B	10	11	12
2	2A	6	8A			13	14	15
4		7	8B	9A	9C	16	17	18

TBL 2-3-3

	TBL 2-3-3	Block	Information Recorded	
Block	Information Recorded	8B.	OPTIONAL USE, when voice recorders are	
1.	Aircraft identification.		operational;	
2.	Revision number (FDIO locations only).		REQUIRED USE, when the voice recorder are not operating and strips are being used a the facility. This space is used to recor- reported RA events when the voice recorder are not operational and strips are being used a	
2A.	Strip request originator. (At FDIO locations this indicates the sector or position that requested a strip be printed.)			
3.	Number of aircraft if more than one, heavy aircraft indicator "H/" if appropriate, type of aircraft, and aircraft equipment suffix.		the facility. The letters RA followed by a climb or descent arrow (if the climb or descent action is reported) and the time (hhmm) the event is reported.	
4.	Computer identification number if required.	0	1	
5.	Secondary radar (beacon) code assigned.	9.	Computer-generated: Route, destination and remarks. Manually enter altitude/altitud restrictions in the order flown, if appropriat	
6.	Proposed departure time.			
7.	Requested altitude.		and remarks.	
NOTE- Altitude information may be written in thousands of feet provided the procedure is authorized by the facility manager, and is defined in a facility directive, i. e., FL 230 as 23, 5,000 feet as 5, and 2,800 as 2.8.		9.	Hand-prepared: Clearance limit, route, altitude/altitude restrictions in the order flown, if appropriate, and remarks.	
		NOTE-	Altitude information may be written in thousands of feet provided the procedure is	
8.	Departure airport.		authorized by the facility manager, and	
8A.	OPTIONAL USE.		defined in a facility directive, i.e., FL 230 as 23, 5,000 feet as 5, and 2,800 as 2.8.	
		9A.	OPTIONAL USE.	
		9B.	OPTIONAL USE.	
		9C.	OPTIONAL USE.	
		10–18.	Enter data as specified by a facility directive. Items, such as departure time, runway used for	

Items, such as departure time, runway used for takeoff, check marks to indicate information forwarded or relayed, may be entered in these spaces.

2/19/04

c. Overflights:

Information recorded on the flight progress strips (FAA Forms 7230–7.1, 7230–7.2, and 7230–8) shall be entered in the correspondingly numbered spaces. Facility managers can authorize omissions and/or optional use of spaces 2A, 8A, 8B, 9A, 9B, 9C, and 10–18, if no misunderstanding will result. These omissions and/or optional uses shall be specified in a facility directive.

FIG 2-3-5

l		5	8	9	9B	10	11	12
2	2A	6	8A			13	14	15
4		7	8B	9A	9C	16	17	18

Block

TBL 2-3-4

NI 1	
Block	Information Recorded
1.	Aircraft identification.
2.	Revision number (FDIO locations only).
2A.	Strip request originator. (At FDIO locations this indicates the sector or position that requested a strip be printed.)
3.	Number of aircraft if more than one, heavy aircraft indicator " $H/$ " if appropriate, type of aircraft, and aircraft equipment suffix.
4.	Computer identification number if required.
5.	Secondary radar (beacon) code assigned.
5.	Coordination fix.
<i>.</i>	Overflight coordination indicator (FDIO locations only).
NOTE-	The overflight coordination indicator identifies the facility to which flight data has been forwarded.
8.	Estimated time of arrival at the coordination fix.

8A. OPTIONAL USE.

8B.	OPTIONAL USE , when voice recorders are operational;
	REQUIRED USE , when the voice recorders
	are not operating and strips are being used at
	the facility. This space is used to record
	reported RA events when the voice recorders
	are not operational and strips are being used at
	the facility. The letters RA followed by a climb
	or descent arrow (if the climb or descent action is reported) and the time (hhmm) the event is
	reported,
9.	Altitude and route of flight through the terminal area.
NOTE-	Altitude information may be written in thousands of feet provided the procedure is authorized by the facility manager, and is defined in a facility directive, i.e., FL 230 as 23, 5,000 feet as 5, and 2,800 as 2.8.
9A.	OPTIONAL USE.
9B.	OPTIONAL USE.
9C.	OPTIONAL USE.
10 19	Enter data as anapified by a facility directive

Information Recorded

10-18. Enter data as specified by a facility directive.

NOTE-

National standardization of items (10 through 18) is not practical because of regional and local variations in operating methods; e.g., single fix, multiple fix, radar, tower en route control, etc.

Appendix 6: Internet Resources

The following are the specific URLs for the websites referenced within the chapters. You may find these sites very useful in researching your ATC options.

Chapter 1 Internet links

Wikipedia.com—Air Traffic Controller	
http://en.wikipedia.org/wiki/Air_traffic_con	troller

How Stuff Works—Air Traffic Control

http://travel.howstuffworks.com/air-traffic-control.htm

Work Roles

https://www.faa.gov/jobs/career_fields/aviation_careers/atc_roles/

Occupational Outlook Handbook, 2012

http://www.bls.gov/ooh/transportation-and-material-moving/air-traffic-controllers.htm

Pay and benefits

http://www.faa.gov/about/office_org/headquarters_offices/ahr/jobs_careers/occupations/ atc/benefits_training/

FAA

http://www.faa.gov

Denver Center http://www.nw.faa.gov/ats/zdartcc/careers.htm

Chapter 2 Internet Links and Sources

A Plan for the Future: FAA Staffing 2012–2021	
http://www.faa.gov/air_traffic/publications/	/controller_staffing/media/CWP_2012.pd

FAA ATC qualifications http://www.faa.gov/jobs/job_opportunities/airtraffic_controllers/

Williams. T. P. (2005, May). 2005-2014 Air Traffic Controller Workforce Plan En Route. Briefing to the National Hispanic Coalition of Federal Aviation Employees (NHCFAE).

FAA Careers CTI

http://www.faa.gov/jobs/job_opportunities/airtraffic_controllers/

JO 3120.4N—Air Traffic Technical Training http://www.faa.gov/air_traffic/publications/

AvWeb

www.avweb.com

FAAH 7110.65

http://www.faa.gov/air_traffic/publications

NASA ATC Tutorial

http://virtualskies.arc.nasa.gov/

ZTL Live audio

http://atcmonitor.com/

Department of Labor, Occupational Outlook Handbook

http://www.bls.gov/ooh/Transportation-and-Material-Moving/Air-traffic-controllers.htm

Latest list of FAA AT-CTI schools:

http://www.faa.gov/about/office_org/headquarters_offices/ato/service_units/operations/at_cti/schools/

FORM NUMBER	FORM NAME	
OF-612	Application for Employment	
OF-306 Declaration for Federal Employment		
SF-15	Application for 10-Point Veteran Preference	
SF-181	Race and National Origin Identification	
FAA-3330-473	2181/1825 Supplemental Qualifications Statement	
FAA-52569	Retired Military Air Traffic Control Specialist	
ACForm3300-70	VRA-GFP	
Standard Form 86	Questionnaire for National Security Positions	

Chapter 3 Internet links and sources

Heil, M. and Agnew, B. (2000, April). *The Effects of previous computer experience on air traffic-selection and training (AT-SAT) test performance* DOT/FAA/AM-00/12. Civil Aeromedical Federal Aviation Oklahoma City, OK. (http://www.hf.faa.gov/docs/508/docs/cami/00_12.pdf)

Broach, D., Byrne, C., Manning, C., Pierce, L., McCauley, D. and Bleckley, M.K. (2013 March). *The Validity of the Air Traffic Selection and Training (AT-SAT) Test Battery in Operational Use* CAMI FAA, Oklahoma City, OK DOT/FAA/AM-13/3. (http://www.faa.gov/ data_research/research/med_humanfacs/oamtechreports/2010s/media/201303.pdf)

Morath, R., Cronin, B. & Heil, M. (2004). Dynamic and interactive computerized tests of cognitive, perceptual, and psychomotor abilities: A comparison of a computerized test battery with the ASVAB in predicting training and job performance among airmen and sailors. IPMAAC Conference presentation.

Federal Aviation Administration (FAA). (no date). Pamphlet: Air traffic-selection and training (AT-SAT) for the next generation of air traffic control.

GAO FAA Needs to Better Prepare for Impending Wave of Controller Attrition http://www.gao.gov/new.items/d02591.pdf

FAA Staffing http://www.faa.gov/air_traffic/publications/controller_staffing/

FAA testing policy http://www.instruction.greenriver.edu/aviation/downloads/pdfs/CTI_ Overview_and_%20FAQ%27s_CTI_School_Version.pdf http://www.stcloudstate.edu/aviation/documents/SCSUAirTrafficControlProgram Websiteinfo5-8-10.pdf

Professional Women Controller Organization http://www.pwcinc.org/

FAA ATO presentation May 7, 2005. 2005-2014 Air Traffic Controller Workforce Plan En Route.

AeroStudios simulation software ATCSimulator2 http://www.atcsimulator.com/ TowerCab http://www.towercab.com/

GRE Test Preparation Practice Exercises: http://www.syvum.com/gre/

Miller Analogy Test Online Course: http://www.testprepreview.com/mat_practice.htm

Abstract Reasoning Symbols: http://www.kent.ac.uk/careers/tests/spatialtest.htm

Web addresses for the document in Appendix 3, FAA FG-2152-1: http://www.faa.gov/AHR/POLICY/hrpm/bulletin/pb33pd.doc http://www.faa.gov/ahr/policy/hrpm/bulletin/pb33stan.doc http://www.faa.gov/AHR/policy/hrpm/bulletin/bullet33.cfm

Glossary

Pilot/Controller Glossary*

This Glossary was compiled to promote a common understanding of the terms used in the Air Traffic Control system. It includes those terms which are intended for pilot/controller communications. Those terms most frequently used in pilot/controller communications are printed in *bold italics*. The definitions are primarily defined in an operational sense applicable to both users and operators of the National Airspace System. Use of the Glossary will preclude any misunderstandings concerning the system's design, function, and purpose.

Because of the international nature of flying, terms used in the Lexicon, published by the International Civil Aviation Organization (ICAO), are included when they differ from FAA definitions. These terms are followed by "[ICAO]." For the reader's convenience, there are also cross references to related terms in other parts of the Glossary and to other documents, such as the Code of Federal Regulations (CFR) and the Aeronautical Information Manual (AIM).

A

AAI. (See ARRIVAL AIRCRAFT INTERVAL.)

AAR. (See AIRPORT ARRIVAL RATE.)

- ABBREVIATED IFR FLIGHT PLANS. An authorization by ATC requiring pilots to submit only that information needed for the purpose of ATC. It includes only a small portion of the usual IFR flight plan information. In certain instances, this may be only aircraft identification, location, and pilot request. Other information may be requested if needed by ATC for separation/control purposes. It is frequently used by aircraft which are airborne and desire an instrument approach or by aircraft which are on the ground and desire a climb to VFR-on-top. (See VFR-ON-TOP.) (Refer to AIM.)
- *ABEAM*. An aircraft is "abeam" a fix, point, or object when that fix, point, or object is approximately 90 degrees to the right or left of the aircraft track. Abeam indicates a general position rather than a precise point.

- *ABORT.* To terminate a preplanned aircraft maneuver; e.g., an aborted takeoff.
- ACC [ICAO]. (See ICAO term AREA CONTROL CENTER.)
- ACCELERATE-STOP DISTANCE AVAILABLE. The runway plus stopway length declared available and suitable for the acceleration and deceleration of an airplane aborting a takeoff.
- ACCELERATE-STOP DISTANCE AVAILABLE [ICAO]. The length of the take-off run available plus the length of the stopway if provided.
- ACDO. (See AIR CARRIER DISTRICT OFFICE.)
- *ACKNOWLEDGE*. Let me know that you have received and understood this message.
- ACL. (See AIRCRAFT LIST.)
- ACLS. (See AUTOMATIC CARRIER LANDING SYSTEM.)
- ACLT. (See ACTUAL CALCULATED LANDING TIME.)

^{*} From FAA Order JO 7110.65V, Air Traffic Control, pages PCG A-1 to PCG W-2. http://www.faa.gov/air_traffic/publications/

ACROBATIC FLIGHT. An intentional maneuver involving an abrupt change in an aircraft's attitude, an abnormal attitude, or abnormal acceleration not necessary for normal flight. (See ICAO term ACRO-BATIC FLIGHT.) (Refer to 14 CFR Part 91.)

ACROBATIC FLIGHT [ICAO]. Maneuvers intentionally performed by an aircraft involving an abrupt change in its attitude, an abnormal attitude, or an abnormal variation in speed.

ACTIVE RUNWAY. (See RUNWAY IN USE/ ACTIVE RUNWAY/DUTY RUNWAY.)

ACTUAL CALCULATED LANDING TIME. ACLT is a flight's frozen calculated landing time. An actual time determined at freeze calculated landing time (FCLT) or meter list display interval (MLDI) for the adapted vertex for each arrival aircraft based upon runway configuration, airport acceptance rate, airport arrival delay period, and other metered arrival aircraft. This time is either the vertex time of arrival (VTA) of the aircraft or the tentative calculated landing time (TCLT)/ACLT of the previous aircraft plus the arrival aircraft interval (AAI), whichever is later. This time will not be updated in response to the aircraft's progress.

ACTUAL NAVIGATION PERFORMANCE (ANP). (See REQUIRED NAVIGATION PERFORMANCE.)

ADS [ICAO]. (See ICAO term AUTOMATIC DEPENDENT SURVEILLANCE.)

ADS-B. (See AUTOMATIC DEPENDENT SURVEILLANCE–BROADCAST.)

ADS–C. (See AUTOMATIC DEPENDENT SURVEILLANCE–CONTRACT.)

ADDITIONAL SERVICES. Advisory information provided by ATC which includes but is not limited to the following:

a. Traffic advisories.

b. Vectors, when requested by the pilot, to assist aircraft receiving traffic advisories to avoid observed traffic.

c. Altitude deviation information of 300 feet or more from an assigned altitude as observed on a verified (reading correctly) automatic altitude readout (Mode C).

d. Advisories that traffic is no longer a factor.

e. Weather and chaff information.

f. Weather assistance.

g. Bird activity information.

h. Holding pattern surveillance. Additional services are provided to the extent possible contingent only

upon the controller's capability to fit them into the performance of higher priority duties and on the basis of limitations of the radar, volume of traffic, frequency congestion, and controller workload. The controller has complete discretion for determining if he/she is able to provide or continue to provide a service in a particular case. The controller's reason not to provide or continue to provide a service in a particular case is not subject to question by the pilot and need not be made known to him/her.

(See TRAFFIC ADVISORIES.) (Refer to AIM.)

ADF. (See AUTOMATIC DIRECTION FINDER.)

ADIZ. (See AIR DEFENSE IDENTIFICATION ZONE.)

ADLY. (See ARRIVAL DELAY.)

ADMINISTRATOR. The Federal Aviation Administrator or any person to whom he/she has delegated his/her authority in the matter concerned.

ADR. (See AIRPORT DEPARTURE RATE.)

ADS [ICAO]. (See ICAO term AUTOMATIC DEPENDENT SURVEILLANCE.)

ADS-B. (See AUTOMATIC DEPENDENT SURVEILLANCE-BROADCAST.)

ADS–C. (See AUTOMATIC DEPENDENT SURVEILLANCE–CONTRACT.)

ADVISE INTENTIONS. Tell me what you plan to do.

ADVISORY. Advice and information provided to assist pilots in the safe conduct of flight and aircraft movement. (See ADVISORY SERVICE.)

ADVISORY FREQUENCY. The appropriate frequency to be used for Airport Advisory Service. (See LOCAL AIRPORT ADVISORY.) (See UNICOM.) (Refer to ADVISORY CIRCULAR NO. 90-42.) (Refer to AIM.)

ADVISORY SERVICE. Advice and information provided by a facility to assist pilots in the safe conduct of flight and aircraft movement. (See ADDI-TIONAL SERVICES.) (See EN ROUTE FLIGHT ADVISORY SERVICE.) (See LOCAL AIRPORT ADVISORY.) (See RADAR ADVISORY.) (See SAFETY ALERT.) (See TRAFFIC ADVISORIES.) (Refer to AIM.)

AERIAL REFUELING. A procedure used by the military to transfer fuel from one aircraft to another during flight. (Refer to VFR/IFR Wall Planning Charts.) AERODROME. A defined area on land or water (including any buildings, installations and equipment) intended to be used either wholly or in part for the arrival, departure, and movement of aircraft.

AERODROME BEACON [ICAO]. Aeronautical beacon used to indicate the location of an aerodrome from the air.

AERODROME CONTROL SERVICE [ICAO]. Air traffic control service for aerodrome traffic.

AERODROME CONTROL TOWER [ICAO]. A unit established to provide air traffic control service to aerodrome traffic.

AERODROME ELEVATION [ICAO]. The elevation of the highest point of the landing area.

AERODROME TRAFFIC CIRCUIT [ICAO]. The specified path to be flown by aircraft operating in the vicinity of an aerodrome.

AERONAUTICAL BEACON. A visual NAVAID displaying flashes of white and/or colored light to indicate the location of an airport, a heliport, a landmark, a certain point of a Federal airway in mountainous terrain, or an obstruction. (See AIRPORT ROTATING BEACON.) (Refer to AIM.)

AERONAUTICAL CHART. A map used in air navigation containing all or part of the following: topographic features, hazards and obstructions, navigation aids, navigation routes, designated airspace, and airports. Commonly used aeronautical charts are:

a. Sectional Aeronautical Charts (1:500,000). Designed for visual navigation of slow or medium speed aircraft. Topographic information on these charts features the portrayal of relief and a judicious selection of visual check points for VFR flight. Aeronautical information includes visual and radio aids to navigation, airports, controlled airspace, restricted areas, obstructions, and related data.

b. VFR Terminal Area Charts (1:250,000). Depict Class B airspace which provides for the control or segregation of all the aircraft within Class B airspace. The chart depicts topographic information and aeronautical information which includes visual and radio aids to navigation, airports, controlled airspace, restricted areas, obstructions, and related data.

c. World Aeronautical Charts (WAC) (1:1,000,000). Provide a standard series of aeronautical charts covering land areas of the world at a size and scale convenient for navigation by moderate speed aircraft. Topographic information includes cities and towns, principal roads, railroads, distinctive landmarks, drainage, and relief. Aeronautical information includes visual and radio aids to navigation, airports, airways, restricted areas, obstructions, and other pertinent data.

d. En Route Low Altitude Charts. Provide aeronautical information for en route instrument navigation (IFR) in the low altitude stratum. Information includes the portrayal of airways, limits of controlled airspace, position identification and frequencies of radio aids, selected airports, minimum en route and minimum obstruction clearance altitudes, airway distances, reporting points, restricted areas, and related data. Area charts, which are a part of this series, furnish terminal data at a larger scale in congested areas.

e. En Route High Altitude Charts. Provide aeronautical information for en route instrument navigation (IFR) in the high altitude stratum. Information includes the portrayal of jet routes, identification and frequencies of radio aids, selected airports, distances, time zones, special use airspace, and related information.

f. Instrument Approach Procedures (IAP) Charts. Portray the aeronautical data which is required to execute an instrument approach to an airport. These charts depict the procedures, including all related data, and the airport diagram. Each procedure is designated for use with a specific type of electronic navigation system including NDB, TACAN, VOR, ILS/MLS, and RNAV. These charts are identified by the type of navigational aid(s) which provide final approach guidance.

g. Instrument Departure Procedure (DP) Charts. Designed to expedite clearance delivery and to facilitate transition between takeoff and en route operations. Each DP is presented as a separate chart and may serve a single airport or more than one airport in a given geographical location.

h. Standard Terminal Arrival (STAR) Charts. Designed to expedite air traffic control arrival procedures and to facilitate transition between en route and instrument approach operations. Each STAR procedure is presented as a separate chart and may serve a single airport or more than one airport in a given geographical location.

i. Airport Taxi Charts. Designed to expedite the efficient and safe flow of ground traffic at an airport. These charts are identified by the official airport name; e.g., Ronald Reagan Washington National Airport.

(See ICAO term AERONAUTICAL CHART.)

AERONAUTICAL CHART [ICAO]. A representation of a portion of the earth, its culture and relief, specifically designated to meet the requirements of air navigation.

AERONAUTICAL INFORMATION MANUAL (AIM). A primary FAA publication whose purpose is to instruct airmen about operating in the National Airspace System of the U.S. It provides basic flight information, ATC Procedures and general instructional information concerning health, medical facts, factors affecting flight safety, accident and hazard reporting, and types of aeronautical charts and their use.

AERONAUTICAL INFORMATION PUBLICA-TION (AIP) [ICAO]. A publication issued by or with the authority of a State and containing aeronautical information of a lasting character essential to air navigation.

A/FD. (See AIRPORT/FACILITY DIRECTORY.) *AFFIRMATIVE*. Yes.

- AFIS. (See AUTOMATIC FLIGHT INFORMA-TION SERVICE—ALASKA FSS's ONLY.)
- AFP. (See AIRSPACE FLOW PROGRAM.)
- AIM. (See AERONAUTICAL INFORMATION MANUAL.)
- AIP [ICAO]. (See ICAO term AERONAUTICAL INFORMATION PUBLICATION.)
- AIR CARRIER DISTRICT OFFICE. An FAA field office serving an assigned geographical area, staffed with Flight Standards personnel serving the aviation industry and the general public on matters related to the certification and operation of scheduled air carriers and other large aircraft operations.

AIR DEFENSE EMERGENCY. A military emergency condition declared by a designated authority. This condition exists when an attack upon the continental U.S., Alaska, Canada, or U.S. installations in Greenland by hostile aircraft or missiles is considered probable, is imminent, or is taking place. (Refer to AIM.)

AIR DEFENSE IDENTIFICATION ZONE (ADIZ). The area of airspace over land or water, extending upward from the surface, within which the ready identification, the location, and the control of aircraft are required in the interest of national security.

- a. Domestic Air Defense Identification Zone. An ADIZ within the United States along an international boundary of the United States.
- b. Coastal Air Defense Identification Zone. An ADIZ over the coastal waters of the United States.

- c. Distant Early Warning Identification Zone (DEWIZ). An ADIZ over the coastal waters of the State of Alaska.
- d. Land-Based Air Defense Identification Zone. An ADIZ over U.S. metropolitan areas, which is activated and deactivated as needed, with dimensions, activation dates and other relevant information disseminated via NOTAM.

Note: ADIZ locations and operating and flight plan requirements for civil aircraft operations are specified in 14 CFR Part 99. (Refer to AIM.)

- AIR NAVIGATION FACILITY. Any facility used in, available for use in, or designed for use in, aid of air navigation, including landing areas, lights, any apparatus or equipment for disseminating weather information, for signaling, for radio-directional finding, or for radio or other electrical communication, and any other structure or mechanism having a similar purpose for guiding or controlling flight in the air or the landing and takeoff of aircraft. (See NAVIGATIONAL AID.)
- AIR ROUTE SURVEILLANCE RADAR. Air route traffic control center (ARTCC) radar used primarily to detect and display an aircraft's position while en route between terminal areas. The ARSR enables controllers to provide radar air traffic control service when aircraft are within the ARSR coverage. In some instances, ARSR may enable an ARTCC to provide terminal radar services similar to but usually more limited than those provided by a radar approach control.
- AIR ROUTE TRAFFIC CONTROL CENTER. A facility established to provide air traffic control service to aircraft operating on IFR flight plans within controlled airspace and principally during the en route phase of flight. When equipment capabilities and controller workload permit, certain advisory/ assistance services may be provided to VFR aircraft. (See EN ROUTE AIR TRAFFIC CONTROL SERVICES.) (Refer to AIM.)
- AIR TAXI. Used to describe a helicopter/VTOL aircraft movement conducted above the surface but normally not above 100 feet AGL. The aircraft may proceed either via hover taxi or flight at speeds more than 20 knots. The pilot is solely responsible for selecting a safe airspeed/altitude for the operation being conducted. (See HOVER TAXI.) (Refer to AIM.)

AIR TRAFFIC. Aircraft operating in the air or on an airport surface, exclusive of loading ramps and parking areas. (See ICAO term AIR TRAFFIC.)

AIR TRAFFIC [ICAO]. All aircraft in flight or operating on the maneuvering area of an aerodrome.

AIR TRAFFIC CLEARANCE. An authorization by air traffic control for the purpose of preventing collision between known aircraft, for an aircraft to proceed under specified traffic conditions within controlled airspace. The pilot-in-command of an aircraft may not deviate from the provisions of a visual flight rules (VFR) or instrument flight rules (IFR) air traffic clearance except in an emergency or unless an amended clearance has been obtained. Additionally, the pilot may request a different clearance from that which has been issued by air traffic control (ATC) if information available to the pilot makes another course of action more practicable or if aircraft equipment limitations or company procedures forbid compliance with the clearance issued. Pilots may also request clarification or amendment, as appropriate, any time a clearance is not fully understood, or considered unacceptable because of safety of flight. Controllers should, in such instances and to the extent of operational practicality and safety, honor the pilot's request. 14 CFR Part 91.3(a) states: "The pilot in command of an aircraft is directly responsible for, and is the final authority as to, the operation of that aircraft." THE PILOT IS **RESPONSIBLE TO REQUEST AN AMENDED** CLEARANCE if ATC issues a clearance that would cause a pilot to deviate from a rule or regulation, or in the pilot's opinion, would place the aircraft in jeopardy. (See ATC INSTRUCTIONS.) (See ICAO term AIR TRAFFIC CONTROL CLEARANCE.)

AIR TRAFFIC CONTROL. A service operated by appropriate authority to promote the safe, orderly and expeditious flow of air traffic. (See ICAO term AIR TRAFFIC CONTROL SERVICE.)

AIR TRAFFIC CONTROL CLEARANCE [ICAO]. Authorization for an aircraft to proceed under conditions specified by an air traffic control unit.

Note 1: For convenience, the term air traffic control clearance is frequently abbreviated to clearance when used in appropriate contexts.

Note 2: The abbreviated term clearance may be prefixed by the words taxi, takeoff, departure, en route, approach or landing to indicate the particular portion of flight to which the air traffic control clearance relates.

AIR TRAFFIC CONTROL SERVICE. (See AIR TRAFFIC CONTROL.)

AIR TRAFFIC CONTROL SERVICE [ICAO]. A

service provided for the purpose of:

a. Preventing collisions: 1. Between aircraft; and

2. On the maneuvering area between aircraft and obstructions.

b. Expediting and maintaining an orderly flow of air traffic.

AIR TRAFFIC CONTROL SPECIALIST. A person authorized to provide air traffic control service. (See AIR TRAFFIC CONTROL.) (See FLIGHT SERVICE STATION.) (See ICAO term CONTROLLER.)

AIR TRAFFIC CONTROL SYSTEM COMMAND CENTER (ATCSCC). An Air Traffic Tactical Operations facility responsible for monitoring and managing the flow of air traffic throughout the NAS, producing a safe, orderly, and expeditious flow of traffic while minimizing delays. The following functions are located at the ATCSCC:

a. Central Altitude Reservation Function (CARF). Responsible for coordinating, planning, and approving special user requirements under the Altitude Reservation (ALTRV) concept. (See ALTITUDE RESERVATION)

b. Airport Reservation Office (ARO). Responsible for approving IFR flights at designated high density traffic airports (John F. Kennedy, LaGuardia, and Ronald Reagan Washington National) during specified hours. (Refer to 14 CFR Part 93.) (Refer to AIRPORT/FACILITY DIRECTORY.)

c. U.S. Notice to Airmen (NOTAM) Office. Responsible for collecting, maintaining, and distributing NOTAMs for the U.S. civilian and military, as well as international aviation communities. (See NOTICE TO AIRMEN)

d. Weather Unit. Monitor all aspects of weather for the U.S. that might affect aviation including cloud cover, visibility, winds, precipitation, thunderstorms, icing, turbulence, and more. Provide forecasts based on observations and on discussions with meteorologists from various National Weather Service offices, FAA facilities, airlines, and private weather services. AIR TRAFFIC SERVICE. A generic term meaning:

- a. Flight Information Service.
- b. Alerting Service.
- c. Air Traffic Advisory Service.
- d. Air Traffic Control Service:
- 1. Area Control Service,
- 2. Approach Control Service, or
- 3. Airport Control Service.
- AIR TRAFFIC SERVICE (ATS) ROUTES. The term "ATS Route" is a generic term that includes "VOR Federal airways," "colored Federal airways," "jet routes," and "RNAV routes." The term "ATS route" does not replace these more familiar route names, but serves only as an overall title when listing the types of routes that comprise the United States route structure.
- AIRBORNE. An aircraft is considered airborne when all parts of the aircraft are off the ground.
- AIRBORNE DELAY. Amount of delay to be encountered in airborne holding.
- AIRCRAFT. Device(s) that are used or intended to be used for flight in the air, and when used in air traffic control terminology, may include the flight crew. (See ICAO term AIRCRAFT.)
- AIRCRAFT [ICAO]. Any machine that can derive support in the atmosphere from the reactions of the air other than the reactions of the air against the earth's surface.
- AIRCRAFT APPROACH CATEGORY. A grouping of aircraft based on a speed of 1.3 times the stall speed in the landing configuration at maximum gross landing weight. An aircraft must fit in only one category. If it is necessary to maneuver at speeds in excess of the upper limit of a speed range for a category, the minimums for the category for that speed must be used. For example, an aircraft which falls in Category A, but is circling to land at a speed in excess of 91 knots, must use the approach Category B minimums when circling to land. The categories are as follows:
 - a. Category A. Speed less than 91 knots.
 - b. Category B. Speed 91 knots or more but less than 121 knots.
 - c. Category C. Speed 121 knots or more but less than 141 knots.
 - d. Category D. Speed 141 knots or more but less than 166 knots.
 - e. Category E. Speed 166 knots or more. (Refer to 14 CFR Part 97.)

- AIRCRAFT CLASSES. For the purposes of Wake Turbulence Separation Minima, ATC classifies aircraft as Heavy, Large, and Small as follows:
 - a. Heavy. Aircraft capable of takeoff weights of 300,000 pounds or more whether or not they are operating at this weight during a particular phase of flight.
 - b. Large. Aircraft of more than 41,000 pounds, maximum certificated takeoff weight, up to but not including 300,000 pounds.
 - c. Small. Aircraft of 41,000 pounds or less maximum certificated takeoff weight. (Refer to AIM.)
- AIRCRAFT CONFLICT. Predicted conflict, within URET, of two aircraft, or between aircraft and airspace. A Red alert is used for conflicts when the predicted minimum separation is 5 nautical miles or less. A Yellow alert is used when the predicted minimum separation is between 5 and approximately 12 nautical miles. A Blue alert is used for conflicts between an aircraft and predefined airspace. (See USER REQUEST EVALUATION TOOL.)
- AIRCRAFT LIST (ACL). A view available with URET that lists aircraft currently in or predicted to be in a particular sector's airspace. The view contains textual flight data information in line format and may be sorted into various orders based on the specific needs of the sector team. (See USER REQUEST EVALUATION TOOL.)
- AIRCRAFT SURGE LAUNCH AND RECOVERY.
- Procedures used at USAF bases to provide increased launch and recovery rates in instrument flight rules conditions. ASLAR is based on:
- a. Reduced separation between aircraft which is based on time or distance. Standard arrival separation applies between participants including multiple flights until the DRAG point. The DRAG point is a published location on an ASLAR approach where aircraft landing second in a formation slows to a predetermined airspeed. The DRAG point is the reference point at which MARSA applies as expanding elements effect separation within a flight or between subsequent participating flights.
- b. ASLAR procedures shall be covered in a Letter of Agreement between the responsible USAF military ATC facility and the concerned Federal Aviation Administration facility. Initial Approach Fix spacing requirements are normally addressed as a minimum.

AIRMEN'S METEOROLOGICAL INFORMA-TION. (See AIRMET.)

- *AIRMET.* In-flight weather advisories issued only to amend the area forecast concerning weather phenomena which are of operational interest to all aircraft and potentially hazardous to aircraft having limited capability because of lack of equipment, instrumentation, or pilot qualifications. AIRMETs concern weather of less severity than that covered by SIGMETs or Convective SIGMETs. AIRMETs cover moderate icing, moderate turbulence, sustained winds of 30 knots or more at the surface, widespread areas of ceilings less than 1,000 feet and/or visibility less than 3 miles, and extensive mountain obscurement. (See AWW.) (See CON-VECTIVE SIGMET.) (See CWA.) (See SIGMET.) (Refer to AIM.)
- AIRPORT. An area on land or water that is used or intended to be used for the landing and takeoff of aircraft and includes its buildings and facilities, if any.
- AIRPORT ADVISORY AREA. The area within ten miles of an airport without a control tower or where the tower is not in operation, and on which a Flight Service Station is located. (See LOCAL AIRPORT ADVISORY.) (Refer to AIM.)
- AIRPORT ARRIVAL RATE (AAR). A dynamic input parameter specifying the number of arriving aircraft which an airport or airspace can accept from the ARTCC per hour. The AAR is used to calculate the desired interval between successive arrival aircraft.
- AIRPORT DEPARTURE RATE (ADR). A dynamic parameter specifying the number of aircraft which can depart an airport and the airspace can accept per hour.
- AIRPORT ELEVATION. The highest point of an airport's usable runways measured in feet from mean sea level. (See TOUCHDOWN ZONE ELEVATION.) (See ICAO term AERODROME ELEVATION.)
- AIRPORT/FACILITY DIRECTORY. A publication designed primarily as a pilot's operational manual containing all airports, seaplane bases, and heliports open to the public including communications data, navigational facilities, and certain special notices and procedures. This publication is issued in seven volumes according to geographical area.

- AIRPORT LIGHTING. Various lighting aids that may be installed on an airport. Types of airport lighting include:
 - a. Approach Light System (ALS). An airport lighting facility which provides visual guidance to landing aircraft by radiating light beams in a directional pattern by which the pilot aligns the aircraft with the extended centerline of the runway on his/her final approach for landing. Condenser-Discharge Sequential Flashing Lights/Sequenced Flashing Lights may be installed in conjunction with the ALS at some airports. Types of Approach Light Systems are:
 - 1. ALSF-1. Approach Light System with Sequenced Flashing Lights in ILS Cat-I configuration.
 - 2. ALSF-2. Approach Light System with Sequenced Flashing Lights in ILS Cat-II configuration. The ALSF-2 may operate as an SSALR when weather conditions permit.
 - 3. SSALF. Simplified Short Approach Light System with Sequenced Flashing Lights.
 - 4. SSALR. Simplified Short Approach Light System with Runway Alignment Indicator Lights.
 - 5. MALSF. Medium Intensity Approach Light System with Sequenced Flashing Lights.
 - 6. MALSR. Medium Intensity Approach Light System with Runway Alignment Indicator Lights.
 - 7. RLLS. Runway Lead-in Light System. Consists of one or more series of flashing lights installed at or near ground level that provides positive visual guidance along an approach path, either curving or straight, where special problems exist with hazardous terrain, obstructions, or noise abatement procedures.
 - 8. RAIL. Runway Alignment Indicator Lights. Sequenced Flashing Lights which are installed only in combination with other light systems.
 - 9. ODALS. Omnidirectional Approach Lighting System consists of seven omnidirectional flashing lights located in the approach area of a nonprecision runway. Five lights are located on the runway centerline extended with the first light located 300 feet from the threshold and extending at equal intervals up to 1,500 feet from the threshold. The other two lights are located, one on each side of the runway threshold, at a lateral distance of 40 feet from the runway edge, or 75 feet from the runway edge when installed on a runway equipped with a VASI. (Refer to FAAO JO 6850.2, VISUAL GUIDANCE LIGHT-ING SYSTEMS.)

- b. Runway Lights/Runway Edge Lights- Lights having a prescribed angle of emission used to define the lateral limits of a runway. Runway lights are uniformly spaced at intervals of approximately 200 feet, and the intensity may be controlled or preset.
- c. Touchdown Zone Lighting. Two rows of transverse light bars located symmetrically about the runway centerline normally at 100 foot intervals. The basic system extends 3,000 feet along the runway.
- d. Runway Centerline Lighting. Flush centerline lights spaced at 50-foot intervals beginning 75 feet from the landing threshold and extending to within 75 feet of the opposite end of the runway.
- e. Threshold Lights- Fixed green lights arranged symmetrically left and right of the runway centerline, identifying the runway threshold.
- f. Runway End Identifier Lights (REIL). Two synchronized flashing lights, one on each side of the runway threshold, which provide rapid and positive identification of the approach end of a particular runway.
- g. Visual Approach Slope Indicator (VASI). An airport lighting facility providing vertical visual approach slope guidance to aircraft during approach to landing by radiating a directional pattern of high intensity red and white focused light beams which indicate to the pilot that he/ she is "on path" if he/she sees red/white, "above path" if white/white, and "below path" if red/red. Some airports serving large aircraft have three-bar VASIs which provide two visual glide paths to the same runway.
- h. Precision Approach Path Indicator (PAPI). An airport lighting facility, similar to VASI, providing vertical approach slope guidance to aircraft during approach to landing. PAPIs consist of a single row of either two or four lights, normally installed on the left side of the runway, and have an effective visual range of about 5 miles during the day and up to 20 miles at night. PAPIs radiate a directional pattern of high intensity red and white focused light beams which indicate that the pilot is "on path" if the pilot sees an equal number of white lights and red lights, with white to the left of the red; "above path" if the pilot sees more white than red lights; and "below path" if the pilot sees more red than white lights.
- i. Boundary Lights. Lights defining the perimeter of an airport or landing area. (Refer to AIM.)

AIRPORT MARKING AIDS. Markings used on runway and taxiway surfaces to identify a specific runway, a runway threshold, a centerline, a hold line, etc. A runway should be marked in accordance with its present usage such as:

- a. Visual.
- b. Nonprecision instrument.
- c. Precision instrument.
- (Refer to AIM.)
- AIRPORT REFERENCE POINT (ARP). The approximate geometric center of all usable runway surfaces.
- AIRPORT RESERVATION OFFICE. Office responsible for monitoring the operation of slot controlled airports. It receives and processes requests for unscheduled operations at slot controlled airports.
- AIRPORT ROTATING BEACON. A visual NAVAID operated at many airports. At civil airports, alternating white and green flashes indicate the location of the airport. At military airports, the beacons flash alternately white and green, but are differentiated from civil beacons by dualpeaked (two quick) white flashes between the green flashes. (See INSTRUMENT FLIGHT RULES.) (See SPECIAL VFR OPERATIONS.) (See ICAO term AERO-DROME BEACON.) (Refer to AIM.)
- AIRPORT STREAM FILTER (ASF). An on/off filter that allows the conflict notification function to be inhibited for arrival streams into single or multiple airports to prevent nuisance alerts.
- AIRPORT SURFACE DETECTION EQUIP-MENT (ASDE). Surveillance equipment specifically designed to detect aircraft, vehicular traffic, and other objects, on the surface of an airport, and to present the image on a tower display. Used to augment visual observation by tower personnel of aircraft and/or vehicular movements on runways and taxiways. There are three ASDE systems deployed in the NAS:
 - a. ASDE-3: A Surface Movement Radar.
 - b. ASDE–X: A system that uses a X-band Surface Movement Radar and multilateration. Data from these two sources are fused and presented on a digital display.
 - c. ASDE–3X: An ASDE–X system that uses the ASDE–3 Surface Movement Radar.
- AIRPORT SURVEILLANCE RADAR. Approach control radar used to detect and display an aircraft's position in the terminal area. ASR provides range and azimuth information but does not provide elevation data. Coverage of the ASR can extend up to 60 miles.

AIRPORT TAXI CHARTS. (See AERONAUTICAL CHART.)

AIRPORT TRAFFIC CONTROL SERVICE. A service provided by a control tower for aircraft operating on the movement area and in the vicinity of an airport. (See MOVEMENT AREA.) (See TOWER.) (See ICAO term AERODROME CON-TROL SERVICE.)

AIRPORT TRAFFIC CONTROL TOWER. (See TOWER.)

- AIRSPACE CONFLICT. Predicted conflict of an aircraft and active Special Activity Airspace (SAA).
- AIRSPACE FLOW PROGRAM (AFP). AFP is a Traffic Management (TM) process administered by the Air Traffic Control System Command Center (ATCSCC) where aircraft are assigned an Expect Departure Clearance Time (EDCT) in order to manage capacity and demand for a specific area of the National Airspace System (NAS). The purpose of the program is to mitigate the effects of en route constraints. It is a flexible program and may be implemented in various forms depending upon the needs of the air traffic system.
- AIRSPACE HIERARCHY. Within the airspace classes, there is a hierarchy and, in the event of an overlap of airspace: Class A preempts Class B, Class B preempts Class C, Class C preempts Class D, Class D preempts Class E, and Class E preempts Class G.
- AIRSPEED. The speed of an aircraft relative to its surrounding air mass. The unqualified term "airspeed" means one of the following:
 - a. Indicated Airspeed. The speed shown on the aircraft airspeed indicator. This is the speed used in pilot/controller communications under the general term "airspeed." (Refer to 14 CFR Part 1.)
 - b. True Airspeed. The airspeed of an aircraft relative to undisturbed air. Used primarily in flight planning and en route portion of flight. When used in pilot/controller communications, it is referred to as "true airspeed" and not shortened to "airspeed."
- AIRSTART. The starting of an aircraft engine while the aircraft is airborne, preceded by engine shutdown during training flights or by actual engine failure.
- AIRWAY. A Class E airspace area established in the form of a corridor, the centerline of which is defined by radio navigational aids. (See FEDERAL AIR-WAYS.) (See ICAO term AIRWAY.) (Refer to 14 CFR Part 71.) (Refer to AIM.)

- AIRWAY [ICAO]. A control area or portion thereof established in the form of corridor equipped with radio navigational aids.
- AIRWAY BEACON. Used to mark airway segments in remote mountain areas. The light flashes Morse Code to identify the beacon site. (Refer to AIM.)
- AIT. (See AUTOMATED INFORMATION TRANSFER.)
- ALERFA (Alert Phase) [ICAO]. A situation wherein apprehension exists as to the safety of an aircraft and its occupants.
- ALERT. A notification to a position that there is an aircraft-to-aircraft or aircraft-to-airspace conflict, as detected by Automated Problem Detection (APD).
- ALERT AREA. (See SPECIAL USE AIRSPACE.)
- ALERT NOTICE. A request originated by a flight service station (FSS) or an air route traffic control center (ARTCC) for an extensive communication search for overdue, unreported, or missing aircraft.
- ALERTING SERVICE. A service provided to notify appropriate organizations regarding aircraft in need of search and rescue aid and assist such organizations as required.

ALNOT. (See ALERT NOTICE.)

- ALONG-TRACK DISTANCE (ATD). The distance measured from a point-in-space by systems using area navigation reference capabilities that are not subject to slant range errors.
- ALPHANUMERIC DISPLAY. Letters and numerals used to show identification, altitude, beacon code, and other information concerning a target on a radar display. (See AUTOMATED RADAR TERMINAL SYSTEMS.)
- ALTERNATE AERODROME [ICAO]. An aerodrome to which an aircraft may proceed when it becomes either impossible or inadvisable to proceed to or to land at the aerodrome of intended landing. *Note:* The aerodrome from which a flight departs

may also be an en-route or a destination alternate aerodrome for the flight.

- ALTERNATE AIRPORT. An airport at which an aircraft may land if a landing at the intended airport becomes inadvisable. (See ICAO term ALTERNATE AERODROME.)
- ALTIMETER SETTING. The barometric pressure reading used to adjust a pressure altimeter for variations in existing atmospheric pressure or to the standard altimeter setting (29.92). (Refer to 14 CFR Part 91.) (Refer to AIM.)

ALTITUDE. The height of a level, point, or object measured in feet Above Ground Level (AGL) or from Mean Sea Level (MSL). (See FLIGHT LEVEL.)

- a. MSL Altitude. Altitude expressed in feet measured from mean sea level.
- b. AGL Altitude. Altitude expressed in feet measured above ground level.
- c. Indicated Altitude. The altitude as shown by an altimeter. On a pressure or barometric altimeter it is altitude as shown uncorrected for instrument error and uncompensated for variation from standard atmospheric conditions. (See ICAO term ALTITUDE.)
- ALTITUDE [ICAO]. The vertical distance of a level, a point or an object considered as a point, measured from mean sea level (MSL).
- ALTITUDE READOUT. An aircraft's altitude, transmitted via the Mode C transponder feature, that is visually displayed in 100-foot increments on a radar scope having readout capability. (See ALPHANU-MERIC DISPLAY.) (See AUTOMATED RADAR TERMINAL SYSTEMS.) (Refer to AIM.)
- ALTITUDE RESERVATION. Airspace utilization under prescribed conditions normally employed for the mass movement of aircraft or other special user requirements which cannot otherwise be accomplished. ALTRVs are approved by the appropriate FAA facility. (See AIR TRAFFIC CONTROL SYSTEM COMMAND CENTER.)
- ALTITUDE RESTRICTION. An altitude or altitudes, stated in the order flown, which are to be maintained until reaching a specific point or time. Altitude restrictions may be issued by ATC due to traffic, terrain, or other airspace considerations.
- ALTITUDE RESTRICTIONS ARE CANCELED. Adherence to previously imposed altitude restrictions is no longer required during a climb or descent.
- ALTRV. (See ALTITUDE RESERVATION.)
- AMVER. (See AUTOMATED MUTUAL-ASSIS-TANCE VESSEL RESCUE SYSTEM.)
- APB. (See AUTOMATED PROBLEM DETEC-TION BOUNDARY.)
- APD. (See AUTOMATED PROBLEM DETECTION.)
- APDIA. (See AUTOMATED PROBLEM DETEC-TION INHIBITED AREA.)
- APPROACH CLEARANCE. Authorization by ATC for a pilot to conduct an instrument approach. The type of instrument approach for which a clearance

and other pertinent information is provided in the approach clearance when required. (See CLEARED APPROACH.) (See INSTRUMENT APPROACH PROCEDURE.) (Refer to AIM.) (Refer to 14 CFR Part 91.)

- APPROACH CONTROL FACILITY. A terminal ATC facility that provides approach control service in a terminal area. (See APPROACH CONTROL SERVICE.) (See RADAR APPROACH CON-TROL FACILITY.)
- APPROACH CONTROL SERVICE. Air traffic control service provided by an approach control facility for arriving and departing VFR/IFR aircraft and, on occasion, en route aircraft. At some airports not served by an approach control facility, the ARTCC provides limited approach control service. (See ICAO term APPROACH CONTROL SERVICE.) (Refer to AIM.)
- APPROACH CONTROL SERVICE [ICAO]. Air traffic control service for arriving or departing controlled flights.
- APPROACH GATE. An imaginary point used within ATC as a basis for vectoring aircraft to the final approach course. The gate will be established along the final approach course 1 mile from the final approach fix on the side away from the airport and will be no closer than 5 miles from the landing threshold.
- APPROACH LIGHT SYSTEM. (See AIRPORT LIGHTING.)
- APPROACH SEQUENCE. The order in which aircraft are positioned while on approach or awaiting approach clearance. (See LANDING SEQUENCE.) (See ICAO term APPROACH SEQUENCE.)
- APPROACH SEQUENCE [ICAO]. The order in which two or more aircraft are cleared to approach to land at the aerodrome.
- APPROACH SPEED. The recommended speed contained in aircraft manuals used by pilots when making an approach to landing. This speed will vary for different segments of an approach as well as for aircraft weight and configuration.
- APPROPRIATE ATS AUTHORITY [ICAO]. The relevant authority designated by the State responsible for providing air traffic services in the airspace concerned. In the United States, the "appropriate ATS authority" is the Program Director for Air Traffic Planning and Procedures, ATP-1.

APPROPRIATE AUTHORITY.

- a. Regarding flight over the high seas: the relevant authority is the State of Registry.
- b. Regarding flight over other than the high seas: the relevant authority is the State having sovereignty over the territory being overflown.
- APPROPRIATE OBSTACLE CLEARANCE MINIMUM ALTITUDE. Any of the following: (See Minimum En Route Altitude–MEA.) (See Minimum IFR Altitude–MIA.) (See Minimum Obstruction Clearance Altitude–MOCA.) (See Minimum Vectoring Altitude–MVA.)
- APPROPRIATE TERRAIN CLEARANCE MINI-MUM ALTITUDE. Any of the following: (See Minimum En Route Altitude–MEA.) (See Minimum IFR Altitude–MIA.) (See Minimum Obstruction Clearance Altitude–MOCA.) (See Minimum Vectoring Altitude–MVA.)
- APRON. A defined area on an airport or heliport intended to accommodate aircraft for purposes of loading or unloading passengers or cargo, refueling, parking, or maintenance. With regard to seaplanes, a ramp is used for access to the apron from the water. (See ICAO term APRON.)
- APRON [ICAO]. A defined area, on a land aerodrome, intended to accommodate aircraft for purposes of loading or unloading passengers, mail or cargo, refueling, parking or maintenance.
- ARC. The track over the ground of an aircraft flying at a constant distance from a navigational aid by reference to distance measuring equipment (DME).
- AREA CONTROL CENTER [ICAO]. An air traffic control facility primarily responsible for ATC services being provided IFR aircraft during the en route phase of flight. The U.S. equivalent facility is an air route traffic control center (ARTCC).
- AREA NAVIGATION (RNAV). A method of navigation which permits aircraft operation on any desired flight path within the coverage of ground- or spacebased navigation aids or within the limits of the capability of self-contained aids, or a combination of these.

Note: Area navigation includes performancebased navigation as well as other operations that do not meet the definition of performance-based navigation.

AREA NAVIGATION (RNAV) APPROACH CONFIGURATION:

- a. STANDARD T. An RNAV approach whose design allows direct flight to any one of three initial approach fixes (IAF) and eliminates the need for procedure turns. The standard design is to align the procedure on the extended centerline with the missed approach point (MAP) at the runway threshold, the final approach fix (FAF), and the initial approach/intermediate fix (IAF/IF). The other two IAFs will be established perpendicular to the IF.
- b. MODIFIED T. An RNAV approach design for single or multiple runways where terrain or operational constraints do not allow for the standard T. The "T" may be modified by increasing or decreasing the angle from the corner IAF(s) to the IF or by eliminating one or both corner IAFs.
- c. STANDARD I. An RNAV approach design for a single runway with both corner IAFs eliminated. Course reversal or radar vectoring may be required at busy terminals with multiple runways.
- d. TERMINAL ARRIVAL AREA (TAA). The TAA is controlled airspace established in conjunction with the Standard or Modified T and I RNAV approach configurations. In the standard TAA, there are three areas: straight-in, left base, and right base. The arc boundaries of the three areas of the TAA are published portions of the approach and allow aircraft to transition from the en route structure direct to the nearest IAF. TAAs will also eliminate or reduce feeder routes, departure extensions, and procedure turns or course reversal.
 - 1. STRAIGHT-IN AREA. A 30NM arc centered on the IF bounded by a straight line extending through the IF perpendicular to the intermediate course.
 - 2. LEFT BASE AREA. A 30NM arc centered on the right corner IAF. The area shares a boundary with the straight-in area except that it extends out for 30NM from the IAF and is bounded on the other side by a line extending from the IF through the FAF to the arc.
 - 3. RIGHT BASE AREA. A 30NM arc centered on the left corner IAF. The area shares a boundary with the straight-in area except that it extends out for 30NM from the IAF and is bounded on the other side by a line extending from the IF through the FAF to the arc.

- AREA NAVIGATION (RNAV) GLOBAL POSI-TIONING SYSTEM (GPS) PRECISION RUN-WAY MONITORING (PRM) APPROACH. A GPS approach, which requires vertical guidance, used in lieu of an ILS PRM approach to conduct approaches to parallel runways whose extended centerlines are separated by less than 4,300 feet and at least 3,000 feet, where closely spaced independent approaches are permitted. Also used in lieu of an ILS PRM and/or LDA PRM approach to conduct Simultaneous Offset Instrument Approach (SOIA) operations.
- ARINC. An acronym for Aeronautical Radio, Inc., a corporation largely owned by a group of airlines. ARINC is licensed by the FCC as an aeronautical station and contracted by the FAA to provide communications support for air traffic control and meteorological services in portions of international airspace.
- ARMY AVIATION FLIGHT INFORMATION BULLETIN. A bulletin that provides air operation data covering Army, National Guard, and Army Reserve aviation activities.

ARO. (See AIRPORT RESERVATION OFFICE.)

- ARRESTING SYSTEM. A safety device consisting of two major components, namely, engaging or catching devices and energy absorption devices for the purpose of arresting both tailhook and/or nontailhook-equipped aircraft. It is used to prevent aircraft from overrunning runways when the aircraft cannot be stopped after landing or during aborted takeoff. Arresting systems have various names; e.g., arresting gear, hook device, wire barrier cable. (See ABORT.) (Refer to AIM.)
- ARRIVAL AIRCRAFT INTERVAL. An internally generated program in hundredths of minutes based upon the AAR. AAI is the desired optimum interval between successive arrival aircraft over the vertex.
- ARRIVAL CENTER. The ARTCC having jurisdiction for the impacted airport.

ARRIVAL DELAY. A parameter which specifies a period of time in which no aircraft will be metered for arrival at the specified airport.

ARRIVAL SECTOR. An operational control sector containing one or more meter fixes.

ARRIVAL SECTOR ADVISORY LIST. An ordered list of data on arrivals displayed at the PVD/MDM of the sector which controls the meter fix. ARRIVAL SEQUENCING PROGRAM. The automated program designed to assist in sequencing aircraft destined for the same airport.

ARRIVAL TIME. The time an aircraft touches down on arrival.

ARSR. (See AIR ROUTE SURVEILLANCE RADAR.)

ARTCC. (See AIR ROUTE TRAFFIC CONTROL CENTER.)

ARTS. (See AUTOMATED RADAR TERMINAL SYSTEMS.)

- ASDA. (See ACCELERATE-STOP DISTANCE AVAILABLE.)
- ASDA [ICAO]. (See ICAO Term ACCELERATE-STOP DISTANCE AVAILABLE.)

ASDE. (See AIRPORT SURFACE DETECTION EQUIPMENT.)

ASF. (See AIRPORT STREAM FILTER.)

ASLAR. (See AIRCRAFT SURGE LAUNCH AND RECOVERY.)

ASP. (See ARRIVAL SEQUENCING PROGRAM.)

ASR. (See AIRPORT SURVEILLANCE RADAR.)

ASR APPROACH. (See SURVEILLANCE APPROACH.)

ASSOCIATED. A radar target displaying a data block with flight identification and altitude information. (See UNASSOCIATED.)

ATC. (See AIR TRAFFIC CONTROL.)

ATC ADVISES. Used to prefix a message of noncontrol information when it is relayed to an aircraft by other than an air traffic controller. (See ADVISORY.)

ATC ASSIGNED AIRSPACE. Airspace of defined vertical/lateral limits, assigned by ATC, for the purpose of providing air traffic segregation between the specified activities being conducted within the assigned airspace and other IFR air traffic. (See SPECIAL USE AIRSPACE.)

ATC CLEARS. Used to prefix an ATC clearance when it is relayed to an aircraft by other than an air traffic controller.

ATC INSTRUCTIONS. Directives issued by air traffic control for the purpose of requiring a pilot to take specific actions; e.g., "Turn left heading two five zero," "Go around," "Clear the runway." (Refer to 14 CFR Part 91.)

ATC CLEARANCE. (See AIR TRAFFIC CLEARANCE.)

ATC PREFERRED ROUTE NOTIFICATION.

URET notification to the appropriate controller of the need to determine if an ATC preferred route needs to be applied, based on destination airport. (See ROUTE ACTION NOTIFICATION.) (See USER REQUEST EVALUATION TOOL.)

ATC PREFERRED ROUTES. Preferred routes that are not automatically applied by Host.

ATC REQUESTS. Used to prefix an ATC request when it is relayed to an aircraft by other than an air traffic controller.

ATC SECURITY SERVICES. Communications and security tracking provided by an ATC facility in support of the DHS, the DOD, or other Federal security elements in the interest of national security. Such security services are only applicable within designated areas. ATC security services do not include ATC basic radar services or flight following.

ATC SECURITY SERVICES POSITION. The position responsible for providing ATC security services as defined. This position does not provide ATC, IFR separation, or VFR flight following services, but is responsible for providing security services in an area comprising airspace assigned to one or more ATC operating sectors. This position may be combined with control positions.

ATC SECURITY TRACKING. The continuous tracking of aircraft movement by an ATC facility in support of the DHS, the DOD, or other security elements for national security using radar (i.e., radar tracking) or other means (e.g., manual tracking) without providing basic radar services (including traffic advisories) or other ATC services not defined in this section.

ATCAA. (See ATC ASSIGNED AIRSPACE.)

- ATCRBS. (See RADAR.)
- ATCSCC. (See AIR TRAFFIC CONTROL SYSTEM COMMAND CENTER.)
- ATCT. (See TOWER.)
- ATD. (See ALONG-TRACK DISTANCE.)
- ATIS. (See AUTOMATIC TERMINAL INFORMA-TION SERVICE.)
- ATIS [ICAO]. (See ICAO Term AUTOMATIC TER-MINAL INFORMATION SERVICE.)

ATS ROUTE [ICAO]. A specified route designed for channeling the flow of traffic as necessary for the provision of air traffic services.

Note: The term "ATS Route" is used to mean variously, airway, advisory route, controlled or uncontrolled route, arrival or departure, etc.

AUTOLAND APPROACH. An autoland approach is a precision instrument approach to touchdown and, in some cases, through the landing rollout. An autoland approach is performed by the aircraft autopilot which is receiving position information and/or steering commands from onboard navigation equipment.

Note: Autoland and coupled approaches are flown in VFR and IFR. It is common for carriers to require their crews to fly coupled approaches and autoland approaches (if certified) when the weather conditions are less than approximately 4,000 RVR. (See COUPLED APPROACH.)

AUTOMATED INFORMATION TRANSFER. A precoordinated process, specifically defined in facility directives, during which a transfer of altitude control and/or radar identification is accomplished without verbal coordination between controllers using information communicated in a full data block.

- AUTOMATED MUTUAL-ASSISTANCE VESSEL RESCUE SYSTEM. A facility which can deliver, in a matter of minutes, a surface picture (SURPIC) of vessels in the area of a potential or actual search and rescue incident, including their predicted positions and their characteristics. (See FAAO JO 7110.65, Para 10-6-4, INFLIGHT CONTINGENCIES.)
- AUTOMATED PROBLEM DETECTION (APD). An Automation Processing capability that compares trajectories in order to predict conflicts.

AUTOMATED PROBLEM DETECTION BOUNDARY (APB). The adapted distance beyond a facilities boundary defining the airspace within which URET performs conflict detection. (See USER REQUEST EVALUATION TOOL.)

- AUTOMATED PROBLEM DETECTION INHIB-ITED AREA (APDIA). Airspace surrounding a terminal area within which APD is inhibited for all flights within that airspace.
- AUTOMATED RADAR TERMINAL SYSTEMS (ARTS). A generic term for several tracking systems included in the Terminal Automation Systems (TAS). ARTS plus a suffix roman numeral denotes a major modification to that system.
 - a. ARTS IIIA. The Radar Tracking and Beacon Tracking Level (RT&BTL) of the modular, programmable automated radar terminal system. ARTS IIIA detects, tracks, and predicts primary as well as secondary radar-derived aircraft targets. This more sophisticated computer-driven system upgrades the existing ARTS III system by

providing improved tracking, continuous data recording, and fail-soft capabilities.

- b. Common ARTS. Includes ARTS IIE, ARTS IIIE; and ARTS IIIE with ACD (see DTAS) which combines functionalities of the previous ARTS systems.
- c. Programmable Indicator Data Processor (PIDP). The PIDP is a modification to the AN/TPX-42 interrogator system currently installed in fixed RAPCONs. The PIDP detects, tracks, and predicts secondary radar aircraft targets. These are displayed by means of computer-generated symbols and alphanumeric characters depicting flight identification, aircraft altitude, ground speed, and flight plan data. Although primary radar targets are not tracked, they are displayed coincident with the secondary radar targets as well as with the other symbols and alphanumerics. The system has the capability of interfacing with ARTCCs.
- AUTOMATED UNICOM. Provides completely automated weather, radio check capability and airport advisory information on an Automated UNICOM system. These systems offer a variety of features, typically selectable by microphone clicks, on the UNICOM frequency. Availability will be published in the Airport/Facility Directory and approach charts.
- AUTOMATED WEATHER SYSTEM. Any of the automated weather sensor platforms that collect weather data at airports and disseminate the weather information via radio and/or landline. The systems currently consist of the Automated Surface Observing System (ASOS), Automated Weather Sensor System (AWSS) and Automated Weather Observation System (AWOS).
- AUTOMATIC ALTITUDE REPORT. (See ALTI-TUDE READOUT.)
- AUTOMATIC ALTITUDE REPORTING. That function of a transponder which responds to Mode C interrogations by transmitting the aircraft's altitude in 100-foot increments.
- AUTOMATIC CARRIER LANDING SYSTEM. U.S. Navy final approach equipment consisting of precision tracking radar coupled to a computer data link to provide continuous information to the aircraft, monitoring capability to the pilot, and a backup approach system.
- AUTOMATIC DEPENDENT SURVEILLANCE (ADS) [ICAO]. A surveillance technique in which aircraft automatically provide, via a data link, data derived from on-board navigation and position

fixing systems, including aircraft identification, four dimensional position and additional data as appropriate.

- AUTOMATIC DEPENDENT SURVEILLANCE– BROADCAST (ADS–B). A surveillance system in which an aircraft or vehicle to be detected is fitted with cooperative equipment in the form of a data link transmitter. The aircraft or vehicle periodically broadcasts its GPS-derived position and other information such as velocity over the data link, which is received by a ground-based transmitter/ receiver (transceiver) for processing and display at an air traffic control facility. (See GLOBAL POSI-TIONING SYSTEM.) (See GROUND-BASED TRANSCEIVER.)
- AUTOMATIC DEPENDENT SURVEILLANCE– CONTRACT (ADS–C). A data link position reporting system, controlled by a ground station, that establishes contracts with an aircraft's avionics that occur automatically whenever specific events occur, or specific time intervals are reached.
- AUTOMATIC DIRECTION FINDER. An aircraft radio navigation system which senses and indicates the direction to a L/MF nondirectional radio beacon (NDB) ground transmitter. Direction is indicated to the pilot as a magnetic bearing or as a relative bearing to the longitudinal axis of the aircraft depending on the type of indicator installed in the aircraft. In certain applications, such as military, ADF operations may be based on airborne and ground transmitters in the VHF/UHF frequency spectrum. (See BEARING.) (See NONDIRECTIONAL BEACON.)
- AUTOMATIC FLIGHT INFORMATION SER-VICE (AFIS) — ALASKA FSS's ONLY. The continuous broadcast of recorded non-control information at airports in Alaska where a FSS provides local airport advisory service. The AFIS broadcast automates the repetitive transmission of essential but routine information such as weather, wind, altimeter, favored runway, breaking action, airport NOTAMs, and other applicable information. The information is continuously broadcast over a discrete VHF radio frequency (usually the ASOS/AWSS/ AWOS frequency.)
- AUTOMATIC TERMINAL INFORMATION SERVICE. The continuous broadcast of recorded noncontrol information in selected terminal areas. Its purpose is to improve controller effectiveness and to relieve frequency congestion by automating the repetitive transmission of essential but routine

information; e.g., "Los Angeles information Alfa. One three zero zero Coordinated Universal Time. Weather, measured ceiling two thousand overcast, visibility three, haze, smoke, temperature seven one, dew point five seven, wind two five zero at five, altimeter two niner niner six. I-L-S Runway Two Five Left approach in use, Runway Two Five Right closed, advise you have Alfa." (See ICAO term AUTOMATIC TERMINAL INFORMATION SERVICE.) (Refer to AIM.)

- AUTOMATIC TERMINAL INFORMATION SERVICE [ICAO]. The provision of current, routine information to arriving and departing aircraft by means of continuous and repetitive broadcasts throughout the day or a specified portion of the day.
- AUTOROTATION. A rotorcraft flight condition in which the lifting rotor is driven entirely by action of the air when the rotorcraft is in motion.
 - a. Autorotative Landing/Touchdown Autorotation. Used by a pilot to indicate that the landing will be made without applying power to the rotor.
 - b. Low Level Autorotation. Commences at an altitude well below the traffic pattern, usually below 100 feet AGL and is used primarily for tactical military training.
 - c. 180 degrees Autorotation. Initiated from a downwind heading and is commenced well inside the normal traffic pattern. "Go around" may not be possible during the latter part of this maneuver.
- AVAILABLE LANDING DISTANCE (ALD). The portion of a runway available for landing and rollout for aircraft cleared for LAHSO. This distance is measured from the landing threshold to the hold. short point.
- AVIATION WEATHER SERVICE. A service provided by the National Weather Service (NWS) and FAA which collects and disseminates pertinent weather information for pilots, aircraft operators, and ATC. Available aviation weather reports and forecasts are displayed at each NWS office and FAA FSS. (See EN ROUTE FLIGHT ADVISORY SERVICE.) (See TRANSCRIBED WEATHER BROADCAST.) (See WEATHER ADVISORY.) (Refer to AIM.)
- AWW. (See SEVERE WEATHER FORECAST ALERTS.)
- AZIMUTH (MLS). A magnetic bearing extending from an MLS navigation facility.
 - *Note:* Azimuth bearings are described as magnetic and are referred to as "azimuth" in radio telephone communications.

B

BACK-TAXI. A term used by air traffic controllers to taxi an aircraft on the runway opposite to the traffic flow. The aircraft may be instructed to back-taxi to the beginning of the runway or at some point before reaching the runway end for the purpose of departure or to exit the runway.

BASE LEG. (See TRAFFIC PATTERN.)

- BEACON. (See AERONAUTICAL BEACON.) (See AIRPORT ROTATING BEACON.) (See AIR-WAY BEACON.) (See MARKER BEACON.) (See NONDIRECTIONAL BEACON.) (See RADAR.)
- BEARING. The horizontal direction to or from any point, usually measured clockwise from true north, magnetic north, or some other reference point through 360 degrees. (See NONDIRECTIONAL BEACON.)
- BELOW MINIMUMS. Weather conditions below the minimums prescribed by regulation for the particular action involved; e.g., landing minimums, takeoff minimums.
- BLAST FENCE. A barrier that is used to divert or dissipate jet or propeller blast.
- BLAST PAD. A surface adjacent to the ends of a runway provided to reduce the erosive effect of jet blast and propeller wash.
- BLIND SPEED. The rate of departure or closing of a target relative to the radar antenna at which cancellation of the primary radar target by moving target indicator (MTI) circuits in the radar equipment causes a reduction or complete loss of signal. (See ICAO term BLIND VELOCITY.)
- BLIND SPOT. An area from which radio transmissions and/or radar echoes cannot be received. The term is also used to describe portions of the airport not visible from the control tower.
- **BLIND TRANSMISSION**. (See TRANSMITTING IN THE BLIND.)
- BLIND VELOCITY [ICAO]. The radial velocity of a moving target such that the target is not seen on primary radars fitted with certain forms of fixed echo suppression.
- BLIND ZONE. (See BLIND SPOT.)
- **BLOCKED**. Phraseology used to indicate that a radio transmission has been distorted or interrupted due to multiple simultaneous radio transmissions.

BOTTOM ALTITUDE. In reference to published altitude restrictions on a STAR or STAR runway transition, the lowest altitude authorized.

BOUNDARY LIGHTS. (See AIRPORT LIGHTING.)

BRAKING ACTION (GOOD, FAIR, POOR, OR NIL). A report of conditions on the airport movement area providing a pilot with a degree/quality of braking that he/she might expect. Braking action is reported in terms of good, fair, poor, or nil. (See RUNWAY CONDITION READING.)

- BRAKING ACTION ADVISORIES. When tower controllers have received runway braking action reports which include the terms "fair," "poor," or "nil," or whenever weather conditions are conducive to deteriorating or rapidly changing runway braking conditions, the tower will include on the ATIS broadcast the statement, "Braking action advisories are in effect" on the ATIS broadcast. During the time braking action advisories are in effect, ATC will issue the latest braking action report for the runway in use to each arriving and departing aircraft. Pilots should be prepared for deteriorating braking conditions and should request current runway condition information if not volunteered by controllers. Pilots should also be prepared to provide a descriptive runway condition report to controllers after landing.
- BREAKOUT. A technique to direct aircraft out of the approach stream. In the context of close parallel operations, a breakout is used to direct threatened aircraft away from a deviating aircraft.

BROADCAST. Transmission of information for which an acknowledgement is not expected. (See ICAO term BROADCAST.)

BROADCAST [ICAO]. A transmission of information relating to air navigation that is not addressed to a specific station or stations.

C

CALCULATED LANDING TIME. A term that may be used in place of tentative or actual calculated landing time, whichever applies.

CALL FOR RELEASE. Wherein the overlying ARTCC requires a terminal facility to initiate verbal coordination to secure ARTCC approval for release of a departure into the en route environment.

- CALL UP. Initial voice contact between a facility and an aircraft, using the identification of the unit being called and the unit initiating the call. (Refer to AIM.)
- CANADIAN MINIMUM NAVIGATION PER-FORMANCE SPECIFICATION AIRSPACE. That portion of Canadian domestic airspace within which MNPS separation may be applied.

CARDINAL ALTITUDES. "Odd" or "Even" thousand-foot altitudes or flight levels; e.g., 5,000, 6,000, 7,000, FL 250, FL 260, FL 270. (See ALTITUDE.) (See FLIGHT LEVEL.)

- CARDINAL FLIGHT LEVELS. (See CARDINAL ALTITUDES.)
- CAT. (See CLEAR-AIR TURBULENCE.)
- CATCH POINT. A fix/waypoint that serves as a transition point from the high altitude waypoint navigation structure to an arrival procedure (STAR) or the low altitude ground-based navigation structure.
- CEILING. The heights above the earth's surface of the lowest layer of clouds or obscuring phenomena that is reported as "broken," "overcast," or "obscuration," and not classified as "thin" or "partial." (See ICAO term CEILING.)
- CEILING [ICAO]. The height above the ground or water of the base of the lowest layer of cloud below 6,000 meters (20,000 feet) covering more than half the sky.
- CENRAP. (See CENTER RADAR ARTS PRESENTATION/PROCESSING.)
- CENRAP–PLUS. (See CENTER RADAR ARTS PRESENTATION/PROCESSING–PLUS.)
- CENTER. (See AIR ROUTE TRAFFIC CONTROL CENTER.)
- CENTER'S AREA. The specified airspace within which an air route traffic control center (ARTCC) provides air traffic control and advisory service. (See AIR ROUTE TRAFFIC CONTROL CENTER.) (Refer to AIM.)
- CENTER RADAR ARTS PRESENTATION/ PROCESSING. A computer program developed to provide a back-up system for airport surveillance radar in the event of a failure or malfunction. The program uses air route traffic control center radar for the processing and presentation of data on the ARTS IIA or IIIA displays.

CENTER RADAR ARTS PRESENTATION/

PROCESSING-PLUS. A computer program developed to provide a back-up system for airport surveillance radar in the event of a terminal secondary radar system failure. The program uses a combination of Air Route Traffic Control Center Radar and terminal airport surveillance radar primary targets displayed simultaneously for the processing and presentation of data on the ARTS IIA or IIIA displays.

- CENTER TRACON AUTOMATION SYSTEM (CTAS). A computerized set of programs designed to aid Air Route Traffic Control Centers and TRA-CONs in the management and control of air traffic.
- CENTER WEATHER ADVISORY. An unscheduled weather advisory issued by Center Weather Service Unit meteorologists for ATC use to alert pilots of existing or anticipated adverse weather conditions within the next 2 hours. A CWA may modify or redefine a SIGMET. (See AWW.) (See AIRMET.) (See CONVECTIVE SIGMET.) (See SIGMET.) (Refer to AIM.)
- CENTRAL EAST PACIFIC. An organized route system between the U.S. West Coast and Hawaii.
- CEP. (See CENTRAL EAST PACIFIC.)
- CERAP. (See COMBINED CENTER-RAPCON.)
- CERTIFIED TOWER RADAR DISPLAY (CTRD). A FAA radar display certified for use in the NAS.
- CFR. (See CALL FOR RELEASE.)
- CHAFF. Thin, narrow metallic reflectors of various lengths and frequency responses, used to reflect radar energy. These reflectors when dropped from aircraft and allowed to drift downward result in large targets on the radar display.
- CHARTED VFR FLYWAYS. Charted VFR Flyways are flight paths recommended for use to bypass areas heavily traversed by large turbine-powered aircraft. Pilot compliance with recommended flyways and associated altitudes is strictly voluntary. VFR Flyway Planning charts are published on the back of existing VFR Terminal Area charts.

CHARTED VISUAL FLIGHT PROCEDURE APPROACH. An approach conducted while operating on an instrument flight rules (IFR) flight plan which authorizes the pilot of an aircraft to proceed visually and clear of clouds to the airport via visual landmarks and other information depicted on a charted visual flight procedure. This approach must be authorized and under the control of the appropriate air traffic control facility. Weather minimums required are depicted on the chart. CHASE. An aircraft flown in proximity to another aircraft normally to observe its performance during training or testing.

CHASE AIRCRAFT. (See CHASE.)

- CIRCLE-TO-LAND MANEUVER. A maneuver initiated by the pilot to align the aircraft with a runway for landing when a straight-in landing from an instrument approach is not possible or is not desirable. At tower controlled airports, this maneuver is made only after ATC authorization has been obtained and the pilot has established required visual reference to the airport. (See CIRCLE TO RUNWAY.) (See LANDING MINIMUMS.) (Refer to AIM.)
- *CIRCLE TO RUNWAY (RUNWAY NUMBER).* Used by ATC to inform the pilot that he/she must circle to land because the runway in use is other than the runway aligned with the instrument approach procedure. When the direction of the circling maneuver in relation to the airport/runway is required, the controller will state the direction (eight cardinal compass points) and specify a left or right downwind or base leg as appropriate; e.g., "Cleared VOR Runway Three Six Approach circle to Runway Two Two," or "Circle northwest of the airport for a right downwind to Runway Two Two." (See CIRCLE-TO-LAND MANEUVER.) (See LAND-ING MINIMUMS.) (Refer to AIM.)
- CIRCLING APPROACH. (See CIRCLE-TO-LAND MANEUVER.)
- CIRCLING MANEUVER. (See CIRCLE-TO-LAND MANEUVER.)
- CIRCLING MINIMA. (See LANDING MINIMUMS.)
- CLASS A AIRSPACE. (See CONTROLLED AIRSPACE.)
- CLASS B AIRSPACE. (See CONTROLLED AIRSPACE.)
- CLASS C AIRSPACE. (See CONTROLLED AIRSPACE.)
- CLASS D AIRSPACE.
 - (See CONTROLLED AIRSPACE.)
- CLASS E AIRSPACE.
 - (See CONTROLLED AIRSPACE.)
- CLASS G AIRSPACE. That airspace not designated as Class A, B, C, D or E.

CLEAR AIR TURBULENCE (CAT). Turbulence encountered in air where no clouds are present. This term is commonly applied to high-level turbulence associated with wind shear. CAT is often encountered in the vicinity of the jet stream. (See WIND SHEAR.) (See JET STREAM.)

CLEAR OF THE RUNWAY.

- a. Taxiing aircraft, which is approaching a runway, is clear of the runway when all parts of the aircraft are held short of the applicable runway holding position marking.
- b. A pilot or controller may consider an aircraft, which is exiting or crossing a runway, to be clear of the runway when all parts of the aircraft are beyond the runway edge and there are no restrictions to its continued movement beyond the applicable runway holding position marking.
- c. Pilots and controllers shall exercise good judgement to ensure that adequate separation exists between all aircraft on runways and taxiways at airports with inadequate runway edge lines or holding position markings.

CLEARANCE. (See AIR TRAFFIC CLEARANCE.)

- CLEARANCE LIMIT. The fix, point, or location to which an aircraft is cleared when issued an air traffic clearance. (See ICAO term CLEARANCE LIMIT.)
- CLEARANCE LIMIT [ICAO]. The point to which an aircraft is granted an air traffic control clearance.
- CLEARANCE VOID IF NOT OFF BY (TIME). Used by ATC to advise an aircraft that the departure clearance is automatically canceled if takeoff is not made prior to a specified time. The pilot must obtain a new clearance or cancel his/her IFR flight plan if not off by the specified time. (See ICAO term CLEARANCE VOID TIME.)
- CLEARANCE VOID TIME [ICAO]. A time specified by an air traffic control unit at which a clearance ceases to be valid unless the aircraft concerned has already taken action to comply therewith.
- *CLEARED APPROACH*. ATC authorization for an aircraft to execute any standard or special instrument approach procedure for that airport. Normally, an aircraft will be cleared for a specific instrument approach procedure. (See CLEARED (Type of) APPROACH.) (See INSTRUMENT APPROACH PROCEDURE.) (Refer to 14 CFR Part 91.) (Refer to AIM.)

- CLEARED (Type of) APPROACH. ATC authorization for an aircraft to execute a specific instrument approach procedure to an airport; e.g., "Cleared ILS Runway Three Six Approach." (See APPROACH CLEARANCE.) (See INSTRU-MENT APPROACH PROCEDURE.) (Refer to 14 CFR Part 91.) (Refer to AIM.)
- *CLEARED AS FILED.* Means the aircraft is cleared to proceed in accordance with the route of flight filed in the flight plan. This clearance does not include the altitude, DP, or DP Transition. (See REQUEST FULL ROUTE CLEARANCE.) (Refer to AIM.)
- CLEARED FOR TAKEOFF. ATC authorization for an aircraft to depart. It is predicated on known traffic and known physical airport conditions.
- *CLEARED FOR THE OPTION*. ATC authorization for an aircraft to make a touch-and-go, low approach, missed approach, stop and go, or full stop landing at the discretion of the pilot. It is normally used in training so that an instructor can evaluate a student's performance under changing situations. (See OPTION APPROACH.) (Refer to AIM.)
- *CLEARED THROUGH*. ATC authorization for an aircraft to make intermediate stops at specified airports without refiling a flight plan while en route to the clearance limit.
- *CLEARED TO LAND*. ATC authorization for an aircraft to land. It is predicated on known traffic and known physical airport conditions.
- CLEARWAY. An area beyond the takeoff runway under the control of airport authorities within which terrain or fixed obstacles may not extend above specified limits. These areas may be required for certain turbine-powered operations and the size and upward slope of the clearway will differ depending on when the aircraft was certificated. (Refer to 14 CFR Part 1.)
- *CLIMB TO VFR*. ATC authorization for an aircraft to climb to VFR conditions within Class B, C, D, and E surface areas when the only weather limitation is restricted visibility. The aircraft must remain clear of clouds while climbing to VFR. (See SPECIAL VFR CONDITIONS.) (Refer to AIM.)
- CLIMB VIA. An abbreviated ATC clearance that requires compliance with the procedure lateral path, associated speed restrictions, and altitude restrictions along the cleared route or procedure.

CLIMBOUT. That portion of flight operation between takeoff and the initial cruising altitude.

- CLOSE PARALLEL RUNWAYS. Two parallel runways whose extended centerlines are separated by less than 4,300 feet, having a Precision Runway Monitoring (PRM) system that permits simultaneous independent ILS approaches.
- CLOSED RUNWAY. A runway that is unusable for aircraft operations. Only the airport management/ military operations office can close a runway.
- CLOSED TRAFFIC. Successive operations involving takeoffs and landings or low approaches where the aircraft does not exit the traffic pattern.
- CLOUD. A cloud is a visible accumulation of minute water droplets and/or ice particles in the atmosphere above the Earth's surface. Cloud differs from ground fog, fog, or ice fog only in that the latter are, by definition, in contact with the Earth's surface.
- CLT. (See CALCULATED LANDING TIME.)
- CLUTTER. In radar operations, clutter refers to the reception and visual display of radar returns caused by precipitation, chaff, terrain, numerous aircraft targets, or other phenomena. Such returns may limit or preclude ATC from providing services based on radar. (See CHAFF.) (See GROUND CLUTTER.) (See PRECIPITATION.) (See TARGET.) (See ICAO term RADAR CLUTTER.)
- CMNPS. (See CANADIAN MINIMUM NAVI-GATION PERFORMANCE SPECIFICATION AIRSPACE.)
- COASTAL FIX. A navigation aid or intersection where an aircraft transitions between the domestic route structure and the oceanic route structure.
- CODES. The number assigned to a particular multiple pulse reply signal transmitted by a transponder. (See DISCRETE CODE.)
- COMBINED CENTER–RAPCON. An air traffic facility which combines the functions of an ARTCC and a radar approach control facility. (See AIR ROUTE TRAFFIC CONTROL CENTER.) (See RADAR APPROACH CONTROL FACILITY.)
- COMMON POINT. A significant point over which two or more aircraft will report passing or have reported passing before proceeding on the same or diverging tracks. To establish/maintain longitudinal separation, a controller may determine a common point not originally in the aircraft's flight plan and then clear the aircraft to fly over the point. (See SIGNIFICANT POINT.)

COMMON PORTION. (See COMMON ROUTE.)

COMMON ROUTE. That segment of a North American Route between the inland navigation facility and the coastal fix.

or

- COMMON ROUTE. Typically the portion of a RNAV STAR between the en route transition end point and the runway transition start point; however, the common route may only consist of a single point that joins the en route and runway transitions.
- COMMON TRAFFIC ADVISORY FREQUENCY (CTAF). A frequency designed for the purpose of carrying out airport advisory practices while operating to or from an airport without an operating control tower. The CTAF may be a UNICOM, Multicom, FSS, or tower frequency and is identified in appropriate aeronautical publications. (Refer to AC 90-42, Traffic Advisory Practices at Airports Without Operating Control Towers.)
- COMPASS LOCATOR. A low power, low or medium frequency (L/MF) radio beacon installed at the site of the outer or middle marker of an instrument landing system (ILS). It can be used for navigation at distances of approximately 15 miles or as authorized in the approach procedure.
 - a. Outer Compass Locator (LOM). A compass locator installed at the site of the outer marker of an instrument landing system. (See OUTER MARKER.)
 - b. Middle Compass Locator (LMM). A compass locator installed at the site of the middle marker of an instrument landing system. (See MIDDLE MARKER.)

(See ICAO term LOCATOR.)

- COMPASS ROSE. A circle, graduated in degrees, printed on some charts or marked on the ground at an airport. It is used as a reference to either true or magnetic direction.
- COMPLY WITH RESTRICTIONS. An ATC instruction that requires an aircraft being vectored back onto an arrival or departure procedure to comply with all altitude and/or speed restrictions depicted on the procedure. This term may be used in lieu of repeating each remaining restriction that appears on the procedure.
- COMPOSITE FLIGHT PLAN. A flight plan which specifies VFR operation for one portion of flight and IFR for another portion. It is used primarily in military operations. (Refer to AIM.)

- COMPOSITE ROUTE SYSTEM. An organized oceanic route structure, incorporating reduced lateral spacing between routes, in which composite separation is authorized.
- COMPOSITE SEPARATION. A method of separating aircraft in a composite route system where, by management of route and altitude assignments, a combination of half the lateral minimum specified for the area concerned and half the vertical minimum is applied.
- COMPULSORY REPORTING POINTS. Reporting points which must be reported to ATC. They are designated on aeronautical charts by solid triangles or filed in a flight plan as fixes selected to define direct routes. These points are geographical locations which are defined by navigation aids/fixes. Pilots should discontinue position reporting over compulsory reporting points when informed by ATC that their aircraft is in "radar contact."
- CONFIDENCE MANEUVER. A confidence maneuver consists of one or more turns, a climb or descent, or other maneuver to determine if the pilot in command (PIC) is able to receive and comply with ATC instructions.
- CONFLICT ALERT. A function of certain air traffic control automated systems designed to alert radar controllers to existing or pending situations between tracked targets (known IFR or VFR aircraft) that require his/her immediate attention/action. (See MODE C INTRUDER ALERT.)
- CONFLICT RESOLUTION. The resolution of potential conflictions between aircraft that are radar identified and in communication with ATC by ensuring that radar targets do not touch. Pertinent traffic advisories shall be issued when this procedure is applied.

Note: This procedure shall not be provided utilizing mosaic radar systems.

CONFORMANCE. The condition established when an aircraft's actual position is within the conformance region constructed around that aircraft at its position, according to the trajectory associated with the aircraft's Current Plan.

CONFORMANCE REGION. A volume, bounded laterally, vertically, and longitudinally, within which an aircraft must be at a given time in order to be in conformance with the Current Plan Trajectory for that aircraft. At a given time, the conformance region is determined by the simultaneous application of the lateral, vertical, and longitudinal conformance bounds for the aircraft at the position defined by time and aircraft's trajectory.

CONSOLAN. A low frequency, long-distance NAVAID used principally for transoceanic navigations.

CONTACT.

- a. Establish communication with (followed by the name of the facility and, if appropriate, the frequency to be used).
- b. A flight condition wherein the pilot ascertains the attitude of his/her aircraft and navigates by visual reference to the surface.

(See CONTACT APPROACH.)

(See RADAR CONTACT.)

- CONTACT APPROACH. An approach wherein an aircraft on an IFR flight plan, having an air traffic control authorization, operating clear of clouds with at least 1 mile flight visibility and a reasonable expectation of continuing to the destination airport in those conditions, may deviate from the instrument approach procedure and proceed to the destination airport by visual reference to the surface. This approach will only be authorized when requested by the pilot and the reported ground visibility at the destination airport is at least 1 statute mile. (Refer to AIM.)
- CONTAMINATED RUNWAY. A runway is considered contaminated whenever standing water, ice, snow, slush, frost in any form, heavy rubber, or other substances are present. A runway is contaminated with respect to rubber deposits or other frictiondegrading substances when the average friction value for any 500-foot segment of the runway within the ALD fails below the recommended minimum friction level and the average friction value in the adjacent 500-foot segments falls below the maintenance planning friction level.
- CONTERMINOUS U.S. The 48 adjoining States and the District of Columbia.
- CONTINENTAL UNITED STATES. The 49 States located on the continent of North America and the District of Columbia.
- CONTINUE. When used as a control instruction should be followed by another word or words clarifying what is expected of the pilot. Example: "continue taxi", "continue descent", "continue inbound" etc.
- CONTROL AREA [ICAO]. A controlled airspace extending upwards from a specified limit above the earth.

- CONTROL SECTOR. An airspace area of defined horizontal and vertical dimensions for which a controller or group of controllers has air traffic control responsibility, normally within an air route traffic control center or an approach control facility. Sectors are established based on predominant traffic flows, altitude strata, and controller workload. Pilot. communications during operations within a sector are normally maintained on discrete frequencies assigned to the sector. (See DISCRETE FREQUENCY.)
- CONTROL SLASH. A radar beacon slash representing the actual position of the associated aircraft. Normally, the control slash is the one closest to the interrogating radar beacon site. When ARTCC radar is operating in narrowband (digitized) mode, the control slash is converted to a target symbol.
- CONTROLLED AIRSPACE. An airspace of defined dimensions within which air traffic control service is provided to IFR flights and to VFR flights in accordance with the airspace classification.
 - a. Controlled airspace is a generic term that covers Class A, Class B, Class C, Class D, and Class E airspace.
 - b. Controlled airspace is also that airspace within which all aircraft operators are subject to certain pilot qualifications, operating rules, and equipment requirements in 14 CFR Part 91 (for specific operating requirements, please refer to 14 CFR Part 91). For IFR operations in any class of controlled airspace, a pilot must file an IFR flight plan and receive an appropriate ATC clearance. Each Class B, Class C, and Class D airspace area designated for an airport contains at least one primary airport around which the airspace is designated (for specific designations and descriptions of the airspace classes, please refer to 14 CFR Part 71).
 - c. Controlled airspace in the United States is designated as follows:
 - 1. CLASS A. Generally, that airspace from 18,000 feet MSL up to and including FL 600, including the airspace overlying the waters within 12 nautical miles of the coast of the 48 contiguous States and Alaska. Unless otherwise authorized, all persons must operate their aircraft under IFR.
 - 2. CLASS B. Generally, that airspace from the surface to 10,000 feet MSL surrounding the nation's busiest airports in terms of airport operations or passenger enplanements. The configuration of each Class B airspace area is individually tailored and consists of a surface

area and two or more layers (some Class B airspaces areas resemble upside-down wedding cakes), and is designed to contain all published instrument procedures once an aircraft enters the airspace. An ATC clearance is required for all aircraft to operate in the area, and all aircraft that are so cleared receive separation services within the airspace. The cloud clearance requirement for VFR operations is "clear of clouds."

- 3. CLASS C. Generally, that airspace from the surface to 4,000 feet above the airport elevation (charted in MSL) surrounding those airports that have an operational control tower, are serviced by a radar approach control, and that have a certain number of IFR operations or passenger enplanements. Although the configuration of each Class C area is individually tailored, the airspace usually consists of a surface area with a 5 nautical mile (NM) radius, a circle with a 10NM radius that extends no lower than 1,200 feet up to 4,000 feet above the airport elevation and an outer area that is not charted. Each person must establish two-way radio communications with the ATC facility providing air traffic services prior to entering the airspace and thereafter maintain those communications while within the airspace. VFR aircraft are only separated from IFR aircraft within the airspace. (See OUTER AREA.)
- 4. CLASS D. Generally, that airspace from the surface to 2,500 feet above the airport elevation (charted in MSL) surrounding those airports that have an operational control tower. The configuration of each Class D airspace area is individually tailored and when instrument procedures are published, the airspace will normally be designed to contain the procedures. Arrival extensions for instrument approach procedures may be Class D or Class E airspace. Unless otherwise authorized, each person must establish two-way radio communications with the ATC facility providing air traffic services prior to entering the airspace and thereafter maintain those communications while in the airspace. No separation services are provided to VFR aircraft.
- 5. CLASS E. Generally, if the airspace is not Class A, Class B, Class C, or Class D, and it is controlled airspace, it is Class E airspace. Class E airspace extends upward from either the surface or a designated altitude to the overlying or adjacent controlled airspace. When designated as a

surface area, the airspace will be configured to contain all instrument procedures. Also in this class are Federal airways, airspace beginning at either 700 or 1,200 feet AGL used to transition to/from the terminal or en route environment, en route domestic, and offshore airspace areas designated below 18,000 feet MSL. Unless designated at a lower altitude, Class E airspace begins at 14,500 MSL over the United States, including that airspace overlying the waters within 12 nautical miles of the coast of the 48 contiguous States and Alaska, up to, but not including 18,000 feet MSL, and the airspace above FL 600.

CONTROLLED AIRSPACE [ICAO]. An airspace of defined dimensions within which air traffic control service is provided to IFR flights and to VFR flights in accordance with the airspace classification.

Note: Controlled airspace is a generic term which covers ATS airspace Classes A, B, C, D, and E.

- CONTROLLED TIME OF ARRIVAL. Arrival time assigned during a Traffic Management Program. This time may be modified due to adjustments or user options.
- CONTROLLER. (See AIR TRAFFIC CONTROL SPECIALIST.)
- CONTROLLER [ICAO]. A person authorized to provide air traffic control services.
- CONTROLLER PILOT DATA LINK COMMUNI-CATIONS (CPDLC). A two-way digital communications system that conveys textual air traffic control messages between controllers and pilots using ground or satellite-based radio relay stations.

CONVECTIVE SIGMET. A weather advisory concerning convective weather significant to the safety of all aircraft. Convective SIGMETs are issued for tornadoes, lines of thunderstorms, embedded thunderstorms of any intensity level, areas of thunderstorms greater than or equal to VIP level 4 with an area coverage of 4/10 (40%) or more, and hail 3/4 inch or greater. (See AIRMET.) (See AWW.) (See CWA.) (See SIGMET.) (Refer to AIM.)

CONVECTIVE SIGNIFICANT METEOROLOGI-CAL INFORMATION. (See CONVECTIVE SIGMET.)

COORDINATES. The intersection of lines of reference, usually expressed in degrees/minutes/seconds of latitude and longitude, used to determine position or location. COORDINATION FIX. The fix in relation to which facilities will handoff, transfer control of an aircraft, or coordinate flight progress data. For terminal facilities, it may also serve as a clearance for arriving aircraft.

COPTER. (See HELICOPTER.)

CORRECTION. An error has been made in the transmission and the correct version follows.

COUPLED APPROACH. A coupled approach is an instrument approach performed by the aircraft autopilot which is receiving position information and/or steering commands from onboard navigation equipment. In general, coupled nonprecision approaches must be discontinued and flown manually at altitudes lower than 50 feet below the minimum descent altitude, and coupled precision approaches must be flown manually below 50 feet AGL.

Note: Coupled and autoland approaches are flown in VFR and IFR. It is common for carriers to require their crews to fly coupled approaches and autoland approaches (if certified) when the weather conditions are less than approximately 4,000 RVR. (See AUTOLAND APPROACH.)

COURSE.

- a. The intended direction of flight in the horizontal plane measured in degrees from north.
- b. The ILS localizer signal pattern usually specified as the front course or the back course.
- c. The intended track along a straight, curved, or segmented MLS path.

(See BEARING.) (See INSTRUMENT LAND-ING SYSTEM.) (See MICROWAVE LANDING SYSTEM.) (See RADIAL.)

- CPDLC. (See CONTROLLER PILOT DATA LINK COMMUNICATONS.)
- CPL [ICAO]. (See ICAO term CURRENT FLIGHT PLAN.)
- CRITICAL ENGINE. The engine which, upon failure, would most adversely affect the performance or handling qualities of an aircraft.

CROSS (FIX) AT (ALTITUDE). Used by ATC when a specific altitude restriction at a specified fix is required.

CROSS (FIX) AT OR ABOVE (ALTITUDE). Used by ATC when an altitude restriction at a specified fix is required. It does not prohibit the aircraft from crossing the fix at a higher altitude than specified; however, the higher altitude may not be one that will violate a succeeding altitude restriction or altitude assignment. (See ALTITUDE RESTRICTION.) (Refer to AIM.)

CROSS (FIX) AT OR BELOW (ALTITUDE). Used by ATC when a maximum crossing altitude at a specific fix is required. It does not prohibit the aircraft from crossing the fix at a lower altitude; however, it must be at or above the minimum IFR altitude. (See ALTITUDE RESTRICTION.) (See MINIMUM IFR ALTITUDES.) (Refer to 14 CFR Part 91.)

CROSSWIND.

- a. When used concerning the traffic pattern, the word means "crosswind leg."
- (See TRAFFIC PATTERN.)
- b. When used concerning wind conditions, the word means a wind not parallel to the runway or the path of an aircraft.
- (See CROSSWIND COMPONENT.)
- CROSSWIND COMPONENT. The wind component measured in knots at 90 degrees to the longitudinal axis of the runway.
- *CRUISE.* Used in an ATC clearance to authorize a pilot to conduct flight at any altitude from the minimum IFR altitude up to and including the altitude specified in the clearance. The pilot may level off at any intermediate altitude within this block of airspace. Climb/descent within the block is to be made at the discretion of the pilot. However, once the pilot starts descent and verbally reports leaving an altitude in the block, he/she may not return to that altitude without additional ATC clearance. Further, it is approval for the pilot to proceed to and make an approach at destination airport and can be used in conjunction with:
 - a. An airport clearance limit at locations with a standard/special instrument approach procedure. The CFRs require that if an instrument letdown to an airport is necessary, the pilot shall make the letdown in accordance with a standard/special instrument approach procedure for that airport, or
 - b. An airport clearance limit at locations that are within/below/outside controlled airspace and without a standard/special instrument approach procedure. Such a clearance is NOT AUTHO-RIZATION for the pilot to descend under IFR conditions below the applicable minimum IFR altitude nor does it imply that ATC is exercising control over aircraft in Class G airspace; however, it provides a means for the aircraft to proceed to destination airport, descend, and land in

accordance with applicable CFRs governing VFR flight operations. Also, this provides search and rescue protection until such time as the IFR flight plan is closed.

(See INSTRUMENT APPROACH PROCEDURE.)

- CRUISE CLIMB. A climb technique employed by aircraft, usually at a constant power setting, resulting in an increase of altitude as the aircraft weight decreases.
- CRUISING ALTITUDE. An altitude or flight level maintained during en route level flight. This is a constant altitude and should not be confused with a cruise clearance. (See ALTITUDE.) (See ICAO term CRUISING LEVEL.)

CRUISING LEVEL. (See CRUISING ALTITUDE.)

- CRUISING LEVEL [ICAO]. A level maintained during a significant portion of a flight.
- CT MESSAGE. An EDCT time generated by the ATCSCC to regulate traffic at arrival airports. Normally, a CT message is automatically transferred from the traffic management system computer to the NAS en route computer and appears as an EDCT. In the event of a communication failure between the traffic management system computer and the NAS, the CT message can be manually entered by the TMC at the en route facility.
- CTA. (See CONTROLLED TIME OF ARRIVAL.) (See ICAO term CONTROL AREA.)
- CTAF. (See COMMON TRAFFIC ADVISORY FREQUENCY.)

CTAS. (See CENTER TRACON AUTOMATION SYSTEM.)

- CTRD. (See CERTIFIED TOWER RADAR DISPLAY.)
- CURRENT FLIGHT PLAN [ICAO]. The flight plan, including changes, if any, brought about by subsequent clearances.
- CURRENT PLAN. The ATC clearance the aircraft has received and is expected to fly.
- CVFP APPROACH. (See CHARTED VISUAL FLIGHT PROCEDURE APPROACH.)
- CWA. (See CENTER WEATHER ADVISORY and WEATHER ADVISORY.)

D

- D–ATIS. (See DIGITAL–AUTOMATIC TERMI-NAL INFORMATION SERVICE.)
- DA [ICAO]. (See ICAO Term DECISION ALTI-TUDE/DECISION HEIGHT.)
- DAIR. (See DIRECT ALTITUDE AND IDENTITY READOUT.)
- DANGER AREA [ICAO]. An airspace of defined dimensions within which activities dangerous to the flight of aircraft may exist at specified times.

Note: The term "Danger Area" is not used in reference to areas within the United States or any of its possessions or territories.

DAS. (See DELAY ASSIGNMENT.)

DATA BLOCK. (See ALPHANUMERIC DISPLAY.)

- DEAD RECKONING. Dead reckoning, as applied to flying, is the navigation of an airplane solely by means of computations based on airspeed, course, heading, wind direction, and speed, groundspeed, and elapsed time.
- DECISION ALTITUDE/DECISION HEIGHT [ICAO]. A specified altitude or height (A/H) in the precision approach at which a missed approach must be initiated if the required visual reference to continue the approach has not been established.
 - *Note 1:* Decision altitude [DA] is referenced to mean sea level [MSL] and decision height [DH] is referenced to the threshold elevation.
 - *Note 2:* The required visual reference means that section of the visual aids or of the approach area which should have been in view for sufficient time for the pilot to have made an assessment of the aircraft position and rate of change of position, in relation to the desired flight path.
- DECISION HEIGHT. With respect to the operation of aircraft, means the height at which a decision must be made during an ILS, MLS, or PAR instrument approach to either continue the approach or to execute a missed approach. (See ICAO term DECI-SION ALTITUDE/DECISION HEIGHT.)
- DECODER. The device used to decipher signals received from ATCRBS transponders to effect their display as select codes. (See CODES.) (See RADAR.)
- DEFENSE AREA. Any airspace of the contiguous United States that is not an ADIZ in which the control of aircraft is required for reasons of national security.

- DEFENSE VISUAL FLIGHT RULES. Rules applicable to flights within an ADIZ conducted under the visual flight rules in 14 CFR Part 91. (See AIR DEFENSE IDENTIFICATION ZONE.) (Refer to 14 CFR Part 91.) (Refer to 14 CFR Part 99.)
- DELAY ASSIGNMENT (DAS). Delays are distributed to aircraft based on the traffic management program parameters. The delay assignment is calculated in 15-minute increments and appears as a table in Traffic Flow Management System (TFMS).
- DELAY INDEFINITE (REASON IF KNOWN)
- EXPECT FURTHER CLEARANCE (TIME). Used by ATC to inform a pilot when an accurate estimate of the delay time and the reason for the delay cannot immediately be determined; e.g., a disabled aircraft on the runway, terminal or center area saturation, weather below landing minimums, etc. (See EXPECT FURTHER CLEARANCE (TIME).)
- DELAY TIME. The amount of time that the arrival must lose to cross the meter fix at the assigned meter fix time. This is the difference between ACLT and VTA.
- DEPARTURE CENTER. The ARTCC having jurisdiction for the airspace that generates a flight to the impacted airport.
- DEPARTURE CONTROL. A function of an approach control facility providing air traffic control service for departing IFR and, under certain conditions, VFR aircraft. (See APPROACH CONTROL FACILITY.) (Refer to AIM.)
- DEPARTURE SEQUENCING PROGRAM. A program designed to assist in achieving a specified interval over a common point for departures.
- DEPARTURE TIME. The time an aircraft becomes airborne.
- DESCEND VIA. An abbreviated ATC clearance that requires compliance with a published procedure lateral path and associated speed restrictions and provides a pilot-discretion descent to comply with published altitude restrictions.
- DESCENT SPEED ADJUSTMENTS. Speed deceleration calculations made to determine an accurate VTA. These calculations start at the transition point and use arrival speed segments to the vertex.

DESIRED COURSE.

- a. True. A predetermined desired course direction to be followed (measured in degrees from true north).
- b. Magnetic. A predetermined desired course direction to be followed (measured in degrees from local magnetic north).

- DESIRED TRACK. The planned or intended track between two waypoints. It is measured in degrees from either magnetic or true north. The instantaneous angle may change from point to point along the great circle track between waypoints.
- DETRESFA (DISTRESS PHASE) [ICAO]. The code word used to designate an emergency phase wherein there is reasonable certainty that an aircraft and its occupants are threatened by grave and imminent danger or require immediate assistance.

DEVIATIONS.

- a. A departure from a current clearance, such as an off course maneuver to avoid weather or turbulence.
- b. Where specifically authorized in the CFRs and requested by the pilot, ATC may permit pilots to deviate from certain regulations.
- DH. (See DECISION HEIGHT.)
- DH [ICAO]. (See ICAO Term DECISION ALTI-TUDE/DECISION HEIGHT.)
- DIGITAL–AUTOMATIC TERMINAL INFORMA-TION SERVICE (D–ATIS). The service provides text messages to aircraft, airlines, and other users outside the standard reception range of conventional ATIS via landline and data link communications to the cockpit. Also, the service provides a computersynthesized voice message that can be transmitted to all aircraft within range of existing transmitters. The Terminal Data Link System (TDLS) D–ATIS application uses weather inputs from local automated weather sources or manually entered meteorological data together with preprogrammed menus to provide standard information to users. Airports with D–ATIS capability are listed in the Airport/Facility Directory.
- DIGITAL TARGET. A computer-generated symbol representing an aircraft's position, based on a primary return or radar beacon reply, shown on a digital display.
- DIGITAL TERMINAL AUTOMATION SYSTEM (DTAS). A system where digital radar and beacon data is presented on digital displays and the operational program monitors the system performance on a real-time basis.
- DIGITIZED TARGET. A computer-generated indication shown on an analog radar display resulting from a primary radar return or a radar beacon reply.
- *DIRECT*. Straight line flight between two navigational aids, fixes, points, or any combination thereof. When used by pilots in describing off-airway routes,

points defining direct route segments become compulsory reporting points unless the aircraft is under radar contact.

- DIRECT ALTITUDE AND IDENTITY READ-OUT. The DAIR System is a modification to the AN/TPX-42 Interrogator System. The Navy has two adaptations of the DAIR System-Carrier Air Traffic Control Direct Altitude and Identification Readout System for Aircraft Carriers and Radar Air Traffic Control Facility Direct Altitude and Identity Readout System for land-based terminal operations. The DAIR detects, tracks, and predicts secondary radar aircraft targets. Targets are displayed by means of computer-generated symbols and alphanumeric characters depicting flight identification, altitude, ground speed, and flight plan data. The DAIR System is capable of interfacing with ARTCCs.
- DIRECTLY BEHIND. An aircraft is considered to be operating directly behind when it is following the actual flight path of the lead aircraft over the surface of the earth except when applying wake turbulence separation criteria.
- DISCRETE BEACON CODE. (See DISCRETE CODE.)
- DISCRETE CODE. As used in the Air Traffic Control Radar Beacon System (ATCRBS), any one of the 4096 selectable Mode 3/A aircraft transponder codes except those ending in zero zero; e.g., discrete codes: 0010, 1201, 2317, 7777; nondiscrete codes: 0100, 1200, 7700. Nondiscrete codes are normally reserved for radar facilities that are not equipped with discrete decoding capability and for other purposes such as emergencies (7700), VFR aircraft (1200), etc. (See RADAR.) (Refer to AIM.)
- DISCRETE FREQUENCY. A separate radio frequency for use in direct pilot-controller communications in air traffic control which reduces frequency congestion by controlling the number of aircraft operating on a particular frequency at one time. Discrete frequencies are normally designated for each control sector in en route/terminal ATC facilities. Discrete frequencies are listed in the Airport/Facility Directory and the DOD FLIP IFR En Route Supplement. (See CONTROL SECTOR.)
- DISPLACED THRESHOLD. A threshold that is located at a point on the runway other than the designated beginning of the runway. (See THRESH-OLD.) (Refer to AIM.)

DISTANCE MEASURING EQUIPMENT. Equipment (airborne and ground) used to measure, in nautical miles, the slant range distance of an aircraft from the DME navigational aid. (See MICRO-WAVE LANDING SYSTEM.) (See TACAN.) (See VORTAC.)

DISTRESS. A condition of being threatened by serious and/or imminent danger and of requiring immediate assistance.

DIVE BRAKES. (See SPEED BRAKES.)

- DIVERSE VECTOR AREA. In a radar environment, that area in which a prescribed departure route is not required as the only suitable route to avoid obstacles. The area in which random radar vectors below the MVA/MIA, established in accordance with the TERPS criteria for diverse departures, obstacles and terrain avoidance, may be issued to departing aircraft.
- DIVERSION (DVRSN). Flights that are required to land at other than their original destination for reasons beyond the control of the pilot/company, e.g. periods of significant weather.
- DME. (See DISTANCE MEASURING EQUIPMENT.)

DME FIX. A geographical position determined by reference to a navigational aid which provides distance and azimuth information. It is defined by a specific distance in nautical miles and a radial, azimuth, or course (i.e., localizer) in degrees magnetic from that aid. (See DISTANCE MEASURING EQUIP-MENT.) (See FIX.) (See MICROWAVE LAND-ING SYSTEM.)

- DME SEPARATION. Spacing of aircraft in terms of distances (nautical miles) determined by reference to distance measuring equipment (DME). (See DIS-TANCE MEASURING EQUIPMENT.)
- DOD FLIP. Department of Defense Flight Information Publications used for flight planning, en route, and terminal operations. FLIP is produced by the National Geospatial-Intelligence Agency (NGA) for world-wide use. United States Government Flight Information Publications (en route charts and instrument approach procedure charts) are incorporated in DOD FLIP for use in the National Airspace System (NAS).

- DOMESTIC AIRSPACE. Airspace which overlies the continental land mass of the United States plus Hawaii and U.S. possessions. Domestic airspace extends to 12 miles offshore.
- DOWNBURST. A strong downdraft which induces an outburst of damaging winds on or near the ground. Damaging winds, either straight or curved, are highly divergent. The sizes of downbursts vary from 1/2 mile or less to more than 10 miles. An intense downburst often causes widespread damage. Damaging winds, lasting 5 to 30 minutes, could reach speeds as high as 120 knots.

DOWNWIND LEG. (See TRAFFIC PATTERN.)

DP. (See INSTRUMENT DEPARTURE PROCEDURE.)

- DRAG CHUTE. A parachute device installed on certain aircraft which is deployed on landing roll to assist in deceleration of the aircraft.
- DSP. (See DEPARTURE SEQUENCING PROGRAM.)
- DT. (See DELAY TIME.)
- DTAS. (See DIGITAL TERMINAL AUTOMA-TION SYSTEM.)
- DUE REGARD. A phase of flight wherein an aircraft commander of a State-operated aircraft assumes responsibility to separate his/her aircraft from all other aircraft. (See also FAAO JO 7110.65, Para 1-2-1, WORD MEANINGS.)
- DUTY RUNWAY. (See RUNWAY IN USE/ACTIVE RUNWAY/DUTY RUNWAY.)
- DVA. (See DIVERSE VECTOR AREA.)
- DVFR. (See DEFENSE VISUAL FLIGHT RULES.)
- DVFR FLIGHT PLAN. A flight plan filed for a VFR aircraft which intends to operate in airspace within which the ready identification, location, and control of aircraft are required in the interest of national security.

DVRSN. (See DIVERSION.)

- DYNAMIC. Continuous review, evaluation, and change to meet demands.
- DYNAMIC RESTRICTIONS. Those restrictions imposed by the local facility on an "as needed" basis to manage unpredictable fluctuations in traffic demands.

E

- EAS. (See EN ROUTE AUTOMATION SYSTEM.)
- EDCT. (See EXPECT DEPARTURE CLEARANCE TIME.)
- EFC. (See EXPECT FURTHER CLEARANCE (TIME).)
- ELT. (See EMERGENCY LOCATOR TRANSMITTER.)
- EMERGENCY. A distress or an urgency condition.
- EMERGENCY LOCATOR TRANSMITTER. A radio transmitter attached to the aircraft structure which operates from its own power source on 121.5 MHz and 243.0 MHz. It aids in locating downed aircraft by radiating a downward sweeping audio tone, 2–4 times per second. It is designed to function without human action after an accident. (Refer to 14 CFR Part 91.) (Refer to AIM.)
- E-MSAW. (See EN ROUTE MINIMUM SAFE ALTITUDE WARNING.)
- EN ROUTE AIR TRAFFIC CONTROL SER-VICES. Air traffic control service provided aircraft on IFR flight plans, generally by centers, when these aircraft are operating between departure and destination terminal areas. When equipment, capabilities, and controller workload permit, certain advisory/assistance services may be provided to VFR aircraft. (See AIR ROUTE TRAFFIC CONTROL CENTER.) (Refer to AIM.)
- EN ROUTE AUTOMATION SYSTEM (EAS). The complex integrated environment consisting of situation display systems, surveillance systems and flight data processing, remote devices, decision support tools, and the related communications equipment that form the heart of the automated IFR air traffic control system. It interfaces with automated terminal systems and is used in the control of en route IFR aircraft. (Refer to AIM.)
- EN ROUTE CHARTS. (See AERONAUTICAL CHART.)
- EN ROUTE DESCENT. Descent from the en route cruising altitude which takes place along the route of flight.
- EN ROUTE FLIGHT ADVISORY SERVICE. A service specifically designed to provide, upon pilot request, timely weather information pertinent to his/her type of flight, intended route of flight, and altitude. The FSS's providing this service are listed in the Airport/Facility Directory. (See FLIGHT WATCH.) (Refer to AIM.)

- EN ROUTE HIGH ALTITUDE CHARTS. (See AERONAUTICAL CHART.)
- EN ROUTE LOW ALTITUDE CHARTS. (See AERONAUTICAL CHART.)
- EN ROUTE MINIMUM SAFE ALTITUDE WARNING. A function of the EAS that aids the controller by providing an alert when a tracked aircraft is below or predicted by the computer to go below a predetermined minimum IFR altitude (MIA).
- EN ROUTE SPACING PROGRAM (ESP). A program designed to assist the exit sector in achieving the required in-trail spacing.
- EN ROUTE TRANSITION.
 - a. Conventional STARs/SIDs. The portion of a SID/STAR that connects to one or more en route airway/jet route.
 - b. RNAV STARs/SIDs. The portion of a STAR preceding the common route or point, or for a SID the portion following, that is coded for a specific en route fix, airway or jet route.
- ESP. (See EN ROUTE SPACING PROGRAM.)
- ESTABLISHED. To be stable or fixed on a route, route segment, altitude, heading, etc.
- ESTIMATED ELAPSED TIME [ICAO]. The estimated time required to proceed from one significant point to another. (See ICAO Term TOTAL ESTI-MATED ELAPSED TIME.)
- ESTIMATED OFF-BLOCK TIME [ICAO]. The estimated time at which the aircraft will commence movement associated with departure.
- ESTIMATED POSITION ERROR (EPE). (See REQUIRED NAVIGATION PERFORMANCE.)
- ESTIMATED TIME OF ARRIVAL. The time the flight is estimated to arrive at the gate (scheduled operators) or the actual runway on times for non-scheduled operators.
- ESTIMATED TIME EN ROUTE. The estimated flying time from departure point to destination (lift-off to touchdown).
- ETA. (See ESTIMATED TIME OF ARRIVAL.)
- ETE. (See ESTIMATED TIME EN ROUTE.)
- *EXECUTE MISSED APPROACH.* Instructions issued to a pilot making an instrument approach which means continue inbound to the missed approach point and execute the missed approach procedure as described on the Instrument Approach Procedure Chart or as previously assigned by ATC. The pilot may climb immediately to the altitude

specified in the missed approach procedure upon making a missed approach. No turns should be initiated prior to reaching the missed approach point. When conducting an ASR or PAR approach, execute the assigned missed approach procedure immediately upon receiving instructions to "execute missed approach." (Refer to AIM.)

- *EXPECT (ALTITUDE) AT (TIME) or (FIX).* Used under certain conditions to provide a pilot with an altitude to be used in the event of two-way communications failure. It also provides altitude information to assist the pilot in planning. (Refer to AIM.)
- EXPECT DEPARTURE CLEARANCE TIME (EDCT). The runway release time assigned to an aircraft in a traffic management program and shown on the flight progress strip as an EDCT. (See GROUND DELAY PROGRAM.)
- *EXPECT FURTHER CLEARANCE (TIME).* The time a pilot can expect to receive clearance beyond a clearance limit.
- *EXPECT FURTHER CLEARANCE VIA (AIR-WAYS, ROUTES OR FIXES).* Used to inform a pilot of the routing he/she can expect if any part of the route beyond a short range clearance limit differs from that filed.
- *EXPEDITE.* Used by ATC when prompt compliance is required to avoid the development of an imminent situation. Expedite climb/descent normally indicates to a pilot that the approximate best rate of climb/ descent should be used without requiring an exceptional change in aircraft handling characteristics.

F

- FAF. (See FINAL APPROACH FIX.)
- FAST FILE. An FSS system whereby a pilot files a flight plan via telephone that is recorded and later transcribed for transmission to the appropriate air traffic facility. (Alaska only.)
- FAWP. Final Approach Waypoint
- FCLT. (See FREEZE CALCULATED LANDING TIME.)
- FEATHERED PROPELLER. A propeller whose blades have been rotated so that the leading and trailing edges are nearly parallel with the aircraft flight path to stop or minimize drag and engine rotation. Normally used to indicate shutdown of a reciprocating or turboprop engine due to malfunction.

- FEDERAL AIRWAYS. (See LOW ALTITUDE AIR-WAY STRUCTURE.)
- FEEDER FIX. The fix depicted on Instrument Approach Procedure Charts which establishes the starting point of the feeder route.
- FEEDER ROUTE. A route depicted on instrument approach procedure charts to designate routes for aircraft to proceed from the en route structure to the initial approach fix (IAF). (See INSTRUMENT APPROACH PROCEDURE.)
- FERRY FLIGHT. A flight for the purpose of:
 - a. Returning an aircraft to base.
 - b. Delivering an aircraft from one location to another.
 - c. Moving an aircraft to and from a maintenance base. Ferry flights, under certain conditions, may be conducted under terms of a special flight permit.
- FIELD ELEVATION. (See AIRPORT ELEVATION.)
- FILED. Normally used in conjunction with flight plans, meaning a flight plan has been submitted to ATC.
- FILED EN ROUTE DELAY. Any of the following preplanned delays at points/areas along the route of flight which require special flight plan filing and handling techniques.
 - a. Terminal Area Delay. A delay within a terminal area for touch-and-go, low approach, or other terminal area activity.
 - b. Special Use Airspace Delay. A delay within a Military Operations Area, Restricted Area, Warning Area, or ATC Assigned Airspace.
 - c. Aerial Refueling Delay. A delay within an Aerial Refueling Track or Anchor.
- FILED FLIGHT PLAN. The flight plan as filed with an ATS unit by the pilot or his/her designated representative without any subsequent changes or clearances.
- FINAL. Commonly used to mean that an aircraft is on the final approach course or is aligned with a landing area. (See FINAL APPROACH COURSE.) (See FINAL APPROACH-IFR.) (See SEG-MENTS OF AN INSTRUMENT APPROACH PROCEDURE.)

- FINAL APPROACH [ICAO]. That part of an instrument approach procedure which commences at the specified final approach fix or point, or where such a fix or point is not specified.
 - a. At the end of the last procedure turn, base turn or inbound turn of a racetrack procedure, if specified; or
 - b. At the point of interception of the last track specified in the approach procedure; and ends at a point in the vicinity of an aerodrome from which: 1. A landing can be made; or
 - 2. A missed approach procedure is initiated.
- FINAL APPROACH COURSE. A bearing/radial/ track of an instrument approach leading to a runway or an extended runway centerline all without regard to distance.
- FINAL APPROACH FIX. The fix from which the final approach (IFR) to an airport is executed and which identifies the beginning of the final approach segment. It is designated on Government charts by the Maltese Cross symbol for nonprecision approaches and the lightning bolt symbol for precision approaches; or when ATC directs a lower-than. published glideslope/path intercept altitude, it is the resultant actual point of the glideslope/path intercept. (See FINAL APPROACH POINT.) (See GLIDESLOPE INTERCEPT ALTITUDE.) (See SEGMENTS OF AN INSTRUMENT APPROACH PROCEDURE.)
- FINAL APPROACH—IFR. The flight path of an aircraft which is inbound to an airport on a final instrument approach course, beginning at the final approach fix or point and extending to the airport or the point where a circle-to-land maneuver or a missed approach is executed. (See FINAL APPROACH COURSE.) (See FINAL APPROACH FIX.) (See FINAL APPROACH POINT.) (See SEGMENTS OF AN INSTRU-MENT APPROACH PROCEDURE.) (See ICAO term FINAL APPROACH.)
- FINAL APPROACH POINT. The point, applicable only to a nonprecision approach with no depicted FAF (such as an on airport VOR), where the aircraft is established inbound on the final approach course from the procedure turn and where the final approach descent may be commenced. The FAP serves as the FAF and identifies the beginning of the final approach segment. (See FINAL APPROACH FIX.) (See SEGMENTS OF AN INSTRUMENT APPROACH PROCEDURE.)

- FINAL APPROACH SEGMENT. (See SEG-MENTS OF AN INSTRUMENT APPROACH PROCEDURE.)
- FINAL APPROACH SEGMENT [ICAO]. That segment of an instrument approach procedure in which alignment and descent for landing are accomplished.
- FINAL CONTROLLER. The controller providing information and final approach guidance during PAR and ASR approaches utilizing radar equipment. (See RADAR APPROACH.)
- FINAL GUARD SERVICE. A value added service provided in conjunction with LAA/RAA only during periods of significant and fast changing weather conditions that may affect landing and takeoff operations.
- FINAL MONITOR AID. A high resolution color display that is equipped with the controller alert system hardware/software which is used in the precision runway monitor (PRM) system. The display includes alert algorithms providing the target predictors, a color change alert when a target penetrates or is predicted to penetrate the no transgression zone (NTZ), a color change alert if the aircraft transponder becomes inoperative, synthesized voice alerts, digital mapping, and like features contained in the PRM system. (See RADAR APPROACH.)
- FINAL MONITOR CONTROLLER. Air Traffic Control Specialist assigned to radar monitor the flight path of aircraft during simultaneous parallel and simultaneous close parallel ILS approach operations. Each runway is assigned a final monitor controller during simultaneous parallel and simultaneous close parallel ILS approaches. Final monitor controllers shall utilize the Precision Runway Monitor (PRM) system during simultaneous close parallel ILS approaches.
- FIR. (See FLIGHT INFORMATION REGION.)
- FIRST TIER CENTER. The ARTCC immediately adjacent to the impacted center.
- FIS-B. (See FLIGHT INFORMATION SERVICE-BROADCAST)
- FIX. A geographical position determined by visual reference to the surface, by reference to one or more radio NAVAIDs, by celestial plotting, or by another navigational device.
- FIX BALANCING. A process whereby aircraft are evenly distributed over several available arrival fixes reducing delays and controller workload.

- FLAG. A warning device incorporated in certain airborne navigation and flight instruments indicating that:
 - a. Instruments are inoperative or otherwise not operating satisfactorily, or
 - b. Signal strength or quality of the received signal falls below acceptable values.
- FLAG ALARM. (See FLAG.)
- FLAMEOUT. An emergency condition caused by a loss of engine power.
- FLAMEOUT PATTERN. An approach normally conducted by a single-engine military aircraft experiencing loss or anticipating loss of engine power or control. The standard overhead approach starts at a relatively high altitude over a runway ("high key") followed by a continuous 180 degree turn to a high, wide position ("low key") followed by a continuous 180 degree turn final. The standard straight-in pattern starts at a point that results in a straight-in approach with a high rate of descent to the runway. Flameout approaches terminate in the type approach requested by the pilot (normally fullstop).
- FLIGHT CHECK. A call-sign prefix used by FAA aircraft engaged in flight inspection/certification of navigational aids and flight procedures. The word "recorded" may be added as a suffix; e.g., "Flight Check 320 recorded" to indicate that an automated flight inspection is in progress in terminal areas. (See FLIGHT INSPECTION.) (Refer to AIM.)
- FLIGHT FOLLOWING. (See TRAFFIC ADVISORIES.)
- FLIGHT INFORMATION REGION. An airspace of defined dimensions within which Flight Information Service and Alerting Service are provided.
 - a. Flight Information Service. A service provided for the purpose of giving advice and information useful for the safe and efficient conduct of flights.
 - b. Alerting Service. A service provided to notify appropriate organizations regarding aircraft in need of search and rescue aid and to assist such organizations as required.
- FLIGHT INFORMATION SERVICE. A service provided for the purpose of giving advice and information useful for the safe and efficient conduct of flights.
- FLIGHT INFORMATION SERVICE-BROAD-CAST (FIS-B). A ground broadcast service provided through the ADS-B Broadcast Services network over the UAT data link that operates on 978 MHz. The FIS-B system provides pilots and flight crews

of properly equipped aircraft with a cockpit display of certain aviation weather and aeronautical information.

- FLIGHT INSPECTION. Inflight investigation and evaluation of a navigational aid to determine whether it meets established tolerances. (See FLIGHT CHECK.) (See NAVIGATIONAL AID.)
- *FLIGHT LEVEL*. A level of constant atmospheric pressure related to a reference datum of 29.92 inches of mercury. Each is stated in three digits that represent hundreds of feet. For example, flight level (FL) 250 represents a barometric altimeter indication of 25,000 feet; FL 255, an indication of 25,500 feet. (See ICAO term FLIGHT LEVEL.)
- FLIGHT LEVEL [ICAO]. A surface of constant atmospheric pressure which is related to a specific pressure datum, 1013.2 hPa (1013.2 mb), and is separated from other such surfaces by specific pressure intervals.

Note 1: A pressure type altimeter calibrated in accordance with the standard atmosphere:

- a. When set to a QNH altimeter setting, will indicate altitude;
- b. When set to a QFE altimeter setting, will indicate height above the QFE reference datum; and
- c. When set to a pressure of 1013.2 hPa (1013.2 mb), may be used to indicate flight levels.
- *Note 2:* The terms 'height' and 'altitude,' used in Note 1 above, indicate altimetric rather than geometric heights and altitudes.
- FLIGHT LINE. A term used to describe the precise movement of a civil photogrammetric aircraft along a predetermined course(s) at a predetermined altitude during the actual photographic run.
- FLIGHT MANAGEMENT SYSTEMS. A computer system that uses a large data base to allow routes to be preprogrammed and fed into the system by means of a data loader. The system is constantly updated with respect to position accuracy by reference to conventional navigation aids. The sophisticated program and its associated data base ensures that the most appropriate aids are automatically selected during the information update cycle.
- FLIGHT MANAGEMENT SYSTEM PROCE-DURE. An arrival, departure, or approach procedure developed for use by aircraft with a slant (/) E or slant (/) F equipment suffix.
- FLIGHT PATH. A line, course, or track along which an aircraft is flying or intended to be flown. (See COURSE.) (See TRACK.)

- FLIGHT PLAN. Specified information relating to the intended flight of an aircraft that is filed orally or in writing with an FSS or an ATC facility. (See FAST FILE.) (See FILED.) (Refer to AIM.)
- FLIGHT PLAN AREA (FPA). The geographical area assigned to a flight service station (FSS) for the purpose of establishing primary responsibility for services that may include search and rescue for VFR aircraft, issuance of NOTAMs, pilot briefings, inflight services, broadcast services, emergency services, flight data processing, international operations, and aviation weather services. Large consolidated FSS facilities may combine FPAs into larger areas of responsibility (AOR). (See FLIGHT SERVICE STATION.) (See TIE-IN FACILITY.)
- FLIGHT RECORDER. A general term applied to any instrument or device that records information about the performance of an aircraft in flight or about conditions encountered in flight. Flight recorders may make records of airspeed, outside air temperature, vertical acceleration, engine RPM, manifold pressure, and other pertinent variables for a given flight. (See ICAO term FLIGHT RECORDER.)

FLIGHT RECORDER [ICAO]. Any type of recorder installed in the aircraft for the purpose of complementing accident/incident investigation.

Note: See Annex 6 Part I, for specifications relating to flight recorders.

- FLIGHT SERVICE STATION (FSS). An air traffic facility which provides pilot briefings, flight plan processing, en route radio communications, search and rescue services, and assistance to lost aircraft and aircraft in emergency situations. FSS also relays ATC clearances, processes Notices to Airmen, and broadcasts aviation weather and aeronautical information. In addition, at selected locations, FSS provides En Route Flight Advisory Service (Flight Watch) and Airport Advisory Service (AAS) and takes airport weather observations. (See FLIGHT PLAN AREA.) (See TIE-IN FACILITY.)
- FLIGHT STANDARDS DISTRICT OFFICE. An FAA field office serving an assigned geographical area and staffed with Flight Standards personnel who serve the aviation industry and the general public on matters relating to the certification and operation of air carrier and general aviation aircraft. Activities include general surveillance of operational safety, certification of airmen and aircraft, accident prevention, investigation, enforcement, etc.

FLIGHT TEST. A flight for the purpose of:

- a. Investigating the operation/flight characteristics of an aircraft or aircraft component.
- b. Evaluating an applicant for a pilot certificate or rating.
- FLIGHT VISIBILITY. (See VISIBILITY.)
- FLIGHT WATCH. A shortened term for use in air-ground contacts to identify the flight service station providing En Route Flight Advisory Service; e.g., "Oakland Flight Watch." (See EN ROUTE FLIGHT ADVISORY SERVICE.)
- FLIP. (See DOD FLIP.)
- FLY HEADING (DEGREES). Informs the pilot of the heading he/she should fly. The pilot may have to turn to, or continue on, a specific compass direction in order to comply with the instructions. The pilot is expected to turn in the shorter direction to the heading unless otherwise instructed by ATC.
- FLY-BY WAYPOINT. A fly-by waypoint requires the use of turn anticipation to avoid overshoot of the next flight segment.
- FLY-OVER WAYPOINT. A fly-over waypoint precludes any turn until the waypoint is overflown and is followed by an intercept maneuver of the next flight segment.
- FLY VISUAL TO AIRPORT. (See PUBLISHED INSTRUMENT APPROACH PROCEDURE VISUAL SEGMENT.)
- FMA. (See FINAL MONITOR AID.)
- FMS. (See FLIGHT MANAGEMENT SYSTEM.)

FMSP. (See FLIGHT MANAGEMENT SYSTEM PROCEDURE.)

- FORMATION FLIGHT. More than one aircraft which, by prior arrangement between the pilots, operate as a single aircraft with regard to navigation and position reporting. Separation between aircraft within the formation is the responsibility of the flight leader and the pilots of the other aircraft in the flight. This includes transition periods when aircraft within the formation are maneuvering to attain separation from each other to effect individual control and during join-up and breakaway.
 - a. A standard formation is one in which a proximity of no more than 1 mile laterally or longitudinally and within 100 feet vertically from the flight leader is maintained by each wingman.
 - b. Nonstandard formations are those operating under any of the following conditions:

1. When the flight leader has requested and ATC has approved other than standard formation dimensions.

2. When operating within an authorized altitude reservation (ALTRV) or under the provisions of a letter of agreement.

3. When the operations are conducted in airspace specifically designed for a special activity.

(See ALTITUDE RESERVATION.) (Refer to 14 CFR Part 91.)

FRC. (See REQUEST FULL ROUTE CLEARANCE.)

FREEZE/FROZEN. Terms used in referring to arrivals which have been assigned ACLTs and to the lists in which they are displayed.

FREEZE CALCULATED LANDING TIME. A dynamic parameter number of minutes prior to the meter fix calculated time of arrival for each aircraft when the TCLT is frozen and becomes an ACLT (i.e., the VTA is updated and consequently the TCLT is modified as appropriate until FCLT minutes prior to meter fix calculated time of arrival, at which time updating is suspended and an ACLT and a frozen meter fix crossing time (MFT) is assigned).

FREEZE HORIZON. The time or point at which an aircraft's STA becomes fixed and no longer fluctuates with each radar update. This setting ensures a constant time for each aircraft, necessary for the metering controller to plan his/her delay technique. This setting can be either in distance from the meter fix or a prescribed flying time to the meter fix.

FREEZE SPEED PARAMETER. A speed adapted for each aircraft to determine fast and slow aircraft. Fast aircraft freeze on parameter FCLT and slow aircraft freeze on parameter MLDI.

FRICTION MEASUREMENT. A measurement of the friction characteristics of the runway pavement surface using continuous self-watering friction measurement equipment in accordance with the specifications, procedures and schedules contained in AC 150/5320-12, Measurement, Construction, and Maintenance of Skid Resistant Airport Pavement Surfaces.

FSDO. (See FLIGHT STANDARDS DISTRICT OFFICE.)

FSPD. (See FREEZE SPEED PARAMETER.)

FSS. (See FLIGHT SERVICE STATION.)

FUEL DUMPING. Airborne release of usable fuel. This does not include the dropping of fuel tanks. (See JETTISONING OF EXTERNAL STORES.)

FUEL REMAINING. A phrase used by either pilots or controllers when relating to the fuel remaining on board until actual fuel exhaustion. When transmitting such information in response to either a controller question or pilot initiated cautionary advisory to air traffic control, pilots will state the APPROXIMATE NUMBER OF MINUTES the flight can continue with the fuel remaining. All reserve fuel SHOULD BE INCLUDED in the time stated, as should an allowance for established fuel gauge system error.

FUEL SIPHONING. Unintentional release of fuel caused by overflow, puncture, loose cap, etc.

FUEL VENTING. (See FUEL SIPHONING.)

FUSED TARGET. (See DIGITAL TARGET)

FUSION [STARS/CARTS]. The combination of all available surveillance sources (airport surveillance radar [ASR], air route surveillance radar [ARSR], ADS-B, etc.) into the display of a single tracked target for air traffic control separation services. FUSION is the equivalent of the current single-sensor radar display. FUSION performance is characteristic of a single-sensor radar display system. Terminal areas use mono-pulse secondary surveillance radar (ASR 9, Mode S or ASR 11, MSSR).

G

GATE HOLD PROCEDURES. Procedures at selected airports to hold aircraft at the gate or other ground location whenever departure delays exceed or are anticipated to exceed 15 minutes. The sequence for departure will be maintained in accordance with initial call-up unless modified by flow control restrictions. Pilots should monitor the ground control/clearance delivery frequency for engine start/ taxi advisories or new proposed start/taxi time if the delay changes.

GBT. (See GROUND-BASED TRANSCEIVER.) GCA. (See GROUND CONTROLLED APPROACH.) GDP. (See GROUND DELAY PROGRAM.) GENERAL AVIATION. That portion of civil aviation which encompasses all facets of aviation except air carriers holding a certificate of public convenience and necessity from the Civil Aeronautics Board and large aircraft commercial operators. (See ICAO term GENERAL AVIATION.)

GENERAL AVIATION [ICAO]. All civil aviation operations other than scheduled air services and nonscheduled air transport operations for remuneration or hire.

GEO MAP. The digitized map markings associated with the ASR-9 Radar System.

GLIDEPATH. (See GLIDESLOPE.)

GLIDEPATH [ICAO]. A descent profile determined for vertical guidance during a final approach.

GLIDEPATH INTERCEPT ALTITUDE. (See GLIDESLOPE INTERCEPT ALTITUDE.)

GLIDESLOPE. Provides vertical guidance for aircraft during approach and landing. The glideslope/glidepath is based on the following:

- a. Electronic components emitting signals which provide vertical guidance by reference to airborne instruments during instrument approaches such as ILS/MLS, or
- b. Visual ground aids, such as VASI, which provide vertical guidance for a VFR approach or for the visual portion of an instrument approach and landing.
- c. PAR. Used by ATC to inform an aircraft making a PAR approach of its vertical position (elevation) relative to the descent profile.

(See ICAO term GLIDEPATH.)

GLIDESLOPE INTERCEPT ALTITUDE. The minimum altitude to intercept the glideslope/path on a precision approach. The intersection of the published intercept altitude with the glideslope/path, designated on Government charts by the lightning bolt symbol, is the precision FAF; however, when the approach chart shows an alternative lower glideslope intercept altitude, and ATC directs a lower altitude, the resultant lower intercept position is then the FAF. (See FINAL APPROACH FIX.) (See SEG-MENTS OF AN INSTRUMENT APPROACH PROCEDURE.)

GLOBAL NAVIGATION SATELLITE SYSTEM (GNSS) [ICAO]. GNSS refers collectively to the worldwide positioning, navigation, and timing determination capability available from one or more satellite constellation in conjunction with a network of ground stations. GLOBAL NAVIGATION SATELLITE SYSTEM MINIMUM EN ROUTE IFR ALTITUDE (GNSS MEA). The minimum en route IFR altitude on a published ATS route or route segment which assures acceptable Global Navigation Satellite System reception and meets obstacle clearance requirements. (Refer to 14 CFR Part 91.) (Refer to 14 CFR Part 95.)

GLOBAL POSITIONING SYSTEM (GPS). GPS refers to the worldwide positioning, navigation and timing determination capability available from the U.S. satellite constellation. The service provided by GPS for civil use is defined in the GPS Standard Positioning System Performance Standard. GPS is composed of space, control, and user elements.

GNSS [ICAO]. (See GLOBAL NAVIGATION SATELLITE SYSTEM.)

GNSS MEA. (See GLOBAL NAVIGATION SATELLITE SYSTEM MINIMUM EN ROUTE IFR ALTITUDE.

GO AHEAD. Proceed with your message. Not to be used for any other purpose.

GO AROUND. Instructions for a pilot to abandon his/her approach to landing. Additional instructions may follow. Unless otherwise advised by ATC, a VFR aircraft or an aircraft conducting visual approach should overfly the runway while climbing to traffic pattern altitude and enter the traffic pattern via the crosswind leg. A pilot on an IFR flight plan making an instrument approach should execute the published missed approach procedure or proceed as instructed by ATC; e.g., "Go around" (additional instructions if required). (See LOW APPROACH.) (See MISSED APPROACH.)

GPD. (See GRAPHIC PLAN DISPLAY.)

GPS. (See GLOBAL POSITIONING SYSTEM.)

- GRAPHIC PLAN DISPLAY (GPD). A view available with URET that provides a graphic display of aircraft, traffic, and notification of predicted conflicts. Graphic routes for Current Plans and Trial Plans are displayed upon controller request. (See USER REQUEST EVALUATION TOOL.)
- GROSS NAVIGATION ERROR (GNE). A lateral deviation from a cleared track, normally in excess of 25 Nautical Miles (NM). More stringent standards (for example, 10NM in some parts of the North Atlantic region) may be used in certain regions to support reductions in lateral separation.

GROUND-BASED TRANSCEIVER (GBT). The ground-based transmitter/receiver (transceiver) receives automatic dependent surveillance-broadcast messages, which are forwarded to an air traffic control facility for processing and display with other radar targets on the plan position indicator (radar display). (See AUTOMATIC DEPENDENT SURVEILLANCE-BROADCAST.)

- GROUND CLUTTER. A pattern produced on the radar scope by ground returns which may degrade other radar returns in the affected area. The effect of ground clutter is minimized by the use of moving target indicator (MTI) circuits in the radar equipment resulting in a radar presentation which displays only targets which are in motion. (See CLUTTER.)
- GROUND COMMUNICATION OUTLET (GCO). An unstaffed, remotely controlled, ground/ ground communications facility. Pilots at uncontrolled airports may contact ATC and FSS via VHF to a telephone connection to obtain an instrument clearance or close a VFR or IFR flight plan. They may also get an updated weather briefing prior to takeoff. Pilots will use four "key clicks" on the VHF radio to contact the appropriate ATC facility or six "key clicks" to contact the FSS. The GCO system is intended to be used only on the ground.
- GROUND CONTROLLED APPROACH. A radar approach system operated from the ground by air traffic control personnel transmitting instructions to the pilot by radio. The approach may be conducted with surveillance radar (ASR) only or with both surveillance and precision approach radar (PAR). Usage of the term "GCA" by pilots is discouraged except when referring to a GCA facility. Pilots should specifically request a "PAR" approach when a precision radar approach is desired or request an "ASR" or "surveillance" approach when a nonprecision radar approach is desired. (See RADAR APPROACH.)
- GROUND DELAY PROGRAM (GDP). A traffic management process administered by the ATCSCC; when aircraft are held on the ground. The purpose of the program is to support the TM mission and limit airborne holding. It is a flexible program and may be implemented in various forms depending upon the needs of the AT system. Ground delay programs provide for equitable assignment of delays to all system users.
- GROUND SPEED. The speed of an aircraft relative to the surface of the earth.

GROUND STOP (GS). The GS is a process that requires aircraft that meet a specific criteria to remain on the ground. The criteria may be airport specific, airspace specific, or equipment specific; for example, all departures to San Francisco, or all departures entering Yorktown sector, or all Category I and II aircraft going to Charlotte. GS's normally occur with little or no warning.

GROUND VISIBILITY. (See VISIBILITY.) GS. (See GROUND STOP.)

Η

- HAA. (See HEIGHT ABOVE AIRPORT.)
- HAL. (See HEIGHT ABOVE LANDING.)
- HANDOFF. An action taken to transfer the radar identification of an aircraft from one controller to another if the aircraft will enter the receiving controller's airspace and radio communications with the aircraft will be transferred.
- HAR. (See HIGH ALTITUDE REDESIGN.)
- HAT. (See HEIGHT ABOVE TOUCHDOWN.)
- *HAVE NUMBERS*. Used by pilots to inform ATC that they have received runway, wind, and altimeter information only.
- HAZARDOUS INFLIGHT WEATHER ADVI-SORY SERVICE. Continuous recorded hazardous inflight weather forecasts broadcasted to airborne pilots over selected VOR outlets defined as an HIWAS BROADCAST AREA.
- HAZARDOUS WEATHER INFORMATION. Summary of significant meteorological information (SIGMET/WS), convective significant meteorological information (convective SIGMET/WST), urgent pilot weather reports (urgent PIREP/UUA), center weather advisories (CWA), airmen's meteorological information (AIRMET/WA) and any other weather such as isolated thunderstorms that are rapidly developing and increasing in intensity, or low ceilings and visibilities that are becoming widespread which is considered significant and are not included in a current hazardous weather advisory.

HEAVY (AIRCRAFT). (See AIRCRAFT CLASSES.)

HEIGHT ABOVE AIRPORT. The height of the Minimum Descent Altitude above the published airport elevation. This is published in conjunction with circling minimums. (See MINIMUM DESCENT ALTITUDE.) HEIGHT ABOVE LANDING. The height above a designated helicopter landing area used for helicopter instrument approach procedures. (Refer to 14 CFR Part 97.)

HEIGHT ABOVE TOUCHDOWN. The height of the Decision Height or Minimum Descent Altitude above the highest runway elevation in the touchdown zone (first 3,000 feet of the runway). HAT is published on instrument approach charts in conjunction with all straight-in minimums. (See DECI-SION HEIGHT.) (See MINIMUM DESCENT ALTITUDE.)

HELICOPTER. A heavier-than-air aircraft supported in flight chiefly by the reactions of the air on one or more power-driven rotors on substantially vertical axes.

HELIPAD. A small, designated area, usually with a prepared surface, on a heliport, airport, landing/ takeoff area, apron/ramp, or movement area used for takeoff, landing, or parking of helicopters.

HELIPORT. An area of land, water, or structure used or intended to be used for the landing and takeoff of helicopters and includes its buildings and facilities if any.

HELIPORT REFERENCE POINT (HRP). The geographic center of a heliport.

HERTZ. The standard radio equivalent of frequency in cycles per second of an electromagnetic wave. Kilohertz (KHz) is a frequency of one thousand cycles per second. Megahertz (MHz) is a frequency of one million cycles per second.

HF. (See HIGH FREQUENCY.)

HF COMMUNICATIONS. (See HIGH FRE-QUENCY COMMUNICATIONS.)

HIGH ALTITUDE REDESIGN (HAR). A level of non-restrictive routing (NRR) service for aircraft that have all waypoints associated with the HAR program in their flight management systems or RNAV equipage.

HIGH FREQUENCY. The frequency band between 3 and 30 MHz. (See HIGH FREQUENCY COMMUNICATIONS.)

HIGH FREQUENCY COMMUNICATIONS. High radio frequencies (HF) between 3 and 30 MHz used for air-to-ground voice communication in overseas operations.

HIGH SPEED EXIT. (See HIGH SPEED TAXIWAY.)

HIGH SPEED TAXIWAY. A long radius taxiway designed and provided with lighting or marking to define the path of aircraft, traveling at high speed (up to 60 knots), from the runway center to a point on the center of a taxiway. Also referred to as long radius exit or turn-off taxiway. The high speed taxiway is designed to expedite aircraft turning off the runway after landing, thus reducing runway occupancy time.

HIGH SPEED TURNOFF. (See HIGH SPEED TAXIWAY.)

HIWAS. (See HAZARDOUS INFLIGHT WEATH-ER ADVISORY SERVICE.)

HIWAS AREA. (See HAZARDOUS INFLIGHT WEATHER ADVISORY SERVICE.)

HIWAS BROADCAST AREA. A geographical area of responsibility including one or more HIWAS outlet areas assigned to a FSS for hazardous weather advisory broadcasting.

HIWAS OUTLET AREA. An area defined as a 150 NM radius of a HIWAS outlet, expanded as necessary to provide coverage.

HOLD FOR RELEASE. Used by ATC to delay an aircraft for traffic management reasons; i.e., weather, traffic volume, etc. Hold for release instructions (including departure delay information) are used to inform a pilot or a controller (either directly or through an authorized relay) that an IFR departure clearance is not valid until a release time or additional instructions have been received. (See ICAO term HOLDING POINT.)

HOLD IN LIEU OF PROCEDURE TURN. A hold in lieu of procedure turn shall be established over a final or intermediate fix when an approach can be made from a properly aligned holding pattern. The hold in lieu of procedure turn permits the pilot to align with the final or intermediate segment of the approach and/or descend in the holding pattern to an altitude that will permit a normal descent to the final approach fix altitude. The hold in lieu of procedure turn is a required maneuver (the same as a procedure turn) unless the aircraft is being radar vectored to the final approach course, when "NoPT" is shown on the approach chart, or when the pilot requests or the controller advises the pilot to make a "straight-in" approach.

- HOLD PROCEDURE. A predetermined maneuver which keeps aircraft within a specified airspace while awaiting further clearance from air traffic control. Also used during ground operations to keep aircraft within a specified area or at a specified point while awaiting further clearance from air traffic control. (See HOLDING FIX.) (Refer to AIM.)
- HOLDING FIX. A specified fix identifiable to a pilot by NAVAIDs or visual reference to the ground used as a reference point in establishing and maintaining the position of an aircraft while holding. (See FIX.) (See VISUAL HOLDING.) (Refer to AIM.)
- HOLDING POINT [ICAO]. A specified location, identified by visual or other means, in the vicinity of which the position of an aircraft in flight is maintained in accordance with air traffic control clearances.
- HOLDING PROCEDURE. (See HOLD PROCEDURE.)
- HOLD-SHORT POINT. A point on the runway beyond which a landing aircraft with a LAHSO clearance is not authorized to proceed. This point may be located prior to an intersecting runway, taxiway, predetermined point, or approach/departure flight path.
- HOLD-SHORT POSITION LIGHTS. Flashing inpavement white lights located at specified hold-short points.
- HOLD-SHORT POSITION MARKING. The painted runway marking located at the hold-short point on all LAHSO runways.
- HOLD-SHORT POSITION SIGNS. Red and white holding position signs located alongside the holdshort point.
- *HOMING*. Flight toward a NAVAID, without correcting for wind, by adjusting the aircraft heading to maintain a relative bearing of zero degrees. (See BEARING.) (See ICAO term HOMING.)
- HOMING [ICAO]. The procedure of using the direction-finding equipment of one radio station with the emission of another radio station, where at least one of the stations is mobile, and whereby the mobile station proceeds continuously towards the other station.
- HOVER CHECK. Used to describe when a helicopter/VTOL aircraft requires a stabilized hover to conduct a performance/power check prior to hover taxi, air taxi, or takeoff. Altitude of the hover will vary based on the purpose of the check.

- HOVER TAXI. Used to describe a helicopter/VTOL aircraft movement conducted above the surface and in ground effect at airspeeds less than approximately 20 knots. The actual height may vary, and some helicopters may require hover taxi above 25 feet AGL to reduce ground effect turbulence or provide clearance for cargo slingloads. (See AIR TAXI.) (See HOVER CHECK.) (Refer to AIM.)
- *HOW DO YOU HEAR ME?* A question relating to the quality of the transmission or to determine how well the transmission is being received.
- HZ. (See HERTZ.)

- I SAYAGAIN. The message will be repeated.
- IAF. (See INITIAL APPROACH FIX.)
- IAP. (See INSTRUMENT APPROACH PROCEDURE.)
- IAWP. Initial Approach Waypoint
- ICAO. (See ICAO Term INTERNATIONAL CIVIL AVIATION ORGANIZATION.)
- ICING. The accumulation of airframe ice.

Types of icing are:

- a. Rime Ice. Rough, milky, opaque ice formed by the instantaneous freezing of small supercooled water droplets.
- b. Clear Ice. A glossy, clear, or translucent ice formed by the relatively slow freezing or large supercooled water droplets.
- c. Mixed. A mixture of clear ice and rime ice.

Intensity of icing:

- a. Trace. Ice becomes perceptible. Rate of accumulation is slightly greater than the rate of sublimation. Deicing/anti-icing equipment is not utilized unless encountered for an extended period of time (over 1 hour).
- b. Light. The rate of accumulation may create a problem if flight is prolonged in this environment (over 1 hour). Occasional use of deicing/anti-icing equipment removes/prevents accumulation. It does not present a problem if the deicing/antiicing equipment is used.
- c. Moderate. The rate of accumulation is such that even short encounters become potentially hazardous and use of deicing/anti-icing equipment or flight diversion is necessary.
- d. Severe. The rate of accumulation is such that deicing/anti-icing equipment fails to reduce or control the hazard. Immediate flight diversion is necessary.

IDENT. A request for a pilot to activate the aircraft transponder identification feature. This will help the controller to confirm an aircraft identity or to identify an aircraft. (Refer to AIM.)

IDENT FEATURE. The special feature in the Air Traffic Control Radar Beacon System (ATCRBS) equipment. It is used to immediately distinguish one displayed beacon target from other beacon targets. (See IDENT.)

- IF. (See INTERMEDIATE FIX.)
- IFIM. (See INTERNATIONAL FLIGHT INFOR-MATION MANUAL.)

IF NO TRANSMISSION RECEIVED FOR (TIME). Used by ATC in radar approaches to prefix procedures which should be followed by the pilot in event of lost communications. (See LOST COMMUNICATIONS.)

IFR. (See INSTRUMENT FLIGHT RULES.)

- IFR AIRCRAFT. An aircraft conducting flight in accordance with instrument flight rules.
- IFR CONDITIONS. Weather conditions below the minimum for flight under visual flight rules. (See INSTRUMENT METEOROLOGICAL CONDITIONS.)

IFR DEPARTURE PROCEDURE. (See IFR TAKEOFF MINIMUMS AND DEPARTURE PROCEDURES.) (Refer to AIM.)

IFR FLIGHT. (See IFR AIRCRAFT.)

IFR LANDING MINIMUMS. (See LANDING MINIMUMS.)

IFR MILITARY TRAINING ROUTES (IR). Routes used by the Department of Defense and associated Reserve and Air Guard units for the purpose of conducting low-altitude navigation and tactical training in both IFR and VFR weather conditions below 10,000 feet MSL at airspeeds in excess of 250 knots IAS.

IFR TAKEOFF MINIMUMS AND DEPARTURE PROCEDURES. Title 14 Code of Federal Regulations Part 91, prescribes standard takeoff rules for certain civil users. At some airports, obstructions or other factors require the establishment of nonstandard takeoff minimums, departure procedures, or both to assist pilots in avoiding obstacles during climb to the minimum en route altitude. Those airports are listed in FAA/DOD Instrument Approach Procedures (IAPs) Charts under a section entitled "IFR Takeoff Minimums and Departure Procedures." The FAA/DOD IAP chart legend illustrates the symbol used to alert the pilot to nonstandard takeoff minimums and departure procedures. When departing IFR from such airports or from any airports where there are no departure procedures, DPs, or ATC facilities available, pilots should advise ATC of any departure limitations. Controllers may query a pilot to determine acceptable departure directions, turns, or headings after takeoff. Pilots should be familiar with the departure procedures and must assure that their aircraft can meet or exceed any specified climb gradients.

IF/IAWP. Intermediate Fix/Initial Approach Waypoint. The waypoint where the final approach course of a T approach meets the crossbar of the T. When designated (in conjunction with a TAA) this waypoint will be used as an IAWP when approaching the airport from certain directions, and as an IFWP when beginning the approach from another IAWP.

IFWP. Intermediate Fix Waypoint

ILS. (See INSTRUMENT LANDING SYSTEM.)

ILS CATEGORIES.

- 1. Category I. An ILS approach procedure which provides for approach to a height above touchdown of not less than 200 feet and with runway visual range of not less than 1,800 feet.
- 2. Special Authorization Category I. An ILS approach procedure which provides for approach to a height above touchdown of not less than 150 feet and with runway visual range of not less than 1,400 feet, HUD to DH.
- 3. Category II. An ILS approach procedure which provides for approach to a height above touchdown of not less than 100 feet and with runway visual range of not less than 1,200 feet (with autoland or HUD to touchdown and noted on authorization, RVR 1,000 feet).
- 4. Special Authorization Category II with Reduced Lighting. An ILS approach procedure which provides for approach to a height above touchdown of not less than 100 feet and with runway visual range of not less than 1,200 feet with autoland or HUD to touchdown and noted on authorization (no touchdown zone and centerline lighting are required).
- 5. Category III:
 - a. IIIA. An ILS approach procedure which provides for approach without a decision height minimum and with runway visual range of not less than 700 feet.
 - b. IIIB. An ILS approach procedure which provides for approach without a decision height

minimum and with runway visual range of not less than 150 feet.

- c. IIIC. An ILS approach procedure which provides for approach without a decision height minimum and without runway visual range minimum.
- ILS PRM APPROACH. An instrument landing system (ILS) approach conducted to parallel runways whose extended centerlines are separated by less than 4,300 feet and at least 3,000 feet where closely spaced independent approaches are permitted. Also used in conjunction with an LDA PRM, or RNAV (GPS) PRM approach to conduct Simultaneous Offset Instrument Approach (SOIA) operations. No Transgression Zone (NTZ) monitoring is required to conduct these approaches. When the runway spacing is less than 3,600 feet, the NTZ must be monitored by a Precision Runway Monitor (PRM) or other high update rate surveillance system. (Refer to AIM)
- IM. (See INNER MARKER.)

IMC. (See INSTRUMENT METEOROLOGICAL CONDITIONS.)

IMMEDIATELY. Used by ATC or pilots when such action compliance is required to avoid an imminent situation.

INCERFA (Uncertainty Phase) [ICAO]. A situation wherein uncertainty exists as to the safety of an aircraft and its occupants.

INCREASE SPEED TO (SPEED). (See SPEED ADJUSTMENT.)

- INERTIAL NAVIGATION SYSTEM. An RNAV system which is a form of self-contained navigation. (See AREA NAVIGATION)
- INFLIGHT REFUELING. (See AERIAL REFUELING.)

INFLIGHT WEATHER ADVISORY. (See WEATHER ADVISORY.)

INFORMATION REQUEST. A request originated by an FSS for information concerning an overdue VFR aircraft.

INITIAL APPROACH FIX. The fixes depicted on instrument approach procedure charts that identify the beginning of the initial approach segment(s). (See FIX.) (See SEGMENTS OF AN INSTRU-MENT APPROACH PROCEDURE.)

INITIAL APPROACH SEGMENT. (See SEG-MENTS OF AN INSTRUMENT APPROACH PROCEDURE.)

INITIAL APPROACH SEGMENT [ICAO]. That segment of an instrument approach procedure between the initial approach fix and the intermediate approach fix or, where applicable, the final approach fix or point.

INLAND NAVIGATION FACILITY. A navigation aid on a North American Route at which the common route and/or the noncommon route begins or ends.

- INNER MARKER. A marker beacon used with an ILS (CAT II) precision approach located between the middle marker and the end of the ILS runway, transmitting a radiation pattern keyed at six dots per second and indicating to the pilot, both aurally and visually, that he/she is at the designated decision height (DH), normally 100 feet above the touchdown zone elevation, on the ILS CAT II approach. It also marks progress during a CAT III approach. (See INSTRUMENT LANDING SYSTEM.) (Refer to AIM.)
- INNER MARKER BEACON. (See INNER MARKER.)
- INREQ. (See INFORMATION REQUEST.)
- INS. (See INERTIAL NAVIGATION SYSTEM.)

INSTRUMENT APPROACH. (See INSTRUMENT APPROACH PROCEDURE.)

- INSTRUMENT APPROACH OPERATIONS [ICAO] An approach and landing using instruments for navigation guidance based on an instrument approach procedure. There are two methods for executing instrument approach operations:
 - a. A two-dimensional (2D) instrument approach operation, using lateral navigation guidance only; and
 - b. A three-dimensional (3D) instrument approach operation, using both lateral and vertical navigation guidance.

Note: Lateral and vertical navigation guidance refers to the guidance provided either by:

- a) a ground-based radio navigation aid; or
- b) computer-generated navigation data from ground-based, space-based, self-contained navigation aids or a combination of these.
- (See ICAO term INSTRUMENT APPROACH PROCEDURE.)

INSTRUMENT APPROACH PROCEDURE. A

series of predetermined maneuvers for the orderly transfer of an aircraft under instrument flight conditions from the beginning of the initial approach to a landing or to a point from which a landing may be made visually. It is prescribed and approved for a specific airport by competent authority. (See SEG-MENTS OF AN INSTRUMENT APPROACH PROCEDURE.) (Refer to 14 CFR Part 91.) (Refer to AIM.)

- a. U.S. civil standard instrument approach procedures are approved by the FAA as prescribed under 14 CFR Part 97 and are available for public use.
- b. U.S. military standard instrument approach procedures are approved and published by the Department of Defense.
- c. Special instrument approach procedures are approved by the FAA for individual operators but are not published in 14 CFR Part 97 for public use.
- (See ICAO term INSTRUMENT APPROACH PROCEDURE.)
- INSTRUMENT APPROACH PROCEDURE
- [ICAO]. A series of predetermined maneuvers by reference to flight instruments with specified protection from obstacles from the initial approach fix, or where applicable, from the beginning of a defined arrival route to a point from which a landing can be completed and thereafter, if a landing is not completed, to a position at which holding or en route obstacle clearance criteria apply. (See ICAO term INSTRUMENT APPROACH OPERATIONS)
- INSTRUMENT APPROACH PROCEDURES CHARTS. (See AERONAUTICAL CHART.)
- INSTRUMENT DEPARTURE PROCEDURE (DP). A preplanned instrument flight rule (IFR) departure procedure published for pilot use, in graphic or textual format, that provides obstruction clearance from the terminal area to the appropriate en route structure. There are two types of DP, Obstacle Departure Procedure (ODP), printed either textually or graphically, and, Standard Instrument Departure (SID), which is always printed graphically. (See IFR TAKEOFF MINIMUMS AND DEPARTURE PROCEDURES.) (See OBSTACLE DEPARTURE PROCEDURES.) (See STANDARD INSTRU-MENT DEPARTURES.) (Refer to AIM.) INSTRUMENT DEPARTURE PROCEDURE (DP)
- CHARTS. (See AERONAUTICAL CHART.)

- INSTRUMENT FLIGHT RULES. Rules governing the procedures for conducting instrument flight. Also a term used by pilots and controllers to indicate type of flight plan. (See INSTRUMENT METEO-ROLOGICAL CONDITIONS.) (See VISUAL FLIGHT RULES.) (See VISUAL METEORO-LOGICAL CONDITIONS.) (See ICAO term INSTRUMENT FLIGHT RULES.) (Refer to AIM.)
- INSTRUMENT FLIGHT RULES [ICAO]. A set of rules governing the conduct of flight under instrument meteorological conditions.
- INSTRUMENT LANDING SYSTEM. A precision instrument approach system which normally consists of the following electronic components and visual aids:
 - a. Localizer. (See LOCALIZER.)
 - b. Glideslope. (See GLIDESLOPE.)
 - c. Outer Marker. (See OUTER MARKER.)
 - d. Middle Marker. (See MIDDLE MARKER.)
 - e. Approach Lights. (See AIRPORT LIGHTING.) (Refer to 14 CFR Part 91.) (Refer to AIM.)
- INSTRUMENT METEOROLOGICAL CONDI-TIONS. Meteorological conditions expressed in terms of visibility, distance from cloud, and ceiling less than the minima specified for visual meteorological conditions. (See INSTRUMENT FLIGHT RULES.) (See VISUAL FLIGHT RULES.) (See VISUAL METEOROLOGICAL CONDITIONS.)
- INSTRUMENT RUNWAY. A runway equipped with electronic and visual navigation aids for which a precision or nonprecision approach procedure having straight-in landing minimums has been approved. (See ICAO term INSTRUMENT RUNWAY.)
- INSTRUMENT RUNWAY [ICAO]. One of the following types of runways intended for the operation of aircraft using instrument approach procedures:
 - a. Nonprecision Approach Runway—An instrument runway served by visual aids and a nonvisual aid providing at least directional guidance adequate for a straight-in approach.
 - b. Precision Approach Runway, Category I—An instrument runway served by ILS and visual aids intended for operations down to 60 m (200 feet) decision height and down to an RVR of the order of 800 m.
 - c. Precision Approach Runway, Category II—An instrument runway served by ILS and visual aids intended for operations down to 30 m (100 feet) decision height and down to an RVR of the order of 400 m.

d. Precision Approach Runway, Category III—An instrument runway served by ILS to and along the surface of the runway and:

1. Intended for operations down to an RVR of the order of 200 m (no decision height being applicable) using visual aids during the final phase of landing;

2. Intended for operations down to an RVR of the order of 50 m (no decision height being applicable) using visual aids for taxiing;
3. Intended for operations without reliance on

3. Intended for operations without reliance on visual reference for landing or taxiing.

Note 1: See Annex 10 Volume I, Part I, Chapter 3, for related ILS specifications.

Note 2: Visual aids need not necessarily be matched to the scale of nonvisual aids provided. The criterion for the selection of visual aids is the conditions in which operations are intended to be conducted.

INTEGRITY. The ability of a system to provide timely warnings to users when the system should not be used for navigation.

INTERMEDIATE APPROACH SEGMENT. (See SEGMENTS OF AN INSTRUMENT APPROACH PROCEDURE.)

- INTERMEDIATE APPROACH SEGMENT [ICAO]. That segment of an instrument approach procedure between either the intermediate approach fix and the final approach fix or point, or between the end of a reversal, race track or dead reckoning track procedure and the final approach fix or point, as appropriate.
- INTERMEDIATE FIX. The fix that identifies the beginning of the intermediate approach segment of an instrument approach procedure. The fix is not normally identified on the instrument approach chart as an intermediate fix (IF). (See SEG-MENTS OF AN INSTRUMENT APPROACH PROCEDURE.)

INTERMEDIATE LANDING. On the rare occasion that this option is requested, it should be approved. The departure center, however, must advise the ATCSCC so that the appropriate delay is carried over and assigned at the intermediate airport. An intermediate landing airport within the arrival center will not be accepted without coordination with and the approval of the ATCSCC.

- INTERNATIONAL AIRPORT. Relating to international flight, it means:
 - a. An airport of entry which has been designated by the Secretary of Treasury or Commissioner of Customs as an international airport for customs service.
 - b. A landing rights airport at which specific permission to land must be obtained from customs authorities in advance of contemplated use.
 - c. Airports designated under the Convention on International Civil Aviation as an airport for use by international commercial air transport and/or international general aviation.

(See ICAO term INTERNATIONAL AIRPORT.) (Refer to AIRPORT/FACILITY DIRECTORY.) (Refer to IFIM.)

- INTERNATIONAL AIRPORT [ICAO]. Any airport designated by the Contracting State in whose territory it is situated as an airport of entry and departure for international air traffic, where the formalities incident to customs, immigration, public health, animal and plant quarantine and similar procedures are carried out.
- INTERNATIONAL CIVIL AVIATION ORGA-NIZATION [ICAO]. A specialized agency of the United Nations whose objective is to develop the principles and techniques of international air navigation and to foster planning and development of international civil air transport.
 - a. Regions include:
 - 1. African-Indian Ocean Region
 - 2. Caribbean Region
 - 3. European Region
 - 4. Middle East/Asia Region
 - 5. North American Region
 - 6. North Atlantic Region
 - 7. Pacific Region
 - 8. South American Region
- INTERNATIONAL FLIGHT INFORMATION MANUAL. A publication designed primarily as a pilot's preflight planning guide for flights into foreign airspace and for flights returning to the U.S. from foreign locations.
- INTERROGATOR. The ground-based surveillance radar beacon transmitter-receiver, which normally scans in synchronism with a primary radar, transmitting discrete radio signals which repetitiously request all transponders on the mode being used to reply. The replies received are mixed with the primary radar returns and displayed on the same plan

position indicator (radar scope). Also, applied to the airborne element of the TACAN/DME system. (See TRANSPONDER.) (Refer to AIM.)

INTERSECTING RUNWAYS. Two or more runways which cross or meet within their lengths. (See INTERSECTION.)

INTERSECTION.

- a. A point defined by any combination of courses, radials, or bearings of two or more navigational aids.
- b. Used to describe the point where two runways, a runway and a taxiway, or two taxiways cross or meet.
- INTERSECTION DEPARTURE. A departure from any runway intersection except the end of the runway. (See INTERSECTION.)
- INTERSECTION TAKEOFF. (See INTERSEC-TION DEPARTURE.)
- IR. (See IFR MILITARY TRAINING ROUTES.)
- ISR. Indicates the confidence level of the track requires 5NM separation. 3NM separation, 1 1/2NM separation, and target resolution cannot be used.

J

- JAMMING. Electronic or mechanical interference which may disrupt the display of aircraft on radar or the transmission/reception of radio communications/navigation.
- JET BLAST. Jet engine exhaust (thrust stream turbulence). (See WAKE TURBULENCE.)
- JET ROUTE. A route designed to serve aircraft operations from 18,000 feet MSL up to and including flight level 450. The routes are referred to as "J" routes with numbering to identify the designated route; e.g., J105. (See Class A AIRSPACE.) (Refer to 14 CFR Part 71.)

JET STREAM. A migrating stream of high-speed winds present at high altitudes.

JETTISONING OF EXTERNAL STORES. Airborne release of external stores; e.g., tiptanks, ordnance. (See FUEL DUMPING.) (Refer to 14 CFR Part 91.)

JOINT USE RESTRICTED AREA. (See RESTRICTED AREA.)

Κ

KNOWN TRAFFIC. With respect to ATC clearances, means aircraft whose altitude, position, and intentions are known to ATC.

L

LAA. (See LOCAL AIRPORT ADVISORY.) LAAS. (See LOW ALTITUDE ALERT SYSTEM.)

- LAHSO. An acronym for "Land and Hold Short Operation." These operations include landing and holding short of an intersecting runway, a taxiway, a predetermined point, or an approach/departure flightpath.
- LAHSO–DRY. Land and hold short operations on runways that are dry.
- LAHSO–WET. Land and hold short operations on runways that are wet (but not contaminated).
- LAND AND HOLD SHORT OPERATIONS. Operations which include simultaneous takeoffs and landings and/or simultaneous landings when a landing aircraft is able and is instructed by the controller to hold-short of the intersecting runway/taxiway or designated hold-short point. Pilots are expected to promptly inform the controller if the hold short clearance cannot be accepted. (See PARALLEL RUNWAYS.) (Refer to AIM.)
- LANDING AREA. Any locality either on land, water, or structures, including airports/heliports and intermediate landing fields, which is used, or intended to be used, for the landing and takeoff of aircraft whether or not facilities are provided for the shelter, servicing, or for receiving or discharging passengers or cargo. (See ICAO term LANDING AREA.)
- LANDING AREA [ICAO]. That part of a movement area intended for the landing or take-off of aircraft.
- LANDING DIRECTION INDICATOR. A device which visually indicates the direction in which landings and takeoffs should be made. (See TETRAHE-DRON.) (Refer to AIM.)

LANDING DISTANCE AVAILABLE (LDA). The runway length declared available and suitable for a landing airplane.

(See ICAO term LANDING DISTANCE AVAILABLE.)

LANDING DISTANCE AVAILABLE [ICAO]. The length of runway which is declared available and suitable for the ground run of an aeroplane landing.

LANDING MINIMUMS. The minimum visibility prescribed for landing a civil aircraft while using an instrument approach procedure. The minimum applies with other limitations set forth in 14 CFR Part 91 with respect to the Minimum Descent Altitude (MDA) or Decision Height (DH) prescribed in the instrument approach procedures as follows:

a. Straight-in landing minimums. A statement of MDA and visibility, or DH and visibility, required for a straight-in landing on a specified runway, or

b. Circling minimums. A statement of MDA and visibility required for the circle-to-land maneuver.

Note: Descent below the MDA or DH must meet the conditions stated in 14 CFR Section 91.175. (See CIRCLE-TO-LAND MANEUVER.) (See DECISION HEIGHT.) (See INSTRUMENT APPROACH PROCEDURE.) (See MINIMUM DESCENT ALTITUDE.) (See STRAIGHT-IN LANDING.)

(See VISIBILITY.) (Refer to 14 CFR Part 91.)

LANDING ROLL. The distance from the point of touchdown to the point where the aircraft can be brought to a stop or exit the runway.

- LANDING SEQUENCE. The order in which aircraft are positioned for landing. (See APPROACH SEQUENCE.)
- LAST ASSIGNED ALTITUDE. The last altitude/ flight level assigned by ATC and acknowledged by the pilot. (See MAINTAIN.) (Refer to 14 CFR Part 91.)
- LATERAL NAVIGATION (LNAV). A function of area navigation (RNAV) equipment which calculates, displays, and provides lateral guidance to a profile or path.

LATERAL SEPARATION. The lateral spacing of aircraft at the same altitude by requiring operation on different routes or in different geographical locations. (See SEPARATION.)

LDA. (See LOCALIZER TYPE DIRECTIONAL AID.) (See ICAO Term LANDING DISTANCE AVAILABLE.) (See LANDING DISTANCE AVAILABLE.)

LF. (See LOW FREQUENCY.)

LIGHTED AIRPORT. An airport where runway and obstruction lighting is available. (See AIRPORT LIGHTING.) (Refer to AIM.)

LIGHT GUN. A handheld directional light signaling device which emits a brilliant narrow beam of white, green, or red light as selected by the tower controller. The color and type of light transmitted can be used to approve or disapprove anticipated pilot actions where radio communication is not available. The light gun is used for controlling traffic operating in the vicinity of the airport and on the airport movement area. (Refer to AIM.)

LIGHT-SPORT AIRCRAFT (LSA). An FAA-registered aircraft, other than a helicopter or poweredlift, that meets certain weight and performance. Principally it is a single engine aircraft with a maximum of two seats and weighing no more than 1,430 pounds if intended for operation on water, or 1,320 pounds if not. They must be of simple design (fixed landing gear (except if intended for operations on water or a glider) piston powered, non-pressurized, with a fixed or ground adjustable propeller), Performance is also limited to a maximum airspeed in level flight of not more than 120 knots CAS, have a maximum never-exceed speed of not more than 120 knots CAS for a glider, and have a maximum stalling speed, without the use of lift-enhancing devices (VS1) of not more than 45 knots CAS. They may be certificated as either Experimental LSA or as a Special LSA aircraft. A minimum of a sport pilot certificate is required to operate light-sport aircraft." (Refer to 14 CFR Part 1, §1.1.)

LINE UP AND WAIT (LUAW). Used by ATC to inform a pilot to taxi onto the departure runway to line up and wait. It is not authorization for takeoff. It is used when takeoff clearance cannot immediately be issued because of traffic or other reasons. (See CLEARED FOR TAKEOFF.)

LOCAL AIRPORT ADVISORY (LAA). A service provided by facilities, which are located on the landing airport, have a discrete ground-to-air communication frequency or the tower frequency when the tower is closed, automated weather reporting with voice broadcasting, and a continuous ASOS/AWSS/ AWOS data display, other continuous direct reading instruments, or manual observations available to the specialist. (See AIRPORT ADVISORY AREA.)

LOCAL TRAFFIC. Aircraft operating in the traffic pattern or within sight of the tower, or aircraft known to be departing or arriving from flight in local practice areas, or aircraft executing practice instrument approaches at the airport. (See TRAF-FIC PATTERN.)

LOCALIZER. The component of an ILS which provides course guidance to the runway. (See INSTRU-MENT LANDING SYSTEM.) (See ICAO term LOCALIZER COURSE.) (Refer to AIM.) LOCALIZER COURSE [ICAO]. The locus of points, in any given horizontal plane, at which the DDM (difference in depth of modulation) is zero.

LOCALIZER OFFSET. An angular offset of the localizer from the runway extended centerline in a direction away from the no transgression zone (NTZ) that increases the normal operating zone (NOZ) width. An offset requires a 50 foot increase in DH and is not authorized for CAT II and CAT III approaches.

LOCALIZER TYPE DIRECTIONAL AID. A NAVAID used for nonprecision instrument approaches with utility and accuracy comparable to a localizer but which is not a part of a complete ILS and is not aligned with the runway. (Refer to AIM.)

- LOCALIZER TYPE DIRECTIONAL AID (LDA) PRECISION RUNWAY MONITOR (PRM) APPROACH. An approach, which includes a glideslope, used in conjunction with an ILS PRM or RNAV (GPS) PRM approach to an adjacent runway to conduct Simultaneous Offset Instrument Approaches (SOIA) to parallel runways whose centerlines are separated by less than 3,000 feet and at least 750 feet. NTZ monitoring is required to conduct these approaches. When the approach course spacing is less than 3,600 feet at the Missed Approach Point (MAP), the use of a PRM or other high update rate surveillance system in order to conduct simultaneous independent approaches is required. (See SIMULTANEOUS OFFSET INSTRUMENT APPROACH (SOIA).) (Refer to AIM)
- LOCALIZER USABLE DISTANCE. The maximum distance from the localizer transmitter at a specified altitude, as verified by flight inspection, at which reliable course information is continuously received. (Refer to AIM.)

LOCATOR [ICAO]. An LM/MF NDB used as an aid to final approach.

Note: A locator usually has an average radius of rated coverage of between 18.5 and 46.3 km (10 and 25 NM).

LONG RANGE NAVIGATION. (See LORAN.)

LONGITUDINAL SEPARATION. The longitudinal spacing of aircraft at the same altitude by a minimum distance expressed in units of time or miles. (See SEPARATION.) (Refer to AIM.)

- LORAN. An electronic navigational system by which hyperbolic lines of position are determined by measuring the difference in the time of reception of synchronized pulse signals from two fixed transmitters. Loran A operates in the 1750–1950 KHz frequency band. Loran C and D operate in the 100-110 KHz frequency band. In 2010, the U.S. Coast Guard terminated all U.S. LORAN-C transmissions.(Refer to AIM.)
- LOST COMMUNICATIONS. Loss of the ability to communicate by radio. Aircraft are sometimes referred to as NORDO (No Radio). Standard pilot procedures are specified in 14 CFR Part 91. Radar controllers issue procedures for pilots to follow in the event of lost communications during a radar approach when weather reports indicate that an aircraft will likely encounter IFR weather conditions during the approach. (Refer to 14 CFR Part 91.) (Refer AIM.)
- LOW ALTITUDE AIRWAY STRUCTURE. The network of airways serving aircraft operations up to but not including 18,000 feet MSL. (See AIRWAY.) (Refer to AIM.)

LOW ALTITUDE ALERT, CHECK YOUR ALTI-TUDE IMMEDIATELY. (See SAFETY ALERT.)

- LOW ALTITUDE ALERT SYSTEM. An automated function of the TPX-42 that alerts the controller when a Mode C transponder equipped aircraft on an IFR flight plan is below a predetermined minimum safe altitude. If requested by the pilot, Low Altitude Alert System monitoring is also available to VFR Mode C transponder equipped aircraft.
- LOW APPROACH. An approach over an airport or runway following an instrument approach or a VFR approach including the go-around maneuver where the pilot intentionally does not make contact with the runway. (Refer to AIM.)
- LOW FREQUENCY. The frequency band between 30 and 300 KHz. (Refer to AIM.)
- LPV. A type of approach with vertical guidance (APV) based on WAAS, published on RNAV (GPS) approach charts. This procedure takes advantage of the precise lateral guidance available from WAAS. The minima is published as a decision altitude (DA).

LUAW. (See LINE UP AND WAIT.)

Μ

MAA. (See MAXIMUM AUTHORIZED ALTITUDE.)

MACH NUMBER. The ratio of true airspeed to the speed of sound; e.g., MACH .82, MACH 1.6. (See AIRSPEED.)

MACH TECHNIQUE [ICAO]. Describes a control technique used by air traffic control whereby turbojet aircraft operating successively along suitable routes are cleared to maintain appropriate MACH numbers for a relevant portion of the en route phase of flight. The principle objective is to achieve improved utilization of the airspace and to ensure that separation between successive aircraft does not decrease below the established minima.

MAHWP. Missed Approach Holding Waypoint

MAINTAIN.

- a. Concerning altitude/flight level, the term means to remain at the altitude/flight level specified. The phrase "climb and" or "descend and" normally precedes "maintain" and the altitude assignment; e.g., "descend and maintain 5,000."
- b. Concerning other ATC instructions, the term is used in its literal sense; e.g., maintain VFR.
- MAINTENANCE PLANNING FRICTION LEVEL. The friction level specified in AC 150/5320-12, Measurement, Construction, and Maintenance of Skid Resistant Airport Pavement Surfaces, which represents the friction value below which the runway pavement surface remains acceptable for any category or class of aircraft operations but which is beginning to show signs of deterioration. This value will vary depending on the particular friction measurement equipment used.
- *MAKE SHORT APPROACH*. Used by ATC to inform a pilot to alter his/her traffic pattern so as to make a short final approach. (See TRAFFIC PATTERN.)

MAN PORTABLE AIR DEFENSE SYSTEMS (MANPADS). MANPADS are lightweight, shoulder-launched, missile systems used to bring down aircraft and create mass casualties. The potential for MANPADS use against airborne aircraft is real and requires familiarity with the subject. Terrorists choose MANPADS because the weapons are low cost, highly mobile, require minimal set-up time, and are easy to use and maintain. Although the weapons have limited range, and their accuracy is affected by poor visibility and adverse weather, they can be fired from anywhere on land or from boats where there is unrestricted visibility to the target.

- MANDATORY ALTITUDE. An altitude depicted on an instrument Approach Procedure Chart requiring the aircraft to maintain altitude at the depicted value.
- MANPADS. (See MAN PORTABLE AIR DEFENSE SYSTEMS.)

MAP. (See MISSED APPROACH POINT.)

- MARKER BEACON. An electronic navigation facility transmitting a 75 MHz vertical fan or boneshaped radiation pattern. Marker beacons are identified by their modulation frequency and keying code, and when received by compatible airborne equipment, indicate to the pilot, both aurally and visually, that he/she is passing over the facility. (See INNER MARKER.) (See MIDDLE MARKER.) (See OUTER MARKER.) (Refer to AIM.)
- MARSA. (See MILITARY AUTHORITY ASSUMES RESPONSIBILITY FOR SEPARATION OF AIRCRAFT.)

MAWP. Missed Approach Waypoint

- MAXIMUM AUTHORIZED ALTITUDE. A published altitude representing the maximum usable altitude or flight level for an airspace structure or route segment. It is the highest altitude on a Federal airway, jet route, area navigation low or high route, or other direct route for which an MEA is designated in 14 CFR Part 95 at which adequate reception of navigation aid signals is assured.
- *MAYDAY*. The international radiotelephony distress signal. When repeated three times, it indicates imminent and grave danger and that immediate assistance is requested. (See PAN-PAN.) (Refer to AIM.)
- MCA. (See MINIMUM CROSSING ALTITUDE.)
- MDA. (See MINIMUM DESCENT ALTITUDE.)

MEA. (See MINIMUM EN ROUTE IFR ALTITUDE.)

- MEARTS. (See MICRO-EN ROUTE AUTOMAT-ED RADAR TRACKING SYSTEM.)
- METEOROLOGICAL IMPACT STATEMENT. An unscheduled planning forecast describing conditions expected to begin within 4 to 12 hours which may impact the flow of air traffic in a specific center's (ARTCC) area.

- METER FIX ARC. A semicircle, equidistant from a meter fix, usually in low altitude relatively close to the meter fix, used to help CTAS/HOST calculate a meter time, and determine appropriate sector meter list assignments for aircraft not on an established arrival route or assigned a meter fix.
- METER FIX TIME/SLOT TIME. A calculated time to depart the meter fix in order to cross the vertex at the ACLT. This time reflects descent speed adjustment and any applicable time that must be absorbed prior to crossing the meter fix.
- METER LIST. (See ARRIVAL SECTOR ADVI-SORY LIST.)
- METER LIST DISPLAY INTERVAL. A dynamic parameter which controls the number of minutes prior to the flight plan calculated time of arrival at the meter fix for each aircraft, at which time the TCLT is frozen and becomes an ACLT; i.e., the VTA is updated and consequently the TCLT modified as appropriate until frozen at which time updating is suspended and an ACLT is assigned. When frozen, the flight entry is inserted into the arrival sector's meter list for display on the sector PVD/ MDM. MLDI is used if filed true airspeed is less than or equal to freeze speed parameters (FSPD).
- METERING. A method of time-regulating arrival traffic flow into a terminal area so as not to exceed a predetermined terminal acceptance rate.
- METERING AIRPORTS. Airports adapted for metering and for which optimum flight paths are defined. A maximum of 15 airports may be adapted.
- METERING FIX. A fix along an established route from over which aircraft will be metered prior to entering terminal airspace. Normally, this fix should be established at a distance from the airport which will facilitate a profile descent 10,000 feet above airport elevation (AAE) or above.
- METERING POSITION(S). Adapted PVDs/MDMs and associated "D" positions eligible for display of a metering position list. A maximum of four PVDs/ MDMs may be adapted.
- METERING POSITION LIST. An ordered list of data on arrivals for a selected metering airport displayed on a metering position PVD/MDM.
- MFT. (See METER FIX TIME/SLOT TIME.)
- MHA. (See MINIMUM HOLDING ALTITUDE.) MIA. (See MINIMUM IFR ALTITUDES.)

- MICROBURST. A small downburst with outbursts of damaging winds extending 2.5 miles or less. In spite of its small horizontal scale, an intense microburst could induce wind speeds as high as 150 knots (Refer to AIM.)
- MICRO-EN ROUTE AUTOMATED RADAR TRACKING SYSTEM (MEARTS). An automated radar and radar beacon tracking system capable of employing both short-range (ASR) and long-range (ARSR) radars. This microcomputer driven system provides improved tracking, continuous data recording, and use of full digital radar displays.
- MICROWAVE LANDING SYSTEM. A precision instrument approach system operating in the microwave spectrum which normally consists of the following components:
 - a. Azimuth Station.
 - b. Elevation Station.
 - c. Precision Distance Measuring Equipment.
 - (See MLS CATEGORIES.)
- MID RVR. (See VISIBILITY.)
- MIDDLE COMPASS LOCATOR. (See COMPASS LOCATOR.)
- MIDDLE MARKER. A marker beacon that defines a point along the glideslope of an ILS normally located at or near the point of decision height (ILS Category I). It is keyed to transmit alternate dots and dashes, with the alternate dots and dashes keyed at the rate of 95 dot/dash combinations per minute on a 1300 Hz tone, which is received aurally and visually by compatible airborne equipment. (See INSTRUMENT LANDING SYSTEM.) (See MARKER BEACON.) (Refer to AIM.)
- MILES-IN-TRAIL. A specified distance between aircraft, normally, in the same stratum associated with the same destination or route of flight.
- MILITARY AUTHORITY ASSUMES RESPON-SIBILITY FOR SEPARATION OF AIRCRAFT. A condition whereby the military services involved assume responsibility for separation between participating military aircraft in the ATC system. It is used only for required IFR operations which are specified in letters of agreement or other appropriate FAA or military documents.
- MILITARY LANDING ZONE. A landing strip used exclusively by the military for training. A military landing zone does not carry a runway designation.
- MILITARY OPERATIONS AREA. (See SPECIAL USE AIRSPACE.)

MILITARY TRAINING ROUTES. Airspace of defined vertical and lateral dimensions established for the conduct of military flight training at airspeeds in excess of 250 knots IAS. (See IFR MILITARY TRAINING ROUTES.) (See VFR MILITARY TRAINING ROUTES.)

MINIMA. (See MINIMUMS.)

MINIMUM CROSSING ALTITUDE. The lowest altitude at certain fixes at which an aircraft must cross when proceeding in the direction of a higher minimum en route IFR altitude (MEA). (See MINI-MUM EN ROUTE IFR ALTITUDE.)

MINIMUM DESCENT ALTITUDE. The lowest altitude, expressed in feet above mean sea level, to which descent is authorized on final approach or during circle-to-land maneuvering in execution of a standard instrument approach procedure where no electronic glideslope is provided. (See NONPRECI-SION APPROACH PROCEDURE.)

- MINIMUM EN ROUTE IFR ALTITUDE (MEA). The lowest published altitude between radio fixes which assures acceptable navigational signal coverage and meets obstacle clearance requirements between those fixes. The MEA prescribed for a Federal airway or segment thereof, area navigation low or high route, or other direct route applies to the entire width of the airway, segment, or route between the radio fixes defining the airway, segment, or route. (Refer to 14 CFR Part 91.) (Refer to 14 CFR Part 95.) (Refer to AIM.)
- MINIMUM FRICTION LEVEL. The friction level specified in AC 150/5320-12, Measurement, Construction, and Maintenance of Skid Resistant Airport Pavement Surfaces, that represents the minimum recommended wet pavement surface friction value for any turbojet aircraft engaged in LAHSO. This value will vary with the particular friction measurement equipment used.

MINIMUM FUEL. Indicates that an aircraft's fuel supply has reached a state where, upon reaching the destination, it can accept little or no delay. This is not an emergency situation but merely indicates an emergency situation is possible should any undue delay occur. (Refer to AIM.)

MINIMUM HOLDING ALTITUDE. The lowest altitude prescribed for a holding pattern which assures navigational signal coverage, communications, and meets obstacle clearance requirements. MINIMUM IFR ALTITUDES (MIA). Minimum altitudes for IFR operations as prescribed in 14 CFR Part 91. These altitudes are published on aeronautical charts and prescribed in 14 CFR Part 95 for airways and routes, and in 14 CFR Part 97 for standard instrument approach procedures. If no applicable minimum altitude is prescribed in 14 CFR Part 95 or 14 CFR Part 97, the following minimum IFR altitude applies:

- a. In designated mountainous areas, 2,000 feet above the highest obstacle within a horizontal distance of 4 nautical miles from the course to be flown; or
- b. Other than mountainous areas, 1,000 feet above the highest obstacle within a horizontal distance of 4 nautical miles from the course to be flown; or
- c. As otherwise authorized by the Administrator or assigned by ATC.

(See MINIMUM CROSSING ALTITUDE.) (See MINIMUM EN ROUTE IFR ALTITUDE.) (See MINIMUM OBSTRUCTION CLEAR-ANCE ALTITUDE.) (See MINIMUM SAFE ALTITUDE.) (See MINIMUM VECTORING ALTITUDE.) (Refer to 14 CFR Part 91.)

- MINIMUM NAVIGATION PERFORMANCE SPECIFICATION. A set of standards which require aircraft to have a minimum navigation performance capability in order to operate in MNPS designated airspace. In addition, aircraft must be certified by their State of Registry for MNPS operation.
- MINIMUM NAVIGATION PERFORMANCE SPECIFICATION AIRSPACE. Designated airspace in which MNPS procedures are applied between MNPS certified and equipped aircraft. Under certain conditions, non-MNPS aircraft can operate in MNPSA. However, standard oceanic separation minima is provided between the non-MNPS aircraft and other traffic. Currently, the only designated MNPSA is described as follows:
 - a. Between FL 285 and FL 420;
 - b. Between latitudes 27°N and the North Pole;
 - c. In the east, the eastern boundaries of the CTAs Santa Maria Oceanic, Shanwick Oceanic, and Reykjavik;
 - d. In the west, the western boundaries of CTAs Reykjavik and Gander Oceanic and New York Oceanic excluding the area west of 60°W and south of 38°30'N.

MINIMUM OBSTRUCTION CLEARANCE

- ALTITUDE (MOCA). The lowest published altitude in effect between radio fixes on VOR airways, off-airway routes, or route segments which meets obstacle clearance requirements for the entire route segment and which assures acceptable navigational signal coverage only within 25 statute (22 nautical) miles of a VOR. (Refer to 14 CFR Part 91.) (Refer to 14 CFR Part 95.)
- MINIMUM RECEPTION ALTITUDE. The lowest altitude at which an intersection can be determined. (Refer to 14 CFR Part 95.)
- MINIMUM SAFE ALTITUDE.
 - a. The minimum altitude specified in 14 CFR Part 91 for various aircraft operations.
 - b. Altitudes depicted on approach charts which provide at least 1,000 feet of obstacle clearance for emergency use within a specified distance from the navigation facility upon which a procedure is predicated. These altitudes will be identified as Minimum Sector Altitudes or Emergency Safe Altitudes and are established as follows:
 - 1. Minimum Sector Altitudes. Altitudes depicted on approach charts which provide at least 1,000 feet of obstacle clearance within a 25-mile radius of the navigation facility upon which the procedure is predicated. Sectors depicted on approach charts must be at least 90 degrees in scope. These altitudes are for emergency use only and do not necessarily assure acceptable navigational signal coverage. (See ICAO term Minimum Sector Altitude.)
 - 2. Emergency Safe Altitudes. Altitudes depicted on approach charts which provide at least 1,000 feet of obstacle clearance in nonmountainous areas and 2,000 feet of obstacle clearance in designated mountainous areas within a 100mile radius of the navigation facility upon which the procedure is predicated and normally used only in military procedures. These altitudes are identified on published procedures as "Emergency Safe Altitudes."
- MINIMUM SAFE ALTITUDE WARNING. A function of the ARTS III computer that aids the controller by alerting him/her when a tracked Mode C equipped aircraft is below or is predicted by the computer to go below a predetermined minimum safe altitude. (Refer to AIM.)

- MINIMUM SECTOR ALTITUDE [ICAO]. The lowest altitude which may be used under emergency conditions which will provide a minimum clearance of 300 m (1,000 feet) above all obstacles located in an area contained within a sector of a circle of 46 km (25 NM) radius centered on a radio aid to navigation.
- MINIMUMS. Weather condition requirements established for a particular operation or type of operation; e.g., IFR takeoff or landing, alternate airport for IFR flight plans, VFR flight, etc. (See IFR CONDI-TIONS.) (See IFR TAKEOFF MINIMUMS AND DEPARTURE PROCEDURES.) (See LANDING MINIMUMS.) (See VFR CONDITIONS.) (Refer to 14 CFR Part 91.) (Refer to AIM.)
- MINIMUM VECTORING ALTITUDE (MVA). The lowest MSL altitude at which an IFR aircraft will be vectored by a radar controller, except as otherwise authorized for radar approaches, departures, and missed approaches. The altitude meets IFR obstacle clearance criteria. It may be lower than the published MEA along an airway or J-route segment. It may be utilized for radar vectoring only upon the controller's determination that an adequate radar return is being received from the aircraft being controlled. Charts depicting minimum vectoring altitudes are normally available only to the controllers and not to pilots. (Refer to AIM.)
- MINUTES-IN-TRAIL. A specified interval between aircraft expressed in time. This method would more likely be utilized regardless of altitude.
- MIS. (See METEOROLOGICAL IMPACT STATEMENT.)

MISSED APPROACH.

- a. A maneuver conducted by a pilot when an instrument approach cannot be completed to a landing. The route of flight and altitude are shown on instrument approach procedure charts. A pilot executing a missed approach prior to the Missed Approach Point (MAP) must continue along the final approach to the MAP.
- b. A term used by the pilot to inform ATC that he/ she is executing the missed approach.
- c. At locations where ATC radar service is provided, the pilot should conform to radar vectors when provided by ATC in lieu of the published missed approach procedure.
- (See MISSED APPROACH POINT.) (Refer to AIM.)

- MISSED APPROACH POINT. A point prescribed in each instrument approach procedure at which a missed approach procedure shall be executed if the required visual reference does not exist. (See MISSED APPROACH.) (See SEGMENTS OF AN INSTRUMENT APPROACH PROCEDURE.)
- MISSED APPROACH PROCEDURE [ICAO]. The procedure to be followed if the approach cannot be continued.
- MISSED APPROACH SEGMENT. (See SEG-MENTS OF AN INSTRUMENT APPROACH PROCEDURE.)

MLDI. (See METER LIST DISPLAY INTERVAL.)

MLS. (See MICROWAVE LANDING SYSTEM.)

MLS CATEGORIES.

- a. MLS Category I. An MLS approach procedure which provides for an approach to a height above touchdown of not less than 200 feet and a runway visual range of not less than 1,800 feet.
- b. MLS Category II. Undefined until data gathering/ analysis completion.
- c. MLS Category III. Undefined until data gathering/analysis completion.
- MM. (See MIDDLE MARKER.)
- MNPS. (See MINIMUM NAVIGATION PERFOR-MANCE SPECIFICATION.)
- MNPSA. (See MINIMUM NAVIGATION PER-FORMANCE–SPECIFICATION AIRSPACE.)
- MOA. (See MILITARY OPERATIONS AREA.)
- MOCA. (See MINIMUM OBSTRUCTION CLEARANCE ALTITUDE.)
- MODE. The letter or number assigned to a specific pulse spacing of radio signals transmitted or received by ground interrogator or airborne transponder components of the Air Traffic Control Radar Beacon System (ATCRBS). Mode A (military Mode 3) and Mode C (altitude reporting) are used in air traffic control. (See INTERROGATOR.) (See RADAR.) (See TRANSPONDER.) (See ICAO term MODE.) (Refer to AIM.)
- MODE (SSR MODE) [ICAO]. The letter or number assigned to a specific pulse spacing of the interrogation signals transmitted by an interrogator. There are 4 modes, A, B, C and D specified in Annex 10, corresponding to four different interrogation pulse spacings.

MODE C INTRUDER ALERT. A function of certain air traffic control automated systems designed to alert radar controllers to existing or pending situations between a tracked target (known IFR or VFR aircraft) and an untracked target (unknown IFR or VFR aircraft) that requires immediate attention/ action. (See CONFLICT ALERT.)

MONITOR. (When used with communication transfer) listen on a specific frequency and stand by for instructions. Under normal circumstances do not establish communications.

- MONITOR ALERT (MA). A function of the TFMS that provides traffic management personnel with a tool for predicting potential capacity problems in individual operational sectors. The MA is an indication that traffic management personnel need to analyze a particular sector for actual activity and to determine the required action(s), if any, needed to control the demand.
- MONITOR ALERT PARAMETER (MAP). The number designated for use in monitor alert processing by the TFMS. The MAP is designated for each operational sector for increments of 15 minutes.
- MOSAIC/MULTI-SENSOR MODE. Accepts positional data from multiple radar or ADS-B sites. Targets are displayed from a single source within a radar sort box according to the hierarchy of the sources assigned.
- MOVEMENT AREA. The runways, taxiways, and other areas of an airport/heliport which are utilized for taxiing/hover taxiing, air taxiing, takeoff, and landing of aircraft, exclusive of loading ramps and parking areas. At those airports/heliports with a tower, specific approval for entry onto the movement area must be obtained from ATC. (See ICAO term MOVEMENT AREA.)
- MOVEMENT AREA [ICAO]. That part of an aerodrome to be used for the takeoff, landing and taxiing of aircraft, consisting of the maneuvering area and the apron(s).
- MOVING TARGET INDICATOR. An electronic device which will permit radar scope presentation only from targets which are in motion. A partial remedy for ground clutter.

MRA. (See MINIMUM RECEPTION ALTITUDE.)

- MSA. (See MINIMUM SAFE ALTITUDE.)
- MSAW. (See MINIMUM SAFE ALTITUDE WARNING.)

MTI. (See MOVING TARGET INDICATOR.)

MTR. (See MILITARY TRAINING ROUTES.)

- MULTICOM. A mobile service not open to public correspondence used to provide communications essential to conduct the activities being performed by or directed from private aircraft.
- MULTIPLE RUNWAYS. The utilization of a dedicated arrival runway(s) for departures and a dedicated departure runway(s) for arrivals when feasible to reduce delays and enhance capacity.
- MVA. (See MINIMUM VECTORING ALTITUDE.)

Ν

NAS. (See NATIONAL AIRSPACE SYSTEM.)

- NATIONAL AIRSPACE SYSTEM. The common network of U.S. airspace; air navigation facilities, equipment and services, airports or landing areas; aeronautical charts, information and services; rules, regulations and procedures, technical information, and manpower and material. Included are system components shared jointly with the military.
- NATIONAL BEACON CODE ALLOCATION PLAN AIRSPACE. Airspace over United States territory located within the North American continent between Canada and Mexico, including adjacent territorial waters outward to about boundaries of oceanic control areas (CTA)/Flight Information Regions (FIR). (See FLIGHT INFORMATION REGION.)
- NATIONAL FLIGHT DATA CENTER. A facility in Washington D.C., established by FAA to operate a central aeronautical information service for the collection, validation, and dissemination of aeronautical data in support of the activities of government, industry, and the aviation community. The information is published in the National Flight Data Digest. (See NATIONAL FLIGHT DATA DIGEST.)
- NATIONAL FLIGHT DATA DIGEST. A daily (except weekends and Federal holidays) publication of flight information appropriate to aeronautical charts, aeronautical publications, Notices to Airmen, or other media serving the purpose of providing operational flight data essential to safe and efficient aircraft operations.
- NATIONAL SEARCH AND RESCUE PLAN. An interagency agreement which provides for the effective utilization of all available facilities in all types of search and rescue missions.

NAVAID. (See NAVIGATIONAL AID.)

NAVAID CLASSES. VOR, VORTAC, and TACAN aids are classed according to their operational use. The three classes of NAVAIDs are:

- The three classes of INAVAIDS
- a. T. Terminal.
- b. L. Low altitude.
- c. h. High altitude.

Note: The normal service range for T, L, and H class aids is found in the AIM. Certain operational requirements make it necessary to use some of these aids at greater service ranges than specified. Extended range is made possible through flight inspection determinations. Some aids also have lesser service range due to location, terrain, frequency protection, etc. Restrictions to service range are listed in Airport/Facility Directory.

- NAVIGABLE AIRSPACE. Airspace at and above the minimum flight altitudes prescribed in the CFRs including airspace needed for safe takeoff and landing. (Refer to 14 CFR Part 91.)
- NAVIGATION REFERENCE SYSTEM (NRS). The NRS is a system of waypoints developed for use within the United States for flight planning and navigation without reference to ground based navigational aids. The NRS waypoints are located in a grid pattern along defined latitude and longitude lines. The initial use of the NRS will be in the high altitude environment in conjunction with the High Altitude Redesign initiative. The NRS waypoints are intended for use by aircraft capable of point-to-point navigation.
- NAVIGATION SPECIFICATION [ICAO]. A set of aircraft and flight crew requirements needed to support performance-based navigation operations within a defined airspace. There are two kinds of navigation specifications:
 - a. RNP specification. A navigation specification based on area navigation that includes the requirement for performance monitoring and alerting, designated by the prefix RNP; e.g., RNP 4, RNP APCH.
 - b. RNAV specification. A navigation specification based on area navigation that does not include the requirement for performance monitoring and alerting, designated by the prefix RNAV; e.g., RNAV 5, RNAV 1.

Note: The Performance-based Navigation Manual (Doc 9613), Volume II contains detailed guidance on navigation specifications.

NAVIGATIONAL AID. Any visual or electronic device airborne or on the surface which provides point-to-point guidance information or position data to aircraft in flight. (See AIR NAVIGATION FACILITY.)

NBCAP AIRSPACE. (See NATIONAL BEACON CODE ALLOCATION PLAN AIRSPACE.)

NDB. (See NONDIRECTIONAL BEACON.)

NEGATIVE. "No," or "permission not granted," or "that is not correct."

NEGATIVE CONTACT. Used by pilots to inform ATC that:

- a. Previously issued traffic is not in sight. It may be followed by the pilot's request for the controller to provide assistance in avoiding the traffic.
- b. They were unable to contact ATC on a particular frequency.

NFDC. (See NATIONAL FLIGHT DATA CENTER.)

NFDD. (See NATIONAL FLIGHT DATA DIGEST.)

NIGHT. The time between the end of evening civil twilight and the beginning of morning civil twilight, as published in the Air Almanac, converted to local time. (See ICAO term NIGHT.)

NIGHT [ICAO]. The hours between the end of evening civil twilight and the beginning of morning civil twilight or such other period between sunset and sunrise as may be specified by the appropriate authority.

Note: Civil twilight ends in the evening when the center of the sun's disk is 6 degrees below the horizon and begins in the morning when the center of the sun's disk is 6 degrees below the horizon.

NO GYRO APPROACH. A radar approach/vector provided in case of a malfunctioning gyro-compass or directional gyro. Instead of providing the pilot with headings to be flown, the controller observes the radar track and issues control instructions "turn right/left" or "stop turn" as appropriate. (Refer to AIM.)

NO GYRO VECTOR. (See NO GYRO APPROACH.)

NO TRANSGRESSION ZONE (NTZ). The NTZ is a 2,000 foot wide zone, located equidistant between parallel runway final approach courses in which flight is not allowed. NONAPPROACH CONTROL TOWER. Authorizes aircraft to land or takeoff at the airport controlled by the tower or to transit the Class D airspace. The primary function of a nonapproach control tower is the sequencing of aircraft in the traffic pattern and on the landing area. Nonapproach control towers also separate aircraft operating under instrument flight rules clearances from approach controls and centers. They provide ground control services to aircraft, vehicles, personnel, and equipment on the airport movement area.

NONCOMMON ROUTE/PORTION. That segment of a North American Route between the inland navigation facility and a designated North American terminal.

NONCOMPOSITE SEPARATION. Separation in accordance with minima other than the composite separation minimum specified for the area concerned.

NONDIRECTIONAL BEACON. An L/MF or UHF radio beacon transmitting nondirectional signals whereby the pilot of an aircraft equipped with direction finding equipment can determine his/her bearing to or from the radio beacon and "home" on or track to or from the station. When the radio beacon is installed in conjunction with the Instrument Landing System marker, it is normally called a Compass Locator. (See AUTOMATIC DIREC-TION FINDER.) (See COMPASS LOCATOR.)

NONMOVEMENT AREAS. Taxiways and apron (ramp) areas not under the control of air traffic.

NONPRECISION APPROACH. (See NONPRECI-SION APPROACH PROCEDURE.)

NONPRECISION APPROACH PROCEDURE. A standard instrument approach procedure in which no electronic glideslope is provided; e.g., VOR, TACAN, NDB, LOC, ASR, LDA, or SDF approaches.

- NONRADAR. Precedes other terms and generally means without the use of radar, such as:
 - a. Nonradar Approach. Used to describe instrument approaches for which course guidance on final approach is not provided by ground-based precision or surveillance radar. Radar vectors to the final approach course may or may not be provided by ATC. Examples of nonradar approaches are VOR, NDB, TACAN, and ILS/MLS approaches. (See FINAL APPROACH COURSE.) (See FINAL APPROACH-IFR.) (See INSTRUMENT APPROACH PROCEDURE.) (See RADAR APPROACH.)

- b. Nonradar Approach Control. An ATC facility providing approach control service without the use of radar. (See APPROACH CONTROL FACIL-ITY.) (See APPROACH CONTROL SERVICE.)
- c. Nonradar Arrival. An aircraft arriving at an airport without radar service or at an airport served by a radar facility and radar contact has not been established or has been terminated due to a lack of radar service to the airport. (See RADAR ARRIVAL.) (See RADAR SERVICE.)
- d. Nonradar Route. A flight path or route over which the pilot is performing his/her own navigation. The pilot may be receiving radar separation, radar monitoring, or other ATC services while on a nonradar route. (See RADAR ROUTE.)
- e. Nonradar Separation. The spacing of aircraft in accordance with established minima without the use of radar; e.g., vertical, lateral, or longitudinal separation. (See RADAR SEPARATION.) (See ICAO term NONRADAR SEPARATION.)
- NONRADAR SEPARATION [ICAO]. The separation used when aircraft position information is derived from sources other than radar.
- NON-RESTRICTIVE ROUTING (NRR). Portions of a proposed route of flight where a user can flight plan the most advantageous flight path with no requirement to make reference to ground-based NAVAIDs.

NOPAC. (See NORTH PACIFIC.)

- *NORDO* (No Radio). Aircraft that cannot or do not communicate by radio when radio communication is required are referred to as "NORDO." (See LOST COMMUNICATIONS.)
- NORMAL OPERATING ZONE (NOZ). The NOZ is the operating zone within which aircraft flight remains during normal independent simultaneous parallel ILS approaches.
- NORTH AMERICAN ROUTE. A numerically coded route preplanned over existing airway and route systems to and from specific coastal fixes serving the North Atlantic. North American Routes consist of the following:
 - a. Common Route/Portion. That segment of a North American Route between the inland navigation facility and the coastal fix.
 - b. Noncommon Route/Portion. That segment of a North American Route between the inland navigation facility and a designated North American terminal.
 - c. Inland Navigation Facility. A navigation aid on a North American Route at which the common

route and/or the noncommon route begins or ends.

- d. Coastal Fix. A navigation aid or intersection where an aircraft transitions between the domestic route structure and the oceanic route structure.
- NORTH AMERICAN ROUTE PROGRAM (NRP). The NRP is a set of rules and procedures which are designed to increase the flexibility of user flight planning within published guidelines.
- NORTH MARK. A beacon data block sent by the host computer to be displayed by the ARTS on a 360 degree bearing at a locally selected radar azimuth and distance. The North Mark is used to ensure correct range/azimuth orientation during periods of CENRAP.
- NORTH PACIFIC. An organized route system between the Alaskan west coast and Japan.
- NOTAM. (See NOTICE TO AIRMEN.)
- NOTAM [ICAO]. A notice containing information concerning the establishment, condition or change in any aeronautical facility, service, procedure or hazard, the timely knowledge of which is essential to personnel concerned with flight operations.
 - a. I Distribution. Distribution by means of telecommunication.
 - b. II Distribution. Distribution by means other than telecommunications.
- NOTICE TO AIRMEN. A notice containing information (not known sufficiently in advance to publicize by other means) concerning the establishment, condition, or change in any component (facility, service, or procedure of, or hazard in the National Airspace System) the timely knowledge of which is essential to personnel concerned with flight operations.
 - a. NOTAM(D). A NOTAM given (in addition to local dissemination) distant dissemination beyond the area of responsibility of the Flight Service Station. These NOTAMs will be stored and available until canceled.
 - b. FDC NOTAM. A NOTAM regulatory in nature, transmitted by USNOF and given system wide dissemination.

(See ICAO term NOTAM.)

NOTICES TO AIRMEN PUBLICATION. A publication issued every 28 days, designed primarily for the pilot, which contains current NOTAM information considered essential to the safety of flight as well as supplemental data to other aeronautical publications. The contraction NTAP is used in NOTAM text. (See NOTICE TO AIRMEN.)

NRR. (See NON-RESTRICTIVE ROUTING.)

NRS. (See NAVIGATION REFERENCE SYSTEM.)

NTAP. (See NOTICES TO AIRMEN PUBLICATION.)

NUMEROUS TARGETS VICINITY (LOCATION). A traffic advisory issued by ATC to advise pilots that targets on the radar scope are too numerous to issue individually. (See TRAFFIC ADVISORIES.)

0

- OBSTACLE. An existing object, object of natural growth, or terrain at a fixed geographical location or which may be expected at a fixed location within a prescribed area with reference to which vertical clearance is or must be provided during flight operation.
- OBSTACLE DEPARTURE PROCEDURE (ODP). A preplanned instrument flight rule (IFR) departure procedure printed for pilot use in textual or graphic form to provide obstruction clearance via the least onerous route from the terminal area to the appropriate en route structure. ODPs are recommended for obstruction clearance and may be flown without ATC clearance unless an alternate departure procedure (SID or radar vector) has been specifically assigned by ATC. (See IFR TAKEOFF MINI-MUMS AND DEPARTURE PROCEDURES.) (See STANDARD INSTRUMENT DEPAR-TURES.) (Refer to AIM.)
- OBSTACLE FREE ZONE. The OFZ is a three dimensional volume of airspace which protects for the transition of aircraft to and from the runway. The OFZ clearing standard precludes taxiing and parked airplanes and object penetrations, except for frangible NAVAID locations that are fixed by function. Additionally, vehicles, equipment, and personnel may be authorized by air traffic control to enter the area using the provisions of FAAO JO 7110.65, Para 3-1-5, VEHICLES/EQUIPMENT/PERSON-NEL ON RUNWAYS. The runway OFZ and when applicable, the inner-approach OFZ, and the innertransitional OFZ, comprise the OFZ.
 - a. Runway OFZ. The runway OFZ is a defined volume of airspace centered above the runway. The runway OFZ is the airspace above a surface whose elevation at any point is the same as the elevation of the nearest point on the runway centerline. The runway OFZ extends 200 feet beyond each end of the runway. The width is as follows:

- 1. For runways serving large airplanes, the greater of: (a) 400 feet, or (b) 180 feet, plus the wingspan of the most demanding airplane, plus 20 feet per 1,000 feet of airport elevation.
- 2. For runways serving only small airplanes: (a) 300 feet for precision instrument runways.
 (b) 250 feet for other runways serving small airplanes with approach speeds of 50 knots, or more. (c) 120 feet for other runways serving small airplanes with approach speeds of less than 50 knots.
- b. Inner-approach OFZ. The inner-approach OFZ is a defined volume of airspace centered on the approach area. The inner-approach OFZ applies only to runways with an approach lighting system. The inner-approach OFZ begins 200 feet from the runway threshold at the same elevation as the runway threshold and extends 200 feet beyond the last light unit in the approach lighting system. The width of the inner-approach OFZ is the same as the runway OFZ and rises at a slope of 50 (horizontal) to 1 (vertical) from the beginning.
- c. Inner-transitional OFZ. The inner transitional surface OFZ is a defined volume of airspace along the sides of the runway and inner-approach OFZ and applies only to precision instrument runways. The inner-transitional surface OFZ slopes 3 (horizontal) to 1 (vertical) out from the edges of the runway OFZ and inner-approach OFZ to a height of 150 feet above the established airport elevation. (Refer to AC 150/5300-13, Chapter 3.)
- (Refer to FAAO JO 7110.65, Para 3-1-5, VEHI-CLES/EQUIPMENT/PERSONNEL ON RUNWAYS.)
- OBSTRUCTION. Any object/obstacle exceeding the obstruction standards specified by 14 CFR Part 77, Subpart C.
- OBSTRUCTION LIGHT. A light or one of a group of lights, usually red or white, frequently mounted on a surface structure or natural terrain to warn pilots of the presence of an obstruction.
- OCEANIC AIRSPACE. Airspace over the oceans of the world, considered international airspace, where oceanic separation and procedures per the International Civil Aviation Organization are applied. Responsibility for the provisions of air traffic control service in this airspace is delegated to various countries, based generally upon geographic proximity and the availability of the required resources.
- OCEANIC DISPLAY AND PLANNING SYSTEM. An automated digital display system which provides flight data processing, conflict probe, and situation display for oceanic air traffic control.

OCEANIC NAVIGATIONAL ERROR REPORT. A report filed when an aircraft exiting oceanic airspace has been observed by radar to be off course. ONER reporting parameters and procedures are contained in FAAO 7110.82, Monitoring of Navigational Performance In Oceanic Areas.

OCEANIC PUBLISHED ROUTE. A route established in international airspace and charted or described in flight information publications, such as Route Charts, DOD Enroute Charts, Chart Supplements, NOTAMs, and Track Messages.

OCEANIC TRANSITION ROUTE. An ATS route established for the purpose of transitioning aircraft to/from an organized track system.

ODAPS. (See OCEANIC DISPLAY AND PLAN-NING SYSTEM.)

ODP. (See OBSTACLE DEPARTURE PROCEDURE.)

OFF COURSE. A term used to describe a situation where an aircraft has reported a position fix or is observed on radar at a point not on the ATCapproved route of flight.

OFF-ROUTE VECTOR. A vector by ATC which takes an aircraft off a previously assigned route. Altitudes assigned by ATC during such vectors provide required obstacle clearance.

OFFSET PARALLEL RUNWAYS. Staggered runways having centerlines which are parallel.

OFFSHORE/CONTROL AIRSPACE AREA. That portion of airspace between the U.S. 12 NM limit and the oceanic CTA/FIR boundary within which air traffic control is exercised. These areas are established to provide air traffic control services. Offshore/Control Airspace Areas may be classified as either Class A airspace or Class E airspace.

OFT. (See OUTER FIX TIME.)

OM. (See OUTER MARKER.)

ON COURSE.

- a. Used to indicate that an aircraft is established on the route centerline.
- b. Used by ATC to advise a pilot making a radar approach that his/her aircraft is lined up on the final approach course. (See ON-COURSE INDICATION.)

ON-COURSE INDICATION. An indication on an instrument, which provides the pilot a visual means of determining that the aircraft is located on the centerline of a given navigational track, or an indication on a radar scope that an aircraft is on a given track. ONE-MINUTE WEATHER. The most recent one minute updated weather broadcast received by a pilot from an uncontrolled airport ASOS/AWSS/ AWOS.

ONER. (See OCEANIC NAVIGATIONAL ERROR REPORT.)

OPERATIONAL. (See DUE REGARD.)

OPERATIONS SPECIFICATIONS [ICAO]. The authorizations, conditions and limitations associated with the air operator certificate and subject to the conditions in the operations manual.

OPPOSITE DIRECTION AIRCRAFT. Aircraft are operating in opposite directions when:

- a. They are following the same track in reciprocal directions; or
- b. Their tracks are parallel and the aircraft are flying in reciprocal directions; or
- c. Their tracks intersect at an angle of more than 135°.

OPTION APPROACH. An approach requested and conducted by a pilot which will result in either a touch-and-go, missed approach, low approach, stop. and-go, or full stop landing. (See CLEARED FOR THE OPTION.) (Refer to AIM.)

ORGANIZED TRACK SYSTEM. A series of ATS routes which are fixed and charted; i.e., CEP, NOPAC, or flexible and described by NOTAM; i.e., NAT TRACK MESSAGE.

OROCA. An off-route altitude which provides obstruction clearance with a 1,000 foot buffer in nonmountainous terrain areas and a 2,000 foot buffer in designated mountainous areas within the United States. This altitude may not provide signal coverage from ground-based navigational aids, air traffic control radar, or communications coverage.

OTR. (See OCEANIC TRANSITION ROUTE.)

OTS. (See ORGANIZED TRACK SYSTEM.)

OUT. The conversation is ended and no response is expected.

OUTER AREA (associated with Class C airspace). Nonregulatory airspace surrounding designated Class C airspace airports wherein ATC provides radar vectoring and sequencing on a full-time basis for all IFR and participating VFR aircraft. The service provided in the outer area is called Class C service which includes: IFR/IFR-standard IFR separation; IFR/VFR-traffic advisories and conflict resolution; and VFR/VFR-traffic advisories and, as appropriate, safety alerts. The normal radius will be 20 nautical miles with some variations based on site-specific requirements. The outer area extends outward from the primary Class C airspace airport and extends from the lower limits of radar/radio coverage up to the ceiling of the approach control's delegated airspace excluding the Class C charted area and other airspace as appropriate. (See CON-FLICT RESOLUTION.) (See CONTROLLED AIRSPACE.)

- OUTER COMPASS LOCATOR. (See COMPASS LOCATOR.)
- OUTER FIX. A general term used within ATC to describe fixes in the terminal area, other than the final approach fix. Aircraft are normally cleared to these fixes by an Air Route Traffic Control Center or an Approach Control Facility. Aircraft are normally cleared from these fixes to the final approach fix or final approach course.

or

- OUTER FIX. An adapted fix along the converted route of flight, prior to the meter fix, for which crossing times are calculated and displayed in the metering position list.
- OUTER FIX ARC. A semicircle, usually about a 50-70 mile radius from a meter fix, usually in high altitude, which is used by CTAS/HOST to calculate outer fix times and determine appropriate sector meter list assignments for aircraft on an established arrival route that will traverse the arc.
- OUTER FIX TIME. A calculated time to depart the outer fix in order to cross the vertex at the ACLT. The time reflects descent speed adjustments and any applicable delay time that must be absorbed prior to crossing the meter fix.
- OUTER MARKER. A marker beacon at or near the glideslope intercept altitude of an ILS approach. It is keyed to transmit two dashes per second on a 400 Hz tone, which is received aurally and visually by compatible airborne equipment. The OM is normally located four to seven miles from the runway threshold on the extended centerline of the runway. (See INSTRUMENT LANDING SYSTEM.) (See MARKER BEACON.) (Refer to AIM.)

OVER. My transmission is ended; I expect a response.

OVERHEAD MANEUVER. A series of predetermined maneuvers prescribed for aircraft (often in formation) for entry into the visual flight rules (VFR) traffic pattern and to proceed to a landing. An overhead maneuver is not an instrument flight rules (IFR) approach procedure. An aircraft executing an overhead maneuver is considered VFR and the IFR flight plan is cancelled when the aircraft reaches the "initial point" on the initial approach portion of the maneuver. The pattern usually specifies the following:

- a. The radio contact required of the pilot.
- b. The speed to be maintained.
- c. An initial approach 3 to 5 miles in length.
- d. An elliptical pattern consisting of two 180 degree turns.
- e. A break point at which the first 180 degree turn is started.
- f. The direction of turns.
- g. Altitude (at least 500 feet above the conventional pattern).
- h. A "Roll-out" on final approach not less than 1/4 mile from the landing threshold and not less than 300 feet above the ground.
- OVERLYING CENTER. The ARTCC facility that is responsible for arrival/departure operations at a specific terminal.

Ρ

P TIME. (See PROPOSED DEPARTURE TIME.)

- P-ACP. (See PREARRANGED COORDINATION PROCEDURES.)
- PAN-PAN. The international radio-telephony urgency signal. When repeated three times, indicates uncertainty or alert followed by the nature of the urgency. (See MAYDAY.) (Refer to AIM.)
- PAR. (See PRECISION APPROACH RADAR.)
- PAR [ICAO]. (See ICAO Term PRECISION APPROACH RADAR.)
- PARALLEL ILS APPROACHES. Approaches to parallel runways by IFR aircraft which, when established inbound toward the airport on the adjacent final approach courses, are radar-separated by at least 2 miles. (See FINAL APPROACH COURSE.) (See SIMULTANEOUS ILS APPROACHES.)
- PARALLEL MLS APPROACHES. (See PARALLEL ILS APPROACHES.)
- PARALLEL OFFSET ROUTE. A parallel track to the left or right of the designated or established airway/ route. Normally associated with Area Navigation (RNAV) operations. (See AREA NAVIGATION.)
- PARALLEL RUNWAYS. Two or more runways at the same airport whose centerlines are parallel. In addition to runway number, parallel runways are designated as L (left) and R (right) or, if three parallel runways exist, L (left), C (center), and R (right).

PBCT. (See PROPOSED BOUNDARY CROSSING TIME.)

PBN. (See ICAO Term PERFORMANCE-BASED NAVIGATION.)

PDC. (See PRE-DEPARTURE CLEARANCE.)

PERFORMANCE-BASED NAVIGATION (PBN) [ICAO]. Area navigation based on performance requirements for aircraft operating along an ATS route, on an instrument approach procedure or in a designated airspace.

Note: Performance requirements are expressed in navigation specifications (RNAV specification, RNP specification) in terms of accuracy, integrity, continuity, availability, and functionality needed for the proposed operation in the context of a particular airspace concept.

- PERMANENT ECHO. Radar signals reflected from fixed objects on the earth's surface; e.g., buildings, towers, terrain. Permanent echoes are distinguished from "ground clutter" by being definable locations rather than large areas. Under certain conditions they may be used to check radar alignment.
- PHOTO RECONNAISSANCE. Military activity that requires locating individual photo targets and navigating to the targets at a preplanned angle and altitude. The activity normally requires a lateral route width of 16 NM and altitude range of 1,500 feet to 10,000 feet AGL.

PILOT BRIEFING. A service provided by the FSS to assist pilots in flight planning. Briefing items may include weather information, NOTAMs, military activities, flow control information, and other items as requested. (Refer to AIM.)

PILOT IN COMMAND. The pilot responsible for the operation and safety of an aircraft during flight time. (Refer to 14 CFR Part 91.)

PILOT WEATHER REPORT. A report of meteorological phenomena encountered by aircraft in flight. (Refer to AIM.)

PILOT'S DISCRETION. When used in conjunction with altitude assignments, means that ATC has offered the pilot the option of starting climb or descent whenever he/she wishes and conducting the climb or descent at any rate he/she wishes. He/she may temporarily level off at any intermediate altitude. However, once he/she has vacated an altitude, he/she may not return to that altitude.

PIREP. (See PILOT WEATHER REPORT.)

- PITCH POINT. A fix/waypoint that serves as a transition point from a departure procedure or the low altitude ground-based navigation structure into the high altitude waypoint system.
- PLANS DISPLAY. A display available in URET that provides detailed flight plan and predicted conflict information in textual format for requested Current Plans and all Trial Plans. (See USER REQUEST EVALUATION TOOL.)
- POFZ. (See PRECISION OBSTACLE FREE ZONE.)

POINT OUT. (See RADAR POINT OUT.)

POINT-TO-POINT (PTP). A level of NRR service for aircraft that is based on traditional waypoints in their FMS's or RNAV equipage.

POLAR TRACK STRUCTURE. A system of organized routes between Iceland and Alaska which overlie Canadian MNPS Airspace.

POSITION REPORT. A report over a known location as transmitted by an aircraft to ATC. (Refer to AIM.)

POSITION SYMBOL. A computer-generated indication shown on a radar display to indicate the mode of tracking.

POSITIVE CONTROL. The separation of all air traffic within designated airspace by air traffic control.

PRACTICE INSTRUMENT APPROACH. An instrument approach procedure conducted by a VFR or an IFR aircraft for the purpose of pilot training or proficiency demonstrations.

PRE-DEPARTURE CLEARANCE. An application with the Terminal Data Link System (TDLS) that provides clearance information to subscribers, through a service provider, in text to the cockpit or gate printer.

PREARRANGED COORDINATION. A standardized procedure which permits an air traffic controller to enter the airspace assigned to another air traffic controller without verbal coordination. The procedures are defined in a facility directive which ensures standard separation between aircraft.

PREARRANGED COORDINATION PROCE-DURES. A facility's standardized procedure that describes the process by which one controller shall allow an aircraft to penetrate or transit another controller's airspace in a manner that assures standard separation without individual coordination for each aircraft. PRECIPITATION. Any or all forms of water particles (rain, sleet, hail, or snow) that fall from the atmosphere and reach the surface.

PRECIPITATION RADAR WEATHER DESCRIP-TIONS. Existing radar systems cannot detect turbulence. However, there is a direct correlation between the degree of turbulence and other weather features associated with thunderstorms and the weather radar precipitation intensity. Controllers will issue (where capable) precipitation intensity as observed by radar when using weather and radar processor (WARP) or NAS ground based digital radars with weather capabilities. When precipitation intensity information is not available, the intensity will be described as UNKNOWN. When intensity levels can be determined, they shall be described as: a. LIGHT (<30 dBZ)

- b. MODERATE (30 to 40 dBZ)
- c. HEAVY (>40 to 50 dBZ)
- d. EXTREME (>50 dBZ)

(Refer to AC 00-45, Aviation Weather Services.)

- PRECISION APPROACH. (See PRECISION APPROACH PROCEDURE.)
- PRECISION APPROACH PROCEDURE. A standard instrument approach procedure in which an electronic glideslope/glidepath is provided; e.g., ILS, MLS, and PAR. (See INSTRUMENT LANDING SYSTEM.) (See MICROWAVE LANDING SYS-TEM.) (See PRECISION APPROACH RADAR.)
- PRECISION APPROACH RADAR. Radar equipment in some ATC facilities operated by the FAA and/or the military services at joint-use civil/military locations and separate military installations to detect and display azimuth, elevation, and range of aircraft on the final approach course to a runway. This equipment may be used to monitor certain nonradar approaches, but is primarily used to conduct a precision instrument approach (PAR) wherein the controller issues guidance instructions to the pilot based on the aircraft's position in relation to the final approach course (azimuth), the glidepath (elevation), and the distance (range) from the touchdown point on the runway as displayed on the radar scope.

Note: The abbreviation "PAR" is also used to denote preferential arrival routes in ARTCC computers. (See GLIDEPATH.) (See PAR.) (See PREFERENTIAL ROUTES.) (See ICAO term PRECISION APPROACH

RADAR.) (Refer to AIM.)

PRECISION APPROACH RADAR [ICAO]. Primary radar equipment used to determine the position of an aircraft during final approach, in terms of lateral and vertical deviations relative to a nominal approach path, and in range relative to touchdown. *Note:* Precision approach radars are designed to enable pilots of aircraft to be given guidance by radio communication during the final stages of the approach to land.

- PRECISION OBSTACLE FREE ZONE (POFZ). An 800 foot wide by 200 foot long area centered on the runway centerline adjacent to the threshold designed to protect aircraft flying precision approaches from ground vehicles and other aircraft when ceiling is less than 250 feet or visibility is less than 3/4 statute mile (or runway visual range below 4,000 feet.)
- PRECISION RUNWAY MONITOR (PRM). Provides air traffic controllers monitoring the NTZ during simultaneous close parallel approaches with high precision secondary surveillance data. A PRM is required for simultaneous independent operations when runway centerlines, or in the case of SOIA, final approach courses, are separated by less than 3,600 feet. High resolution color monitoring display (FMA) present (NTZ) surveillance track data to controllers along with detailed maps depicting approaches and no transgression zone. (Refer to AIM)
- PREDICTIVE WIND SHEAR ALERT SYSTEM (PWS). A self-contained system used onboard some aircraft to alert the flight crew to the presence of a potential wind shear. PWS systems typically monitor 3 miles ahead and 25 degrees left and right of the aircraft's heading at or below 1,200 feet AGL. Departing flights may receive a wind shear alert after they start the takeoff roll and may elect to abort the takeoff. Aircraft on approach receiving an alert may elect to go around or perform a wind shear escape maneuver.
- PREFERENTIAL ROUTES. Preferential routes (PDRs, PARs, and PDARs) are adapted in ARTCC computers to accomplish inter/intrafacility controller coordination and to assure that flight data is posted at the proper control positions. Locations having a need for these specific inbound and outbound routes normally publish such routes in local facility bulletins, and their use by pilots minimizes flight plan route amendments. When the workload or traffic situation permits, controllers normally provide radar vectors or assign requested routes to minimize circuitous routing. Preferential routes are usually

confined to one ARTCC's area and are referred to by the following names or acronyms:

- a. Preferential Departure Route (PDR). A specific departure route from an airport or terminal area to an en route point where there is no further need for flow control. It may be included in an Instrument Departure Procedure (DP) or a Preferred IFR Route.
- b. Preferential Arrival Route (PAR). A specific arrival route from an appropriate en route point to an airport or terminal area. It may be included in a Standard Terminal Arrival (STAR) or a Preferred IFR Route. The abbreviation "PAR" is used primarily within the ARTCC and should not be confused with the abbreviation for Precision Approach Radar.
- c. Preferential Departure and Arrival Route (PDAR). A route between two terminals which are within or immediately adjacent to one ARTCC's area. PDARs are not synonymous with Preferred IFR Routes but may be listed as such as they do accomplish essentially the same purpose. (See PREFERRED IFR ROUTES.)
- PREFERRED IFR ROUTES. Routes established between busier airports to increase system efficiency and capacity. They normally extend through one or more ARTCC areas and are designed to achieve balanced traffic flows among high density terminals. IFR clearances are issued on the basis of these routes except when severe weather avoidance procedures or other factors dictate otherwise. Preferred IFR Routes are listed in the Airport/Facility Directory. If a flight is planned to or from an area having such routes but the departure or arrival point is not listed in the Airport/Facility Directory, pilots may use that part of a Preferred IFR Route which is appropriate for the departure or arrival point that is listed. Preferred IFR Routes are correlated with DPs and STARs and may be defined by airways, jet routes, direct routes between NAVAIDs, Waypoints, NAVAID radials/DME, or any combinations thereof. (See CENTER's AREA.) (See INSTRUMENT DEPAR-TURE PROCEDURE.) (See PREFERENTIAL ROUTES.) (See STANDARD TERMINAL ARRIVAL.) (Refer to AIRPORT/FACILITY DIRECTORY.) (Refer to NOTICES TO AIRMEN **PUBLICATION.**)
- PRE-FLIGHT PILOT BRIEFING. (See PILOT BRIEFING.)
- PREVAILING VISIBILITY. (See VISIBILITY.)

PRIMARY RADAR TARGET. An analog or digital target, exclusive of a secondary radar target, presented on a radar display.

PRM. (See ILS PRM APPROACH.) (See PRECI-SION RUNWAY MONITOR.)

- PROCEDURE TURN. The maneuver prescribed when it is necessary to reverse direction to establish an aircraft on the intermediate approach segment or final approach course. The outbound course, direction of turn, distance within which the turn must be completed, and minimum altitude are specified in the procedure. However, unless otherwise restricted, the point at which the turn may be commenced and the type and rate of turn are left to the discretion of the pilot. (See ICAO term PROCEDURE TURN.)
- PROCEDURE TURN [ICAO]. A maneuver in which a turn is made away from a designated track followed by a turn in the opposite direction to permit the aircraft to intercept and proceed along the reciprocal of the designated track.

Note 1: Procedure turns are designated "left" or "right" according to the direction of the initial turn. *Note 2:* Procedure turns may be designated as being made either in level flight or while descending, according to the circumstances of each individual approach procedure.

- PROCEDURE TURN INBOUND. That point of a procedure turn maneuver where course reversal has been completed and an aircraft is established inbound on the intermediate approach segment or final approach course. A report of "procedure turn inbound" is normally used by ATC as a position report for separation purposes. (See FINAL APPROACH COURSE.) (See PROCEDURE TURN.) (See SEGMENTS OF AN INSTRU-MENT APPROACH PROCEDURE.)
- PROFILE DESCENT. An uninterrupted descent (except where level flight is required for speed adjustment; e.g., 250 knots at 10,000 feet MSL) from cruising altitude/level to interception of a glideslope or to a minimum altitude specified for the initial or intermediate approach segment of a nonprecision instrument approach. The profile descent normally terminates at the approach gate or where the glideslope or other appropriate minimum altitude is intercepted.

PROGRESS REPORT. (See POSITION REPORT.)

PROGRESSIVE TAXI. Precise taxi instructions given to a pilot unfamiliar with the airport or issued in stages as the aircraft proceeds along the taxi route. PROHIBITED AREA. (See SPECIAL USE AIR-SPACE.) (See ICAO term PROHIBITED AREA.)

PROHIBITED AREA [ICAO]. An airspace of defined dimensions, above the land areas or territorial waters of a State, within which the flight of aircraft is prohibited.

PROMINENT OBSTACLE. An obstacle that meets one or more of the following conditions:

- a. An obstacle which stands out beyond the adjacent surface of surrounding terrain and immediately projects a noticeable hazard to aircraft in flight.
- b. An obstacle, not characterized as low and close in, whose height is no less than 300 feet above the departure end of takeoff runway (DER) elevation, is within 10NM from the DER, and that penetrates that airport/heliport's diverse departure obstacle clearance surface (OCS).
- c. An obstacle beyond 10NM from an airport/heliport that requires an obstacle departure procedure (ODP) to ensure obstacle avoidance. (See OBSTACLE.) (See OBSTRUCTION.)
- PROPOSED BOUNDARY CROSSING TIME. Each center has a PBCT parameter for each internal airport. Proposed internal flight plans are transmitted to the adjacent center if the flight time along the proposed route from the departure airport to the center boundary is less than or equal to the value of PBCT or if airport adaptation specifies transmission regardless of PBCT.

PROPOSED DEPARTURE TIME. The time that the aircraft expects to become airborne.

- PROTECTED AIRSPACE. The airspace on either side of an oceanic route/track that is equal to onehalf the lateral separation minimum except where reduction of protected airspace has been authorized.
- PROTECTED SEGMENT. The protected segment is a segment on the amended TFM route that is to be inhibited from automatic adapted route alteration by ERAM.

PT. (See PROCEDURE TURN.)

- PTP. (See POINT-TO-POINT.)
- PTS. (See POLAR TRACK STRUCTURE.)
- PUBLISHED INSTRUMENT APPROACH PRO-CEDURE VISUAL SEGMENT. A segment on an IAP chart annotated as "Fly Visual to Airport" or "Fly Visual." A dashed arrow will indicate the visual flight path on the profile and plan view with an associated note on the approximate heading and distance. The visual segment should be flown as a dead reckoning course while maintaining visual conditions.

- PUBLISHED ROUTE. A route for which an IFR altitude has been established and published; e.g., Federal Airways, Jet Routes, Area Navigation Routes, Specified Direct Routes.
- PWS. (See PREDICTIVE WIND SHEAR ALERT SYSTEM.)

Q

- QNE. The barometric pressure used for the standard altimeter setting (29.92 inches Hg.).
- QNH. The barometric pressure as reported by a particular station.
- Q ROUTE. "Q" is the designator assigned to published RNAV routes used by the United States.
- QUADRANT. A quarter part of a circle, centered on a NAVAID, oriented clockwise from magnetic north as follows: NE quadrant 000-089, SE quadrant 090-179, SW quadrant 180-269, NW quadrant 270-359.
- QUEUING. (See STAGING/QUEUING.)
- QUICK LOOK. A feature of the EAS and ARTS which provides the controller the capability to display full data blocks of tracked aircraft from other control positions.

R

RAA. (See REMOTE AIRPORT ADVISORY.)

- RADAR. A device which, by measuring the time interval between transmission and reception of radio pulses and correlating the angular orientation of the radiated antenna beam or beams in azimuth and/or elevation, provides information on range, azimuth, and/or elevation of objects in the path of the transmitted pulses.
 - a. Primary Radar. A radar system in which a minute portion of a radio pulse transmitted from a site is reflected by an object and then received back at that site for processing and display at an air traffic control facility.
 - b. Secondary Radar/Radar Beacon (ATCRBS). A radar system in which the object to be detected is fitted with cooperative equipment in the form of a radio receiver/transmitter (transponder). Radar pulses transmitted from the searching transmitter/receiver (interrogator) site are received in the cooperative equipment and used to trigger a distinctive transmission from the transponder. This reply transmission, rather than a reflected signal, is then received back at the transmitter/receiver site

for processing and display at an air traffic control facility.

- (See INTERROGATOR.) (See TRANSPON-DER.) (See ICAO term RADAR.) (Refer to AIM.)
- RADAR [ICAO]. A radio detection device which provides information on range, azimuth and/or elevation of objects.
 - a. Primary Radar. Radar system which uses reflected radio signals.
 - b. Secondary Radar. Radar system wherein a radio signal transmitted from a radar station initiates the transmission of a radio signal from another station.
- RADAR ADVISORY. The provision of advice and information based on radar observations. (See ADVISORY SERVICE.)

RADAR ALTIMETER. (See RADIO ALTIMETER.)

- RADAR APPROACH. An instrument approach procedure which utilizes Precision Approach Radar (PAR) or Airport Surveillance Radar (ASR). (See AIRPORT SURVEILLANCE RADAR.) (See INSTRUMENT APPROACH PROCEDURE.) (See PRECISION APPROACH RADAR.) (See SURVEILLANCE APPROACH.) (See ICAO term RADAR APPROACH.) (Refer to AIM.)
- RADAR APPROACH [ICAO]. An approach, executed by an aircraft, under the direction of a radar controller.
- RADAR APPROACH CONTROL FACILITY. A terminal ATC facility that uses radar and nonradar capabilities to provide approach control services to aircraft arriving, departing, or transiting airspace controlled by the facility. (See APPROACH CONTROL SERVICE.)
 - a. Provides radar ATC services to aircraft operating in the vicinity of one or more civil and/or military airports in a terminal area. The facility may provide services of a ground controlled approach (GCA); i.e., ASR and PAR approaches. A radar approach control facility may be operated by FAA, USAF, US Army, USN, USMC, or jointly by FAA and a military service. Specific facility nomenclatures are used for administrative purposes only and are related to the physical location of the facility and the operating service generally as follows: 1. Army Radar Approach Control (ARAC)
 - (Army).
 - 2. Radar Air Traffic Control Facility (RATCF) (Navy/FAA).

- 3. Radar Approach Control (RAPCON) (Air Force/FAA).
- 4. Terminal Radar Approach Control (TRACON) (FAA).
- 5. Air Traffic Control Tower (ATCT) (FAA). (Only those towers delegated approach control authority).
- RADAR ARRIVAL. An aircraft arriving at an airport served by a radar facility and in radar contact with the facility. (See NONRADAR.)

RADAR BEACON. (See RADAR.)

RADAR CLUTTER [ICAO]. The visual indication on a radar display of unwanted signals.

RADAR CONTACT.

- a. Used by ATC to inform an aircraft that it is identified on the radar display and radar flight following will be provided until radar identification is terminated. Radar service may also be provided within the limits of necessity and capability. When a pilot is informed of "radar contact," he/ she automatically discontinues reporting over compulsory reporting points. (See RADAR CONTACT LOST.) (See RADAR FLIGHT FOLLOWING.) (See RADAR SERVICE.) (See RADAR SERVICE TERMINATED.) (Refer to AIM.)
- b. The term used to inform the controller that the aircraft is identified and approval is granted for the aircraft to enter the receiving controllers airspace.

(See ICAO term RADAR CONTACT.)

- RADAR CONTACT [ICAO]. The situation which exists when the radar blip or radar position symbol of a particular aircraft is seen and identified on a radar display.
- **RADAR CONTACT LOST.** Used by ATC to inform a pilot that radar data used to determine the aircraft's position is no longer being received, or is no longer reliable and radar service is no longer being provided. The loss may be attributed to several factors including the aircraft merging with weather or ground clutter, the aircraft operating below radar line of sight coverage, the aircraft entering an area of poor radar return, failure of the aircraft transponder, or failure of the ground radar equipment. (See CLUTTER.) (See RADAR CONTACT.)
- RADAR ENVIRONMENT. An area in which radar service may be provided. (See ADDITIONAL SER-VICES.) (See RADAR CONTACT.) (See RADAR SERVICE.) (See TRAFFIC ADVISORIES.)

- RADAR FLIGHT FOLLOWING. The observation of the progress of radar identified aircraft, whose primary navigation is being provided by the pilot, wherein the controller retains and correlates the aircraft identity with the appropriate target or target symbol displayed on the radar scope. (See RADAR CONTACT.) (See RADAR SERVICE.) (Refer to AIM.)
- RADAR IDENTIFICATION. The process of ascertaining that an observed radar target is the radar return from a particular aircraft. (See RADAR CONTACT.) (See RADAR SERVICE.) (See ICAO term RADAR IDENTIFICATION.)
- RADAR IDENTIFICATION [ICAO]. The process of correlating a particular radar blip or radar position symbol with a specific aircraft.
- RADAR IDENTIFIED AIRCRAFT. An aircraft, the position of which has been correlated with an observed target or symbol on the radar display. (See RADAR CONTACT.) (See RADAR CONTACT LOST.)

RADAR MONITORING. (See RADAR SERVICE.)

RADAR NAVIGATIONAL GUIDANCE. (See RADAR SERVICE.)

- RADAR POINT OUT. An action taken by a controller to transfer the radar identification of an aircraft to another controller if the aircraft will or may enter the airspace or protected airspace of another controller and radio communications will not be transferred.
- RADAR REQUIRED. A term displayed on charts and approach plates and included in FDC NOTAMs to alert pilots that segments of either an instrument approach procedure or a route are not navigable because of either the absence or unusability of a NAVAID. The pilot can expect to be provided radar navigational guidance while transiting segments labeled with this term. (See RADAR ROUTE.) (See RADAR SERVICE.)

RADAR ROUTE. A flight path or route over which an aircraft is vectored. Navigational guidance and altitude assignments are provided by ATC. (See FLIGHT PATH.) (See ROUTE.)

RADAR SEPARATION. (See RADAR SERVICE.)

- RADAR SERVICE. A term which encompasses one or more of the following services based on the use of radar which can be provided by a controller to a pilot of a radar identified aircraft.
 - a. Radar Monitoring. The radar flight-following of aircraft, whose primary navigation is being

performed by the pilot, to observe and note deviations from its authorized flight path, airway, or route. When being applied specifically to radar monitoring of instrument approaches; i.e., with precision approach radar (PAR) or radar monitoring of simultaneous ILS/MLS approaches, it includes advice and instructions whenever an aircraft nears or exceeds the prescribed PAR safety limit or simultaneous ILS/MLS no transgression zone. (See ADDITIONAL SERVICES.) (See TRAFFIC ADVISORIES.)

- b. Radar Navigational Guidance. Vectoring aircraft to provide course guidance.
- c. Radar Separation. Radar spacing of aircraft in accordance with established minima.

(See ICAO term RADAR SERVICE.)

- RADAR SERVICE [ICAO]. Term used to indicate a service provided directly by means of radar.
 - a. Monitoring. The use of radar for the purpose of providing aircraft with information and advice relative to significant deviations from nominal flight path.
 - b. Separation. The separation used when aircraft position information is derived from radar sources.
- **RADAR SERVICE TERMINATED.** Used by ATC to inform a pilot that he/she will no longer be provided any of the services that could be received while in radar contact. Radar service is automatically terminated, and the pilot is not advised in the following cases:
 - a. An aircraft cancels its IFR flight plan, except within Class B airspace, Class C airspace, a TRSA, or where Basic Radar service is provided.
 - b. An aircraft conducting an instrument, visual, or contact approach has landed or has been instructed to change to advisory frequency.
 - c. An arriving VFR aircraft, receiving radar service to a tower-controlled airport within Class B airspace, Class C airspace, a TRSA, or where sequencing service is provided, has landed; or to all other airports, is instructed to change to tower or advisory frequency.

d. An aircraft completes a radar approach.

- RADAR SURVEILLANCE. The radar observation of a given geographical area for the purpose of performing some radar function.
- RADAR TRAFFIC ADVISORIES. Advisories issued to alert pilots to known or observed radar traffic which may affect the intended route of flight of their aircraft. (See TRAFFIC ADVISORIES.)

RADAR TRAFFIC INFORMATION SERVICE. (See TRAFFIC ADVISORIES.)

RADAR VECTORING [ICAO]. Provision of navigational guidance to aircraft in the form of specific headings, based on the use of radar.

RADIAL. A magnetic bearing extending from a VOR/VORTAC/TACAN navigation facility.

RADIO.

a. A device used for communication.

b. Used to refer to a flight service station; e.g., "Seattle Radio" is used to call Seattle FSS.

RADIO ALTIMETER. Aircraft equipment which makes use of the reflection of radio waves from the ground to determine the height of the aircraft above the surface.

RADIO BEACON. (See NONDIRECTIONAL BEACON.)

RADIO DETECTION AND RANGING. (See RADAR.)

RADIO MAGNETIC INDICATOR. An aircraft navigational instrument coupled with a gyro compass or similar compass that indicates the direction of a selected NAVAID and indicates bearing with respect to the heading of the aircraft.

RAIS. (See REMOTE AIRPORT INFORMATION SERVICE.)

RAMP. (See APRON.)

RANDOM ALTITUDE. An altitude inappropriate for direction of flight and/or not in accordance with FAAO JO 7110.65, Para 4-5-1, VERTICAL SEPA-RATION MINIMA.

RANDOM ROUTE. Any route not established or charted/published or not otherwise available to all users.

RC. (See ROAD RECONNAISSANCE.)

RCAG. (See REMOTE COMMUNICATIONS AIR/ GROUND FACILITY.)

RCC. (See RESCUE COORDINATION CENTER.)

RCO. (See REMOTE COMMUNICATIONS OUTLET.)

RCR. (See RUNWAY CONDITION READING.)

READ BACK. Repeat my message back to me.

RECEIVER AUTONOMOUS INTEGRITY MONI-TORING (RAIM). A technique whereby a civil GNSS receiver/processor determines the integrity of the GNSS navigation signals without reference to sensors or non-DoD integrity systems other than the receiver itself. This determination is achieved by a consistency check among redundant pseudorange measurements.

RECEIVING CONTROLLER. A controller/facility receiving control of an aircraft from another controller/facility.

RECEIVING FACILITY. (See RECEIVING CONTROLLER.)

RECONFORMANCE. The automated process of bringing an aircraft's Current Plan Trajectory into conformance with its track.

REDUCE SPEED TO (SPEED). (See SPEED ADJUSTMENT.)

REIL. (See RUNWAY END IDENTIFIER LIGHTS.)

RELEASE TIME. A departure time restriction issued to a pilot by ATC (either directly or through an authorized relay) when necessary to separate a departing aircraft from other traffic. (See ICAO term RELEASE TIME.)

RELEASE TIME [ICAO]. Time prior to which an aircraft should be given further clearance or prior to which it should not proceed in case of radio failure.

REMOTE AIRPORT ADVISORY (RAA). A remote service which may be provided by facilities, which are not located on the landing airport, but have a discrete ground-to-air communication frequency or tower frequency when the tower is closed, automated weather reporting with voice available to the pilot at the landing airport, and a continuous ASOS/AWSS/ AWOS data display, other direct reading instruments, or manual observation is available to the FSS specialist.

REMOTE AIRPORT INFORMATION SERVICE (RAIS). A temporary service provided by facilities, which are not located on the landing airport, but have communication capability and automated weather reporting available to the pilot at the landing airport.

REMOTE COMMUNICATIONS AIR/GROUND FACILITY. An unmanned VHF/UHF transmitter/ receiver facility which is used to expand ARTCC air/ground communications coverage and to facilitate direct contact between pilots and controllers. RCAG facilities are sometimes not equipped with emergency frequencies 121.5 MHz and 243.0 MHz. (Refer to AIM.) REMOTE COMMUNICATIONS OUTLET. An unmanned communications facility remotely controlled by air traffic personnel. RCOs serve FSS's. RTRs serve terminal ATC facilities. An RCO or RTR may be UHF or VHF and will extend the communication range of the air traffic facility. There are several classes of RCOs and RTRs. The class is determined by the number of transmitters or receivers. Classes A through G are used primarily for air/ ground purposes. RCO and RTR class O facilities are nonprotected outlets subject to undetected and prolonged outages. RCO (O's) and RTR (O's) were established for the express purpose of providing ground-to-ground communications between air traffic control specialists and pilots located at a satellite airport for delivering en route clearances, issuing departure authorizations, and acknowledging instrument flight rules cancellations or departure/landing times. As a secondary function, they may be used for advisory purposes whenever the aircraft is below the coverage of the primary air/ground frequency.

REMOTE TRANSMITTER/RECEIVER. (See REMOTE COMMUNICATIONS OUTLET.)

REPORT. Used to instruct pilots to advise ATC of specified information; e.g., "Report passing Hamilton VOR."

REPORTING POINT. A geographical location in relation to which the position of an aircraft is reported. (See COMPULSORY REPORTING POINTS.) (See ICAO term REPORTING POINT.) (Refer to AIM.)

REPORTING POINT [ICAO]. A specified geographical location in relation to which the position of an aircraft can be reported.

REQUEST FULL ROUTE CLEARANCE. Used by pilots to request that the entire route of flight be read verbatim in an ATC clearance. Such request should be made to preclude receiving an ATC clearance based on the original filed flight plan when a filed IFR flight plan has been revised by the pilot, company, or operations prior to departure.

REQUIRED NAVIGATION PERFORMANCE (RNP). A statement of the navigational performance necessary for operation within a defined airspace. The following terms are commonly associated with RNP:

a. Required Navigation Performance Level or Type (RNP-X). A value, in nautical miles (NM), from the intended horizontal position within which an aircraft would be at least 95-percent of the total flying time.

- b. Required Navigation Performance (RNP) Airspace. A generic term designating airspace, route (s), leg (s), operation (s), or procedure (s) where minimum required navigational performance (RNP) have been established.
- c. Actual Navigation Performance (ANP). A measure of the current estimated navigational performance. Also referred to as Estimated Position Error (EPE).
- d. Estimated Position Error (EPE). A measure of the current estimated navigational performance. Also referred to as Actual Navigation Performance (ANP).
- e. Lateral Navigation (LNAV). A function of area navigation (RNAV) equipment which calculates, displays, and provides lateral guidance to a profile or path.
- f. Vertical Navigation (VNAV). A function of area navigation (RNAV) equipment which calculates, displays, and provides vertical guidance to a profile or path.
- RESCUE COORDINATION CENTER. A search and rescue (SAR) facility equipped and manned to coordinate and control SAR operations in an area designated by the SAR plan. The U.S. Coast Guard and the U.S. Air Force have responsibility for the operation of RCCs. (See ICAO term RESCUE CO-ORDINATION CENTRE.)
- RESCUE CO-ORDINATION CENTRE [ICAO]. A unit responsible for promoting efficient organization of search and rescue service and for coordinating the conduct of search and rescue operations within a search and rescue region.
- RESOLUTION ADVISORY. A display indication given to the pilot by the traffic alert and collision avoidance systems (TCAS II) recommending a maneuver to increase vertical separation relative to an intruding aircraft. Positive, negative, and vertical speed limit (VSL) advisories constitute the resolution advisories. A resolution advisory is also classified as corrective or preventive.
- RESTRICTED AREA. (See SPECIAL USE AIR-SPACE.) (See ICAO term RESTRICTED AREA.)
- RESTRICTED AREA [ICAO]. An airspace of defined dimensions, above the land areas or territorial waters of a State, within which the flight of aircraft is restricted in accordance with certain specified conditions.

RESUME NORMAL SPEED. Used by ATC to advise a pilot to resume an aircraft's normal operating speed. It is issued to terminate a speed adjustment where no published speed restrictions apply. It does not delete speed restrictions in published procedures of upcoming segments of flight. This does not relieve the pilot of those speed restrictions, which are applicable to 14 CFR Section 91.117.

- **RESUME OWN NAVIGATION.** Used by ATC to advise a pilot to resume his/her own navigational responsibility. It is issued after completion of a radar vector or when radar contact is lost while the aircraft is being radar vectored. (See RADAR CONTACT LOST.) (See RADAR SERVICE TERMINATED.)
- RESUME PUBLISHED SPEED. Used by ATC to advise a pilot to resume published speed restrictions that are applicable to a SID, STAR, or other instrument procedure. It is issued to terminate a speed adjustment where speed restrictions are published on a charted procedure.

RMI. (See RADIO MAGNETIC INDICATOR.)

RNAV. (See AREA NAVIGATION (RNAV).)

RNAV APPROACH. An instrument approach procedure which relies on aircraft area navigation equipment for navigational guidance. (See AREA NAVIGATION (RNAV).) (See INSTRUMENT APPROACH PROCEDURE.)

ROAD RECONNAISSANCE. Military activity requiring navigation along roads, railroads, and rivers. Reconnaissance route/route segments are seldom along a straight line and normally require a lateral route width of 10 NM to 30 NM and an altitude range of 500 feet to 10,000 feet AGL.

ROGER. I have received all of your last transmission. It should not be used to answer a question requiring a yes or a no answer.

(See AFFIRMATIVE.) (See NEGATIVE.)

ROLLOUT RVR. (See VISIBILITY.)

ROUTE. A defined path, consisting of one or more courses in a horizontal plane, which aircraft traverse over the surface of the earth. (See AIRWAY.) (See JET ROUTE.) (See PUBLISHED ROUTE.) (See UNPUBLISHED ROUTE.)

ROUTE ACTION NOTIFICATION. URET notification that a PAR/PDR/PDAR has been applied to the flight plan. (See ATC PREFERRED ROUTE NOTIFICATION.) (See USER REQUEST EVALUATION TOOL.)

- ROUTE SEGMENT. As used in Air Traffic Control, a part of a route that can be defined by two navigational fixes, two NAVAIDs, or a fix and a NAVAID. (See FIX.) (See ROUTE.) (See ICAO term ROUTE SEGMENT.)
- ROUTE SEGMENT [ICAO]. A portion of a route to be flown, as defined by two consecutive significant points specified in a flight plan.

RSA. (See RUNWAY SAFETY AREA.)

- RTR. (See REMOTE TRANSMITTER/ RECEIVER.)
- RUNWAY. A defined rectangular area on a land airport prepared for the landing and takeoff run of aircraft along its length. Runways are normally numbered in relation to their magnetic direction rounded off to the nearest 10 degrees; e.g., Runway 1, Runway 25. (See PARALLEL RUNWAYS.) (See ICAO term RUNWAY.)
- RUNWAY [ICAO]. A defined rectangular area on a land aerodrome prepared for the landing and takeoff of aircraft.
- RUNWAY CENTERLINE LIGHTING. (See AIRPORT LIGHTING.)
- RUNWAY CONDITION READING. Numerical decelerometer readings relayed by air traffic controllers at USAF and certain civil bases for use by the pilot in determining runway braking action. These readings are routinely relayed only to USAF and Air National Guard Aircraft. (See BRAKING ACTION.)
- RUNWAY END IDENTIFIER LIGHTS. (See AIRPORT LIGHTING.)
- RUNWAY GRADIENT. The average slope, measured in percent, between two ends or points on a runway. Runway gradient is depicted on government aerodrome sketches when total runway gradient exceeds 0.3%.
- **RUNWAY HEADING.** The magnetic direction that corresponds with the runway centerline extended, not the painted runway number. When cleared to "fly or maintain runway heading," pilots are expected to fly or maintain the heading that corresponds with the extended centerline of the departure runway. Drift correction shall not be applied; e.g., Runway 4, actual magnetic heading of the runway centerline 044, fly 044.

RUNWAY IN USE/ACTIVE RUNWAY/DUTY

RUNWAY. Any runway or runways currently being used for takeoff or landing. When multiple runways are used, they are all considered active runways. In the metering sense, a selectable adapted item which specifies the landing runway configuration or direction of traffic flow. The adapted optimum flight plan from each transition fix to the vertex is determined by the runway configuration for arrival metering processing purposes.

RUNWAY LIGHTS. (See AIRPORT LIGHTING.)

RUNWAY MARKINGS. (See AIRPORT MARK-ING AIDS.)

- RUNWAY OVERRUN. In military aviation exclusively, a stabilized or paved area beyond the end of a runway, of the same width as the runway plus shoulders, centered on the extended runway centerline.
- RUNWAY PROFILE DESCENT. An instrument flight rules (IFR) air traffic control arrival procedure to a runway published for pilot use in graphic and/ or textual form and may be associated with a STAR. Runway Profile Descents provide routing and may depict crossing altitudes, speed restrictions, and headings to be flown from the en route structure to the point where the pilot will receive clearance for and execute an instrument approach procedure. A Runway Profile Descent may apply to more than one runway if so stated on the chart. (Refer to AIM.)
- RUNWAY SAFETY AREA. A defined surface surrounding the runway prepared, or suitable, for reducing the risk of damage to airplanes in the event of an undershoot, overshoot, or excursion from the runway. The dimensions of the RSA vary and can be determined by using the criteria contained within AC 150/5300-13, Airport Design, Chapter 3. Figure 3-1 in AC 150/5300-13 depicts the RSA. The design standards dictate that the RSA shall be:
 - Cleared, graded, and have no potentially hazardous ruts, humps, depressions, or other surface variations;
 - b. Drained by grading or storm sewers to prevent water accumulation;
 - c. Capable, under dry conditions, of supporting snow removal equipment, aircraft rescue and firefighting equipment, and the occasional passage of aircraft without causing structural damage to the aircraft; and,
 - d. Free of objects, except for objects that need to be located in the runway safety area because of their function. These objects shall be constructed on

low impact resistant supports (frangible mounted structures) to the lowest practical height with the frangible point no higher than 3 inches above grade.

- (Refer to AC 150/5300-13, Airport Design, Chapter 3.)
- RUNWAY TRANSITION.
 - a. Conventional STARs/SIDs. The portion of a STAR/SID that serves a particular runway or runways at an airport.
 - b. RNAV STARs/SIDs. Defines a path(s) from the common route to the final point(s) on a STAR. For a SID, the common route that serves a particular runway or runways at an airport.
- RUNWAY USE PROGRAM. A noise abatement runway selection plan designed to enhance noise abatement efforts with regard to airport communities for arriving and departing aircraft. These plans are developed into runway use programs and apply to all turbojet aircraft 12,500 pounds or heavier; turbojet aircraft less than 12,500 pounds are included only if the airport proprietor determines that the aircraft creates a noise problem. Runway use programs are coordinated with FAA offices, and safety criteria used in these programs are developed by the Office of Flight Operations. Runway use programs are administered by the Air Traffic Service as "Formal" or "Informal" programs.
 - a. Formal Runway Use Program. An approved noise abatement program which is defined and acknowledged in a Letter of Understanding between Flight Operations, Air Traffic Service, the airport proprietor, and the users. Once established, participation in the program is mandatory for aircraft operators and pilots as provided for in 14 CFR Section 91.129.
 - b. Informal Runway Use Program. An approved noise abatement program which does not require a Letter of Understanding, and participation in the program is voluntary for aircraft operators/pilots.

RUNWAY VISIBILITY VALUE. (See VISIBILITY.) RUNWAY VISUAL RANGE. (See VISIBILITY.)

S

SAA. (See SPECIAL ACTIVITY AIRSPACE.)

- SAFETY ALERT. A safety alert issued by ATC to aircraft under their control if ATC is aware the aircraft is at an altitude which, in the controller's judgment, places the aircraft in unsafe proximity to terrain, obstructions, or other aircraft. The controller may discontinue the issuance of further alerts if the pilot advises he/she is taking action to correct the situation or has the other aircraft in sight.
 - a. Terrain/Obstruction Alert. A safety alert issued by ATC to aircraft under their control if ATC is aware the aircraft is at an altitude which, in the controller's judgment, places the aircraft in unsafe proximity to terrain/obstructions; e.g., "Low Altitude Alert, check your altitude immediately."
 - b. Aircraft Conflict Alert. A safety alert issued by ATC to aircraft under their control if ATC is aware of an aircraft that is not under their control at an altitude which, in the controller's judgment, places both aircraft in unsafe proximity to each other. With the alert, ATC will offer the pilot an alternate course of action when feasible; e.g., "Traffic Alert, advise you turn right heading zero niner zero or climb to eight thousand immediately."

Note: The issuance of a safety alert is contingent upon the capability of the controller to have an awareness of an unsafe condition. The course of action provided will be predicated on other traffic under ATC control. Once the alert is issued, it is solely the pilot's prerogative to determine what course of action, if any, he/she will take.

SAFETY LOGIC SYSTEM. A software enhancement to ASDE–3, ASDE–X, and ASDE–3X, that predicts the path of aircraft landing and/or departing, and/or vehicular movements on runways. Visual and aural alarms are activated when the safety logic projects a potential collision. The Airport Movement Area Safety System (AMASS) is a safety logic system enhancement to the ASDE–3. The Safety Logic System for ASDE–X and ASDE–3X is an integral part of the software program.

SAFETY LOGIC SYSTEM ALERTS.

a. ALERT. An actual situation involving two real safety logic tracks (aircraft/aircraft, aircraft/vehicle, or aircraft/other tangible object) that safety logic has predicted will result in an imminent collision, based upon the current set of Safety Logic parameters.

b. FALSE ALERT.

 Alerts generated by one or more false surfaceradar targets that the system has interpreted as real tracks and placed into safety logic.
 Alerts in which the safety logic software did not perform correctly, based upon the design specifications and the current set of Safety Logic parameters.

3. The alert is generated by surface radar targets caused by moderate or greater precipitation.

- c. NUISANCE ALERT. An alert in which one or more of the following is true:
 1. The alert is generated by a known situation that is not considered an unsafe operation, such as LAHSO or other approved operations.
 2. The alert is generated by inaccurate secondary radar data received by the Safety Logic System.
 3. One or more of the aircraft involved in the alert is not intending to use a runway (for example, helicopter, pipeline patrol, non-Mode C overflight, etc.).
- d. VALID NON-ALERT. A situation in which the safety logic software correctly determines that an alert is not required, based upon the design specifications and the current set of Safety Logic parameters.
- e. INVALID NON-ALERT. A situation in which the safety logic software did not issue an alert when an alert was required, based upon the design specifications.

SAIL BACK. A maneuver during high wind conditions (usually with power off) where float plane movement is controlled by water rudders/opening and closing cabin doors.

SAME DIRECTION AIRCRAFT. Aircraft are operating in the same direction when:

- a. They are following the same track in the same direction; or
- b. Their tracks are parallel and the aircraft are flying in the same direction; or
- c. Their tracks intersect at an angle of less than 45 degrees.

SAR. (See SEARCH AND RESCUE.)

SAYAGAIN. Used to request a repeat of the last transmission. Usually specifies transmission or portion thereof not understood or received; e.g., "Say again all after ABRAM VOR."

SAY ALTITUDE. Used by ATC to ascertain an aircraft's specific altitude/flight level. When the aircraft is climbing or descending, the pilot should state the indicated altitude rounded to the nearest 100 feet.

SAY HEADING. Used by ATC to request an aircraft heading. The pilot should state the actual heading of the aircraft.

SCHEDULED TIME OF ARRIVAL (STA). A STA is the desired time that an aircraft should cross a certain point (landing or metering fix). It takes other traffic and airspace configuration into account. A STA time shows the results of the TMA scheduler that has calculated an arrival time according to parameters such as optimized spacing, aircraft performance, and weather.

SDF. (See SIMPLIFIED DIRECTIONAL FACILITY.)

SEA LANE. A designated portion of water outlined by visual surface markers for and intended to be used by aircraft designed to operate on water.

SEARCH AND RESCUE. A service which seeks missing aircraft and assists those found to be in need of assistance. It is a cooperative effort using the facilities and services of available Federal, state and local agencies. The U.S. Coast Guard is responsible for coordination of search and rescue for the Maritime Region, and the U.S. Air Force is responsible for search and rescue for the Inland Region. Information pertinent to search and rescue should be passed through any air traffic facility or be transmitted directly to the Rescue Coordination Center by telephone. (See FLIGHT SERVICE STATION.) (See RESCUE COORDINATION CENTER.) (Refer to AIM.)

SEARCH AND RESCUE FACILITY. A facility responsible for maintaining and operating a search and rescue (SAR) service to render aid to persons and property in distress. It is any SAR unit, station, NET, or other operational activity which can be usefully employed during an SAR Mission; e.g., a Civil Air Patrol Wing, or a Coast Guard Station. (See SEARCH AND RESCUE.)

SECNOT. (See SECURITY NOTICE.)

SECONDARY RADAR TARGET. A target derived from a transponder return presented on a radar display.

SECTIONAL AERONAUTICAL CHARTS. (See AERONAUTICAL CHART.)

SECTOR LIST DROP INTERVAL. A parameter number of minutes after the meter fix time when arrival aircraft will be deleted from the arrival sector list.

SECURITY NOTICE (SECNOT). A SECNOT is a request originated by the Air Traffic Security Coordinator (ATSC) for an extensive communications search for aircraft involved, or suspected of being involved, in a security violation, or are considered a security risk. A SECNOT will include the aircraft identification, search area, and expiration time. The search area, as defined by the ATSC, could be a single airport, multiple airports, a radius of an airport or fix, or a route of flight. Once the expiration time has been reached, the SECNOT is considered to be cancelled.

SECURITY SERVICES AIRSPACE. Areas established through the regulatory process or by NOTAM, issued by the Administrator under Title 14 CFR sections 99.7, 91.141, and 91.139, which specify that ATC security services are required; i.e., ADIZ or temporary flight rules areas.

SEE AND AVOID. When weather conditions permit, pilots operating IFR or VFR are required to observe and maneuver to avoid other aircraft. Right-of-way rules are contained in 14 CFR Part 91.

SEGMENTED CIRCLE. A system of visual indicators designed to provide traffic pattern information at airports without operating control towers. (Refer to AIM.)

SEGMENTS OF AN INSTRUMENT APPROACH PROCEDURE. An instrument approach procedure may have as many as four separate segments depending on how the approach procedure is structured.

a. Initial Approach. The segment between the initial approach fix and the intermediate fix or the point where the aircraft is established on the intermediate course or final approach course. (See ICAO term INITIAL APPROACH SEGMENT.)

b. Intermediate Approach. The segment between the intermediate fix or point and the final approach fix. (See ICAO term INTERMEDIATE APPROACH SEGMENT.)

c. Final Approach. The segment between the final approach fix or point and the runway, airport, or missed approach point. (See ICAO term FINAL APPROACH SEGMENT.)

d. Missed Approach. The segment between the missed approach point or the point of arrival at

decision height and the missed approach fix at the prescribed altitude. (Refer to 14 CFR Part 97.) (See ICAO term MISSED APPROACH PROCEDURE.)

- SEPARATION. In air traffic control, the spacing of aircraft to achieve their safe and orderly movement in flight and while landing and taking off. (See SEPARATION MINIMA.) (See ICAO term SEPARATION.)
- SEPARATION [ICAO]. Spacing between aircraft, levels or tracks.
- SEPARATION MINIMA. The minimum longitudinal, lateral, or vertical distances by which aircraft are spaced through the application of air traffic control procedures. (See SEPARATION.)
- SERVICE. A generic term that designates functions or assistance available from or rendered by air traffic control. For example, Class C service would denote the ATC services provided within a Class C airspace area.
- SEVERE WEATHER AVOIDANCE PLAN. An approved plan to minimize the affect of severe weather on traffic flows in impacted terminal and/ or ARTCC areas. SWAP is normally implemented to provide the least disruption to the ATC system when flight through portions of airspace is difficult or impossible due to severe weather.
- SEVERE WEATHER FORECAST ALERTS. Preliminary messages issued in order to alert users that a Severe Weather Watch Bulletin (WW) is being issued. These messages define areas of possible severe thunderstorms or tornado activity. The messages are unscheduled and issued as required by the Storm Prediction Center (SPC) at Norman, Oklahoma. (See AIRMET.) (See CONVECTIVE SIGMET.) (See CWA.) (See SIGMET.)
- SFA. (See SINGLE FREQUENCY APPROACH.)
- SFO. (See SIMULATED FLAMEOUT.)

SHF. (See SUPER HIGH FREQUENCY.)

- SHORT RANGE CLEARANCE. A clearance issued to a departing IFR flight which authorizes IFR flight to a specific fix short of the destination while air traffic control facilities are coordinating and obtaining the complete clearance.
- SHORT TAKEOFF AND LANDING AIRCRAFT. An aircraft which, at some weight within its approved operating weight, is capable of operating from a runway in compliance with the applicable STOL characteristics, airworthiness, operations,

noise, and pollution standards. (See VERTICAL TAKEOFF AND LANDING AIRCRAFT.)

SIAP. (See STANDARD INSTRUMENT APPROACH PROCEDURE.)

SID. (See STANDARD INSTRUMENT DEPARTURE.)

- SIDESTEP MANEUVER. A visual maneuver accomplished by a pilot at the completion of an instrument approach to permit a straight-in landing on a parallel runway not more than 1,200 feet to either side of the runway to which the instrument approach was conducted. (Refer to AIM.)
- SIGMET. A weather advisory issued concerning weather significant to the safety of all aircraft. SIGMET advisories cover severe and extreme turbulence, severe icing, and widespread dust or sandstorms that reduce visibility to less than 3 miles. (See AIRMET.) (See AWW.) (See CONVECTIVE SIGMET.) (See CWA.) (See ICAO term SIGMET INFORMATION.) (Refer to AIM.)
- SIGMET INFORMATION [ICAO]. Information issued by a meteorological watch office concerning the occurrence or expected occurrence of specified en-route weather phenomena which may affect the safety of aircraft operations.

SIGNIFICANT METEOROLOGICAL INFORMATION. (See SIGMET.)

- SIGNIFICANT POINT. A point, whether a named intersection, a NAVAID, a fix derived from a NAVAID(s), or geographical coordinate expressed in degrees of latitude and longitude, which is established for the purpose of providing separation, as a reporting point, or to delineate a route of flight.
- SIMPLIFIED DIRECTIONAL FACILITY. A NAVAID used for nonprecision instrument approaches. The final approach course is similar to that of an ILS localizer except that the SDF course may be offset from the runway, generally not more than 3 degrees, and the course may be wider than the localizer, resulting in a lower degree of accuracy. (Refer to AIM.)
- SIMULATED FLAMEOUT. A practice approach by a jet aircraft (normally military) at idle thrust to a runway. The approach may start at a runway (high key) and may continue on a relatively high and wide downwind leg with a continuous turn to final. It terminates in landing or low approach. The purpose of this approach is to simulate a flameout. (See FLAMEOUT.)

SIMULTANEOUS ILS APPROACHES. An approach system permitting simultaneous ILS/MLS approaches to airports having parallel runways separated by at least 4,300 feet between centerlines. Integral parts of a total system are ILS/MLS, radar, communications, ATC procedures, and appropriate airborne equipment. (See PARALLEL RUNWAYS.) (Refer to AIM.)

- SIMULTANEOUS MLS APPROACHES. (See SIMULTANEOUS ILS APPROACHES.)
- SIMULTANEOUS OFFSET INSTRUMENT APPROACH (SOIA). An instrument landing system comprised of an ILS PRM or RNAV (GPS) PRM approach to one runway and an offset LDA PRM with glideslope or an RNAV (GPS) PRM approach utilizing vertical guidance to another where parallel runway spaced less than 3,000 feet and at least 750 feet apart. The approach courses converge by 2.5 to 3 degrees. Closely spaced independent approach procedures apply up to the point where the approach course separation becomes 3,000 feet, at the offset MAP. From the offset MAP to the runway threshold, visual separation by the aircraft conducting the offset LDA PRM or GPS PRM approach is utilized. (Refer to AIM)
- SINGLE DIRECTION ROUTES. Preferred IFR Routes which are sometimes depicted on high altitude en route charts and which are normally flown in one direction only. (See PREFERRED IFR ROUTES.) (Refer to AIRPORT/FACILITY DIRECTORY.)
- SINGLE FREQUENCY APPROACH. A service provided under a letter of agreement to military singlepiloted turbojet aircraft which permits use of a single UHF frequency during approach for landing. Pilots will not normally be required to change frequency from the beginning of the approach to touchdown except that pilots conducting an en route descent are required to change frequency when control is transferred from the air route traffic control center to the terminal facility. The abbreviation "SFA" in the DOD FLIP IFR Supplement under "Communications" indicates this service is available at an aerodrome.
- SINGLE-PILOTED AIRCRAFT. A military turbojet aircraft possessing one set of flight controls, tandem cockpits, or two sets of flight controls but operated by one pilot is considered single-piloted by ATC when determining the appropriate air traffic service to be applied. (See SINGLE FREQUENCY APPROACH.)

- SKYSPOTTER. A pilot who has received specialized training in observing and reporting inflight weather phenomena.
- SLASH. A radar beacon reply displayed as an elongated target.
- SLDI. (See SECTOR LIST DROP INTERVAL.)
- SLOT TIME. (See METER FIX TIME/SLOT TIME.)
- SLOW TAXI. To taxi a float plane at low power or low RPM.
- SN. (See SYSTEM STRATEGIC NAVIGATION.)
- *SPEAK SLOWER*. Used in verbal communications as a request to reduce speech rate.
- SPECIAL ACTIVITY AIRSPACE (SAA). Any airspace with defined dimensions within the National Airspace System wherein limitations may be imposed upon aircraft operations. This airspace may be restricted areas, prohibited areas, military operations areas, air ATC assigned airspace, and any other designated airspace areas. The dimensions of this airspace are programmed into URET and can be designated as either active or inactive by screen entry. Aircraft trajectories are constantly tested against the dimensions of active areas and alerts issued to the applicable sectors when violations are predicted. (See USER REQUEST EVALUATION TOOL.)
- SPECIAL EMERGENCY. A condition of air piracy or other hostile act by a person(s) aboard an aircraft which threatens the safety of the aircraft or its passengers.
- SPECIAL INSTRUMENT APPROACH PRO-CEDURE. (See INSTRUMENT APPROACH PROCEDURE.)
- SPECIAL USE AIRSPACE. Airspace of defined dimensions identified by an area on the surface of the earth wherein activities must be confined because of their nature and/or wherein limitations may be imposed upon aircraft operations that are not a part of those activities. Types of special use airspace are:
 - a. Alert Area. Airspace which may contain a high volume of pilot training activities or an unusual type of aerial activity, neither of which is hazardous to aircraft. Alert Areas are depicted on aeronautical charts for the information of nonparticipating pilots. All activities within an Alert Area are conducted in accordance with Federal Aviation Regulations, and pilots of participating aircraft

as well as pilots transiting the area are equally responsible for collision avoidance.

- b. Controlled Firing Area. Airspace wherein activities are conducted under conditions so controlled as to eliminate hazards to nonparticipating aircraft and to ensure the safety of persons and property on the ground.
- c. Military Operations Area (MOA). A MOA is airspace established outside of Class A airspace area to separate or segregate certain nonhazardous military activities from IFR traffic and to identify for VFR traffic where these activities are conducted. (Refer to AIM.)
- d. Prohibited Area. Airspace designated under 14 CFR Part 73 within which no person may operate an aircraft without the permission of the using agency. (Refer to AIM.) (Refer to En Route Charts.)
- e. Restricted Area. Airspace designated under 14 CFR Part 73, within which the flight of aircraft, while not wholly prohibited, is subject to restriction. Most restricted areas are designated joint use and IFR/VFR operations in the area may be authorized by the controlling ATC facility when it is not being utilized by the using agency. Restricted areas are depicted on en route charts. Where joint use is authorized, the name of the ATC controlling facility is also shown. (Refer to 14 CFR Part 73.) (Refer to AIM.)
- f. Warning Area. A warning area is airspace of defined dimensions extending from 3 nautical miles outward from the coast of the United States, that contains activity that may be hazardous to nonparticipating aircraft. The purpose of such warning area is to warn nonparticipating pilots of the potential danger. A warning area may be located over domestic or international waters or both.
- SPECIAL VFR CONDITIONS. Meteorological conditions that are less than those required for basic VFR flight in Class B, C, D, or E surface areas and in which some aircraft are permitted flight under visual flight rules. (See SPECIAL VFR OPERA-TIONS.) (Refer to 14 CFR Part 91.)
- SPECIAL VFR FLIGHT [ICAO]. A VFR flight cleared by air traffic control to operate within Class B, C, D, and E surface areas in meteorological conditions below VMC.

SPECIAL VFR OPERATIONS. Aircraft operating in accordance with clearances within Class B, C, D, and E surface areas in weather conditions less than the basic VFR weather minima. Such operations must be requested by the pilot and approved by ATC. (See SPECIAL VFR CONDITIONS.) (See ICAO term SPECIAL VFR FLIGHT.)

SPEED. (See AIRSPEED.) (See GROUND SPEED.)

- SPEED ADJUSTMENT. An ATC procedure used to request pilots to adjust aircraft speed to a specific value for the purpose of providing desired spacing. Pilots are expected to maintain a speed of plus or minus 10 knots or 0.02 Mach number of the specified speed. Examples of speed adjustments are:
 - a. "Increase/reduce speed to Mach point (number.)"
 - b. "Increase/reduce speed to (speed in knots)" or "Increase/reduce speed (number of knots) knots."
- SPEED BRAKES. Moveable aerodynamic devices on aircraft that reduce airspeed during descent and landing.
- SPEED SEGMENTS. Portions of the arrival route between the transition point and the vertex along the optimum flight path for which speeds and altitudes are specified. There is one set of arrival speed segments adapted from each transition point to each vertex. Each set may contain up to six segments.
- SQUAWK (Mode, Code, Function). Activate specific modes/codes/functions on the aircraft transponder; e.g., "Squawk three/alpha, two one zero five, low." (See TRANSPONDER.)
- STA. (See SCHEDULED TIME OF ARRIVAL.)
- STAGING/QUEUING. The placement, integration, and segregation of departure aircraft in designated movement areas of an airport by departure fix, EDCT, and/or restriction.
- *STAND BY.* Means the controller or pilot must pause for a few seconds, usually to attend to other duties of a higher priority. Also means to wait as in "stand by for clearance." The caller should reestablish contact if a delay is lengthy. "Stand by" is not an approval or denial.
- STANDARD INSTRUMENT APPROACH PROCEDURE (SIAP). (See INSTRUMENT APPROACH PROCEDURE.)

STANDARD INSTRUMENT DEPARTURE (SID). A preplanned instrument flight rule (IFR) air traffic control (ATC) departure procedure printed for pilot/ controller use in graphic form to provide obstacle clearance and a transition from the terminal area to the appropriate en route structure. SIDs are primarily designed for system enhancement to expedite traffic flow and to reduce pilot/controller workload. ATC clearance must always be received prior to flying a SID. (See IFR TAKEOFF MINIMUMS AND DEPARTURE PROCEDURES.) (See OBSTACLE DEPARTURE PROCEDURE.) (Refer to AIM.)

STANDARD RATE TURN. A turn of three degrees per second.

STANDARD TERMINAL ARRIVAL. A preplanned instrument flight rule (IFR) air traffic control arrival procedure published for pilot use in graphic and/ or textual form. STARs provide transition from the en route structure to an outer fix or an instrument approach fix/arrival waypoint in the terminal area.

STANDARD TERMINAL ARRIVAL CHARTS. (See AERONAUTICAL CHART.)

STANDARD TERMINAL AUTOMATION REPLACEMENT SYSTEM (STARS). (See DTAS.)

STAR. (See STANDARD TERMINAL ARRIVAL.)

STATE AIRCRAFT. Aircraft used in military, customs and police service, in the exclusive service of any government, or of any political subdivision, thereof including the government of any state, territory, or possession of the United States or the District of Columbia, but not including any government-owned aircraft engaged in carrying persons or property for commercial purposes.

STATIC RESTRICTIONS. Those restrictions that are usually not subject to change, fixed, in place, and/or published.

STATIONARY RESERVATIONS. Altitude reservations which encompass activities in a fixed area. Stationary reservations may include activities, such as special tests of weapons systems or equipment, certain U.S. Navy carrier, fleet, and anti-submarine operations, rocket, missile and drone operations, and certain aerial refueling or similar operations.

STEP TAXI. To taxi a float plane at full power or high RPM.

STEP TURN. A maneuver used to put a float plane in a planing configuration prior to entering an active sea lane for takeoff. The STEP TURN maneuver should only be used upon pilot request. STEPDOWN FIX. A fix permitting additional descent within a segment of an instrument approach procedure by identifying a point at which a controlling obstacle has been safely overflown.

STEREO ROUTE. A routinely used route of flight established by users and ARTCCs identified by a coded name; e.g., ALPHA 2. These routes minimize flight plan handling and communications.

STOL AIRCRAFT. (See SHORT TAKEOFF AND LANDING AIRCRAFT.)

STOP ALTITUDE SQUAWK. Used by ATC to inform an aircraft to turn-off the automatic altitude reporting feature of its transponder. It is issued when the verbally reported altitude varies 300 feet or more from the automatic altitude report. (See ALTI-TUDE READOUT.) (See TRANSPONDER.)

STOP AND GO. A procedure wherein an aircraft will land, make a complete stop on the runway, and then commence a takeoff from that point. (See LOW APPROACH.) (See OPTION APPROACH.)

STOP BURST. (See STOP STREAM.)

STOP BUZZER. (See STOP STREAM.)

STOP SQUAWK (Mode or Code). Used by ATC to tell the pilot to turn specified functions of the aircraft transponder off. (See STOP ALTITUDE SQUAWK.) (See TRANSPONDER.)

STOP STREAM. Used by ATC to request a pilot to suspend electronic attack activity. (See JAMMING.)

STOPOVER FLIGHT PLAN. A flight plan format which permits in a single submission the filing of a sequence of flight plans through interim full-stop destinations to a final destination.

STOPWAY. An area beyond the takeoff runway no less wide than the runway and centered upon the extended centerline of the runway, able to support the airplane during an aborted takeoff, without causing structural damage to the airplane, and designated by the airport authorities for use in decelerating the airplane during an aborted takeoff.

STRAIGHT-IN APPROACH IFR. An instrument approach wherein final approach is begun without first having executed a procedure turn, not necessarily completed with a straight-in landing or made to straight-in landing minimums. (See LANDING MINIMUMS.) (See STRAIGHT-IN APPROACH VFR.) (See STRAIGHT-IN LANDING.) STRAIGHT-IN APPROACH VFR. Entry into the traffic pattern by interception of the extended runway centerline (final approach course) without executing any other portion of the traffic pattern. (See TRAFFIC PATTERN.)

STRAIGHT-IN LANDING. A landing made on a runway aligned within 30° of the final approach course following completion of an instrument approach. (See STRAIGHT-IN APPROACH IFR.)

STRAIGHT-IN LANDING MINIMUMS. (See LANDING MINIMUMS.)

STRAIGHT-IN MINIMUMS. (See STRAIGHT-IN LANDING MINIMUMS.)

STRATEGIC PLANNING. Planning whereby solutions are sought to resolve potential conflicts.

SUBSTITUTE ROUTE. A route assigned to pilots when any part of an airway or route is unusable because of NAVAID status. These routes consist of:

- a. Substitute routes which are shown on U.S. Government charts.
- b. Routes defined by ATC as specific NAVAID radials or courses.

c. Routes defined by ATC as direct to or between NAVAIDs.

SUNSET AND SUNRISE. The mean solar times of sunset and sunrise as published in the Nautical Almanac, converted to local standard time for the locality concerned. Within Alaska, the end of evening civil twilight and the beginning of morning civil twilight, as defined for each locality.

SUPER HIGH FREQUENCY. The frequency band between 3 and 30 gigahertz (GHz). The elevation and azimuth stations of the microwave landing system operate from 5031 MHz to 5091 MHz in this spectrum.

SUPPLEMENTAL WEATHER SERVICE LOCA-TION. Airport facilities staffed with contract personnel who take weather observations and provide current local weather to pilots via telephone or radio. (All other services are provided by the parent FSS.)

SUPPS. Refers to ICAO Document 7030 Regional Supplementary Procedures. SUPPS contain procedures for each ICAO Region which are unique to that Region and are not covered in the worldwide provisions identified in the ICAO Air Navigation Plan. Procedures contained in Chapter 8 are based in part on those published in SUPPS. SURFACE AREA. The airspace contained by the lateral boundary of the Class B, C, D, or E airspace designated for an airport that begins at the surface and extends upward.

SURPIC. A description of surface vessels in the area of a Search and Rescue incident including their predicted positions and their characteristics. (Refer to FAAO 7110.65, Para 10-6-4, INFLIGHT CONTINGENCIES.)

- SURVEILLANCE APPROACH. An instrument approach wherein the air traffic controller issues instructions, for pilot compliance, based on aircraft position in relation to the final approach course (azimuth), and the distance (range) from the end of the runway as displayed on the controller's radar scope. The controller will provide recommended altitudes on final approach if requested by the pilot. (Refer to AIM.)
- SWAP. (See SEVERE WEATHER AVOIDANCE PLAN.)
- SWSL. (See SUPPLEMENTAL WEATHER SERVICE LOCATION.)
- SYSTEM STRATEGIC NAVIGATION. Military activity accomplished by navigating along a preplanned route using internal aircraft systems to maintain a desired track. This activity normally requires a lateral route width of 10 NM and altitude range of 1,000 feet to 6,000 feet AGL with some route segments that permit terrain following.

Т

TACAN. (See TACTICAL AIR NAVIGATION.)

TACAN-ONLY AIRCRAFT. An aircraft, normally military, possessing TACAN with DME but no VOR navigational system capability. Clearances must specify TACAN or VORTAC fixes and approaches.

TACTICAL AIR NAVIGATION. An ultra-high frequency electronic rho-theta air navigation aid which provides suitably equipped aircraft a continuous indication of bearing and distance to the TACAN station. (See VORTAC.) (Refer to AIM.)

TAILWIND. Any wind more than 90 degrees to the longitudinal axis of the runway. The magnetic direction of the runway shall be used as the basis for determining the longitudinal axis.

TAKEOFF AREA. (See LANDING AREA.)

TAKEOFF DISTANCE AVAILABLE (TODA). The takeoff run available plus the length of any remaining runway or clearway beyond the far end of the takeoff run available. (See ICAO term TAKEOFF DISTANCE AVAILABLE.)

TAKE-OFF DISTANCE AVAILABLE [ICAO]. The length of the take-off run available plus the length of the clearway, if provided.

TAKEOFF ROLL. The process whereby an aircraft is aligned with the runway centerline and the aircraft is moving with the intent to take off. For helicopters, this pertains to the act of becoming airborne after departing a takeoff area.

TAKEOFF RUN AVAILABLE (TORA). The runway length declared available and suitable for the ground run of an airplane taking off. (See ICAO term TAKEOFF RUN AVAILABLE.)

TAKE-OFF RUN AVAILABLE [ICAO]. The length of runway declared available and suitable for the ground run of an aeroplane take-off.

TARGET. The indication shown on an analog display resulting from a primary radar return or a radar beacon reply. (See ASSOCIATED.) (See DIGITAL TARGET.) (See DIGITIZED RADAR TARGET.) (See FUSED TARGET.) (See PRI-MARY RADAR TARGET.) (See RADAR.) (See SECONDARY RADAR TARGET.) (See TAR-GET SYMBOL.) (See ICAO term TARGET.) (See UNASSOCIATED.)

TARGET [ICAO]. In radar:

a. Generally, any discrete object which reflects or retransmits energy back to the radar equipment.

b. Specifically, an object of radar search or surveillance.

TARGET RESOLUTION. A process to ensure that correlated radar targets do not touch. Target resolution must be applied as follows:

- a. Between the edges of two primary targets or the edges of the ASR-9/11 primary target symbol.
- b. Between the end of the beacon control slash and the edge of a primary target.

c. Between the ends of two beacon control slashes.

Note 1: Mandatory traffic advisories and safety alerts must be issued when this procedure is used.

Note 2: This procedure must not be used when utilizing mosaic radar systems or multi-sensor mode.

TARGET SYMBOL. A computer-generated indication shown on a radar display resulting from a primary radar return or a radar beacon reply. TARMAC DELAY. The holding of an aircraft on the ground either before departure or after landing with no opportunity for its passengers to deplane.

TARMAC DELAY AIRCRAFT. An aircraft whose pilot-in-command has requested to taxi to the ramp, gate, or alternate deplaning area to comply with the Three-hour Tarmac Rule.

TARMAC DELAY REQUEST. A request by the pilotin-command to taxi to the ramp, gate, or alternate deplaning location to comply with the Three-hour Tarmac Rule.

TAS. (See TERMINAL AUTOMATION SYSTEMS.)

TAWS. (See TERRAIN AWARENESS WARNING SYSTEM.)

TAXI. The movement of an airplane under its own power on the surface of an airport (14 CFR Section 135.100 [Note]). Also, it describes the surface movement of helicopters equipped with wheels. (See AIR TAXI.) (See HOVER TAXI.) (Refer to 14 CFR Section 135.100.) (Refer to AIM.)

TAXI PATTERNS. Patterns established to illustrate the desired flow of ground traffic for the different runways or airport areas available for use.

TCAS. (See TRAFFIC ALERT AND COLLISION AVOIDANCE SYSTEM.)

TCH. (See THRESHOLD CROSSING HEIGHT.)

TCLT. (See TENTATIVE CALCULATED LAND-ING TIME.)

TDLS. (See TERMINAL DATA LINK SYSTEM.)

TDZE. (See TOUCHDOWN ZONE ELEVATION.)

TELEPHONE INFORMATION BRIEFING SERVICE. A continuous telephone recording of meteorological and/or aeronautical information. (Refer to AIM.)

TEMPORARY FLIGHT RESTRICTION (TFR). A TFR is a regulatory action issued by the FAA via the U.S. NOTAM System, under the authority of United States Code, Title 49. TFRs are issued within the sovereign airspace of the United States and its territories to restrict certain aircraft from operating within a defined area on a temporary basis to protect persons or property in the air or on the ground. While not all inclusive, TFRs may be issued for disaster or hazard situations such as: toxic gas leaks or spills, fumes from flammable agents, aircraft accident/incident sites, aviation or ground resources engaged in wildlife suppression, or aircraft relief activities following a disaster. TFRs may also be issued in support of VIP movements; for reasons of national security; or when determined necessary for the management of air traffic in the vicinity of aerial demonstrations or major sporting events. NAS users or other interested parties should contact a FSS for TFR information. Additionally, TFR information can be found in automated briefings, NOTAM publications, and on the internet at http://www.faa. gov. The FAA also distributes TFR information to aviation user groups for further dissemination.

- TENTATIVE CALCULATED LANDING TIME. A projected time calculated for adapted vertex for each arrival aircraft based upon runway configuration, airport acceptance rate, airport arrival delay period, and other metered arrival aircraft. This time is either the VTA of the aircraft or the TCLT/ACLT of the previous aircraft plus the AAI, whichever is later. This time will be updated in response to an aircraft's progress and its current relationship to other arrivals.
- TERMINAL AREA. A general term used to describe airspace in which approach control service or airport traffic control service is provided.
- TERMINAL AREA FACILITY. A facility providing air traffic control service for arriving and departing IFR, VFR, Special VFR, and on occasion en route aircraft. (See APPROACH CONTROL FACIL-ITY.) (See TOWER.)
- TERMINAL AUTOMATION SYSTEMS (TAS). TAS is used to identify the numerous automated tracking systems including ARTS IIE, ARTS IIIA, ARTS IIIE, STARS, and MEARTS.
- TERMINAL DATA LINK SYSTEM (TDLS). A system that provides Digital Automatic Terminal Information Service (D–ATIS) both on a specified radio frequency and also, for subscribers, in a text message via data link to the cockpit or to a gate printer. TDLS also provides Pre-Departure Clearance (PDC), at selected airports, to subscribers, through a service provider, in text to the cockpit or to a gate printer. In addition, TDLS will emulate the Flight Data Input/Output (FDIO) information within the control tower.
- TERMINAL RADAR SERVICE AREA. Airspace surrounding designated airports wherein ATC provides radar vectoring, sequencing, and separation on a full-time basis for all IFR and participating VFR aircraft. The AIM contains an explanation of TRSA. TRSAs are depicted on VFR aeronautical charts. Pilot participation is urged but is not mandatory.

- TERMINAL VFR RADAR SERVICE. A national program instituted to extend the terminal radar services provided instrument flight rules (IFR) aircraft to visual flight rules (VFR) aircraft. The program is divided into four types service referred to as basic radar service, terminal radar service area (TRSA) service, Class B service and Class C service. The type of service provided at a particular location is contained in the Airport/Facility Directory.
 - a. Basic Radar Service. These services are provided for VFR aircraft by all commissioned terminal radar facilities. Basic radar service includes safety alerts, traffic advisories, limited radar vectoring when requested by the pilot, and sequencing at locations where procedures have been established for this purpose and/or when covered by a letter of agreement. The purpose of this service is to adjust the flow of arriving IFR and VFR aircraft into the traffic pattern in a safe and orderly manner and to provide traffic advisories to departing VFR aircraft.
 - b. TRSA Service. This service provides, in addition to basic radar service, sequencing of all IFR and participating VFR aircraft to the primary airport and separation between all participating VFR aircraft. The purpose of this service is to provide separation between all participating VFR aircraft and all IFR aircraft operating within the area defined as a TRSA.
 - c. Class C Service. This service provides, in addition to basic radar service, approved separation between IFR and VFR aircraft, and sequencing of VFR aircraft, and sequencing of VFR arrivals to the primary airport.
 - d. Class B Service. This service provides, in addition to basic radar service, approved separation of aircraft based on IFR, VFR, and/or weight, and sequencing of VFR arrivals to the primary airport(s).

(See CONTROLLED AIRSPACE.) (See TERMINAL RADAR SERVICE AREA.) (Refer to AIM.)

(Refer to AIRPORT/FACILITY DIRECTORY.)

TERMINAL–VERY HIGH FREQUENCY OMNI-DIRECTIONAL RANGE STATION. A very high frequency terminal omnirange station located on or near an airport and used as an approach aid. (See NAVIGATIONAL AID.) (See VOR.) TERRAIN AWARENESS WARNING SYSTEM

(TAWS). An on-board, terrain proximity alerting system providing the aircrew "Low Altitude warnings" to allow immediate pilot action.

- TERRAIN FOLLOWING. The flight of a military aircraft maintaining a constant AGL altitude above the terrain or the highest obstruction. The altitude of the aircraft will constantly change with the varying terrain and/or obstruction.
- TETRAHEDRON. A device normally located on uncontrolled airports and used as a landing direction indicator. The small end of a tetrahedron points in the direction of landing. At controlled airports, the tetrahedron, if installed, should be disregarded because tower instructions supersede the indicator. (See SEGMENTED CIRCLE.) (Refer to AIM.)

TF. (See TERRAIN FOLLOWING.)

THAT IS CORRECT. The understanding you have is right.

- THREE-HOUR TARMAC RULE. Rule that relates to Department of Transportation (DOT) requirements placed on airlines when tarmac delays are anticipated to reach 3 hours.
- 360 OVERHEAD. (See OVERHEAD MANEUVER.)
- THRESHOLD. The beginning of that portion of the runway usable for landing. (See AIRPORT LIGHT-ING.) (See DISPLACED THRESHOLD.)
- THRESHOLD CROSSING HEIGHT. The theoretical height above the runway threshold at which the aircraft's glideslope antenna would be if the aircraft maintains the trajectory established by the mean ILS glideslope or MLS glidepath. (See GLIDESLOPE.) (See THRESHOLD.)
- THRESHOLD LIGHTS. (See AIRPORT LIGHTING.)

TIBS. (See TELEPHONE INFORMATION BRIEFING SERVICE.)

TIE-IN FACILITY. The FSS primarily responsible for providing FSS services, including telecommunications services for landing facilities or navigational aids located within the boundaries of a flight plan area (FPA). Three-letter identifiers are assigned to each FSS/FPA and are annotated as tie-in facilities in A/FDs, the Alaska Supplement, the Pacific Supplement, and FAA Order JO 7350.8, Location Identifiers. Large consolidated FSS facilities may have many tie-in facilities or FSS sectors within one facility. (See FLIGHT PLAN AREA.) (See FLIGHT SERVICE STATION.)

- TIME GROUP. Four digits representing the hour and minutes from the Coordinated Universal Time (UTC) clock. FAA uses UTC for all operations. The term "ZULU" may be used to denote UTC. The word "local" or the time zone equivalent shall be used to denote local when local time is given during radio and telephone communications. When written, a time zone designator is used to indicate local time; e.g. "0205M" (Mountain). The local time may be based on the 24-hour clock system. The day begins at 0000 and ends at 2359.
- TIS-B. (See TRAFFIC INFORMATION SERVICE-BROADCAST.)
- TMA. (See TRAFFIC MANAGEMENT ADVISOR.)
- TMPA. (See TRAFFIC MANAGEMENT PRO-GRAM ALERT.)
- TMU. (See TRAFFIC MANAGEMENT UNIT.)

TODA. (See TAKE-OFF DISTANCE AVAILABLE) (See ICAO Term TAKE-OFF DISTANCE AVAILABLE.)

TOI. (See TRACK OF INTEREST.)

- TOP ALTITUDE. In reference to SID published altitude restrictions the charted "maintain" altitude contained in the procedure description or assigned by ATC.
- TORA. (See TAKE-OFF RUN AVAILABLE.) (See ICAO Term TAKE-OFF RUN AVAILABLE.)
- TORCHING. The burning of fuel at the end of an exhaust pipe or stack of a reciprocating aircraft engine, the result of an excessive richness in the fuel air mixture.
- TOTAL ESTIMATED ELAPSED TIME [ICAO]. For IFR flights, the estimated time required from take-off to arrive over that designated point, defined by reference to navigation aids, from which it is intended that an instrument approach procedure will be commenced, or, if no navigation aid is associated with the destination aerodrome, to arrive over the destination aerodrome. For VFR flights, the estimated time required from take-off to arrive over the destination aerodrome. (See ICAO term ESTI-MATED ELAPSED TIME.)
- TOUCH-AND-GO. An operation by an aircraft that lands and departs on a runway without stopping or exiting the runway.
- TOUCH-AND-GO LANDING. (See TOUCH-AND-GO.)

TOUCHDOWN.

- a. The point at which an aircraft first makes contact with the landing surface.
- b. Concerning a precision radar approach (PAR), it is the point where the glide path intercepts the landing surface.

(See ICAO term TOUCHDOWN.)

TOUCHDOWN [ICAO]. The point where the nominal glide path intercepts the runway.

Note: Touchdown as defined above is only a datum and is not necessarily the actual point at which the aircraft will touch the runway.

- TOUCHDOWN RVR. (See VISIBILITY.)
- TOUCHDOWN ZONE. The first 3,000 feet of the runway beginning at the threshold. The area is used for determination of Touchdown Zone Elevation in the development of straight-in landing minimums for instrument approaches. (See ICAO term TOUCHDOWN ZONE.)
- TOUCHDOWN ZONE [ICAO]. The portion of a runway, beyond the threshold, where it is intended landing aircraft first contact the runway.
- TOUCHDOWN ZONE ELEVATION. The highest elevation in the first 3,000 feet of the landing surface. TDZE is indicated on the instrument approach procedure chart when straight-in landing minimums are authorized. (See TOUCHDOWN ZONE.)
- TOUCHDOWN ZONE LIGHTING. (See AIR-PORT LIGHTING.)
- TOWER. A terminal facility that uses air/ground communications, visual signaling, and other devices to provide ATC services to aircraft operating in the vicinity of an airport or on the movement area. Authorizes aircraft to land or takeoff at the airport controlled by the tower or to transit the Class D airspace area regardless of flight plan or weather conditions (IFR or VFR). A tower may also provide approach control services (radar or nonradar). (See AIRPORT TRAFFIC CONTROL SERVICE.) (See APPROACH CONTROL FACILITY.) (See APPROACH CONTROL SERVICE.) (See MOVE-MENT AREA.) (See TOWER EN ROUTE CON-TROL SERVICE.) (See ICAO term AERODROME CONTROL TOWER.) (Refer to AIM.)
- TOWER EN ROUTE CONTROL SERVICE. The control of IFR en route traffic within delegated airspace between two or more adjacent approach control facilities. This service is designed to expedite traffic and reduce control and pilot communication requirements.

TOWER TO TOWER. (See TOWER EN ROUTE CONTROL SERVICE.)

- TPX-42. A numeric beacon decoder equipment/system. It is designed to be added to terminal radar systems for beacon decoding. It provides rapid target identification, reinforcement of the primary radar target, and altitude information from Mode C. (See AUTOMATED RADAR TERMINAL SYS-TEMS.) (See TRANSPONDER.)
- TRACEABLE PRESSURE STANDARD. The facility station pressure instrument, with certification/ calibration traceable to the National Institute of Standards and Technology. Traceable pressure standards may be mercurial barometers, commissioned ASOS/AWSS or dual transducer AWOS, or portable pressure standards or DASI.
- TRACK. The actual flight path of an aircraft over the surface of the earth. (See COURSE.) (See FLIGHT PATH.) (See ROUTE.) (See ICAO term TRACK.)
- TRACK [ICAO]. The projection on the earth's surface of the path of an aircraft, the direction of which path at any point is usually expressed in degrees from North (True, Magnetic, or Grid).
- TRACK OF INTEREST (TOI). Displayed data representing an airborne object that threatens or has the potential to threaten North America or National Security. Indicators may include, but are not limited to: noncompliance with air traffic control instructions or aviation regulations; extended loss of communications; unusual transmissions or unusual flight behavior; unauthorized intrusion into controlled airspace or an ADIZ; noncompliance with issued flight restrictions/security procedures; or unlawful interference with airborne flight crews, up to and including hijack. In certain circumstances, an object may become a TOI based on specific and credible intelligence pertaining to that particular aircraft/object, its passengers, or its cargo.
- TRACK OF INTEREST RESOLUTION. A TOI will normally be considered resolved when: the aircraft/object is no longer airborne; the aircraft complies with air traffic control instructions, aviation regulations, and/or issued flight restrictions/ security procedures; radio contact is re-established and authorized control of the aircraft is verified; the aircraft is intercepted and intent is verified to be nonthreatening/nonhostile; TOI was identified based on specific and credible intelligence that was later determined to be invalid or unreliable; or displayed data is identified and characterized as invalid.

TRAFFIC.

- a. A term used by a controller to transfer radar identification of an aircraft to another controller for the purpose of coordinating separation action. Traffic is normally issued:
 - 1. In response to a handoff or point out,
 - 2. In anticipation of a handoff or point out, or
 - 3. In conjunction with a request for control of an aircraft.
- b. A term used by ATC to refer to one or more aircraft.
- TRAFFIC ADVISORIES. Advisories issued to alert pilots to other known or observed air traffic which may be in such proximity to the position or intended route of flight of their aircraft to warrant their attention. Such advisories may be based on:
 - a. Visual observation.
 - b. Observation of radar identified and nonidentified aircraft targets on an ATC radar display, or
 - c. Verbal reports from pilots or other facilities.

Note 1: The word "traffic" followed by additional information, if known, is used to provide such advisories; e.g., "Traffic, 2 o'clock, one zero miles, southbound, eight thousand."

Note 2: Traffic advisory service will be provided to the extent possible depending on higher priority duties of the controller or other limitations; e.g., radar limitations, volume of traffic, frequency congestion, or controller workload. Radar/nonradar traffic advisories do not relieve the pilot of his/her responsibility to see and avoid other aircraft. Pilots are cautioned that there are many times when the controller is not able to give traffic advisories concerning all traffic in the aircraft's proximity; in other words, when a pilot requests or is receiving traffic advisories, he/she should not assume that all traffic will be issued.

(Refer to AIM.)

- TRAFFIC ALERT (aircraft call sign), TURN (left/ right) IMMEDIATELY, (climb/descend) AND MAINTAIN (altitude). (See SAFETY ALERT.)
- TRAFFIC ALERT AND COLLISION AVOID-ANCE SYSTEM. An airborne collision avoidance system based on radar beacon signals which operates independent of ground-based equipment. TCAS-I generates traffic advisories only. TCAS-II generates traffic advisories, and resolution (collision avoidance) advisories in the vertical plane.

TRAFFIC INFORMATION. (See TRAFFIC ADVISORIES.)

TRAFFIC INFORMATION SERVICE-BROAD-

- CAST (TIS-B). The broadcast of ATC derived traffic information to ADS-B equipped (1090ES or UAT) aircraft. The source of this traffic information is derived from ground-based air traffic surveillance sensors, typically from radar targets. TIS-B service will be available throughout the NAS where there are both adequate surveillance coverage (radar) and adequate broadcast coverage from ADS-B ground stations. Loss of TIS-B will occur when an aircraft enters an area not covered by the GBT network. If this occurs in an area with adequate surveillance coverage (radar), nearby aircraft that remain within the adequate broadcast coverage (ADS-B) area will view the first aircraft. TIS-B may continue when an aircraft enters an area with inadequate surveillance coverage (radar); nearby aircraft that remain within the adequate broadcast coverage (ADS-B) area will not view the first aircraft.
- *TRAFFIC IN SIGHT*. Used by pilots to inform a controller that previously issued traffic is in sight. (See NEGATIVE CONTACT.) (See TRAFFIC ADVISORIES.)
- TRAFFIC MANAGEMENT ADVISOR (TMA). A computerized tool which assists Traffic Management Coordinators to efficiently schedule arrival traffic to a metered airport, by calculating meter fix times and delays then sending that information to the sector controllers.
- TRAFFIC MANAGEMENT PROGRAM ALERT. A term used in a Notice to Airmen (NOTAM) issued in conjunction with a special traffic management program to alert pilots to the existence of the program and to refer them to either the Notices to Airmen publication or a special traffic management program advisory message for program details. The contraction TMPA is used in NOTAM text.
- TRAFFIC MANAGEMENT UNIT. The entity in ARTCCs and designated terminals directly involved in the active management of facility traffic. Usually under the direct supervision of an assistant manager for traffic management.
- *TRAFFIC NO FACTOR*. Indicates that the traffic described in a previously issued traffic advisory is no factor.
- *TRAFFIC NO LONGER OBSERVED*. Indicates that the traffic described in a previously issued traffic advisory is no longer depicted on radar, but may still be a factor.

TRAFFIC PATTERN. The traffic flow that is prescribed for aircraft landing at, taxiing on, or taking off from an airport. The components of a typical traffic pattern are upwind leg, crosswind leg, downwind leg, base leg, and final approach.

- a. Upwind Leg. A flight path parallel to the landing runway in the direction of landing.
- b. Crosswind Leg. A flight path at right angles to the landing runway off its upwind end.
- c. Downwind Leg. A flight path parallel to the landing runway in the direction opposite to landing. The downwind leg normally extends between the crosswind leg and the base leg.
- d. Base Leg. A flight path at right angles to the landing runway off its approach end. The base leg normally extends from the downwind leg to the intersection of the extended runway centerline.
- e. Final Approach. A flight path in the direction of landing along the extended runway centerline. The final approach normally extends from the base leg to the runway. An aircraft making a straight-in approach VFR is also considered to be on final approach.
- (See STRAIGHT-IN APPROACH VFR.) (See TAXI PATTERNS.)
- (See ICAO term AERODROME TRAFFIC CIRCUIT.) (Refer to 14 CFR Part 91.) (Refer to AIM.)
- TRAFFIC SITUATION DISPLAY (TSD). TSD is a computer system that receives radar track data from all 20 CONUS ARTCCs, organizes this data into a mosaic display, and presents it on a computer screen. The display allows the traffic management coordinator multiple methods of selection and highlighting of individual aircraft or groups of aircraft. The user has the option of superimposing these aircraft positions over any number of background displays. These background options include ARTCC boundaries, any stratum of en route sector boundaries, fixes, airways, military and other special use airspace, airports, and geopolitical boundaries. By using the TSD, a coordinator can monitor any number of traffic situations or the entire system-wide traffic flows.
- TRAJECTORY. A URET representation of the path an aircraft is predicted to fly based upon a Current Plan or Trial Plan. (See USER REQUEST EVALU-ATION TOOL.)
- TRAJECTORY MODELING. The automated process of calculating a trajectory.

- TRANSCRIBED WEATHER BROADCAST. A continuous recording of meteorological and aeronautical information that is broadcast on L/MF and VOR facilities for pilots. (Provided only in Alaska.) (Refer to AIM.)
- TRANSFER OF CONTROL. That action whereby the responsibility for the separation of an aircraft is transferred from one controller to another. (See ICAO term TRANSFER OF CONTROL.)
- TRANSFER OF CONTROL [ICAO]. Transfer of responsibility for providing air traffic control service.
- TRANSFERRING CONTROLLER. A controller/ facility transferring control of an aircraft to another controller/facility. (See ICAO term TRANSFER-RING UNIT/CONTROLLER.)
- TRANSFERRING FACILITY. (See TRANSFER-RING CONTROLLER.)
- TRANSFERRING UNIT/CONTROLLER [ICAO]. Air traffic control unit/air traffic controller in the process of transferring the responsibility for providing air traffic control service to an aircraft to the next air traffic control unit/air traffic controller along the route of flight.

Note: See definition of accepting unit/controller.

TRANSITION.

- a. The general term that describes the change from one phase of flight or flight condition to another; e.g., transition from en route flight to the approach or transition from instrument flight to visual flight.
- b. A published procedure (DP Transition) used to connect the basic DP to one of several en route airways/jet routes, or a published procedure (STAR Transition) used to connect one of several en route airways/jet routes to the basic STAR.
 (Refer to DP/STAR Charts.)
- TRANSITION POINT. A point at an adapted number of miles from the vertex at which an arrival aircraft would normally commence descent from its en route altitude. This is the first fix adapted on the arrival speed segments.
- TRANSITION WAYPOINT. The waypoint that defines the beginning of a runway or en route transition on an RNAV SID or STAR.
- TRANSITIONAL AIRSPACE. That portion of controlled airspace wherein aircraft change from one phase of flight or flight condition to another.

TRANSMISSOMETER. An apparatus used to determine visibility by measuring the transmission of light through the atmosphere. It is the measurement source for determining runway visual range (RVR) and runway visibility value (RVV). (See VISIBILITY.)

- **TRANSMITTING IN THE BLIND.** A transmission from one station to other stations in circumstances where two-way communication cannot be established, but where it is believed that the called stations may be able to receive the transmission.
- TRANSPONDER. The airborne radar beacon receiver/transmitter portion of the Air Traffic Control Radar Beacon System (ATCRBS) which automatically receives radio signals from interrogators on the ground, and selectively replies with a specific reply pulse or pulse group only to those interrogations being received on the mode to which it is set to respond. (See INTERROGATOR.) (See ICAO term TRANSPONDER.) (Refer to AIM.)
- TRANSPONDER [ICAO]. A receiver/transmitter which will generate a reply signal upon proper interrogation; the interrogation and reply being on different frequencies.
- TRANSPONDER CODES. (See CODES.)
- TRANSPONDER OBSERVED. Phraseology used to inform a VFR pilot the aircraft's assigned beacon code and position have been observed. Specifically, this term conveys to a VFR pilot the transponder reply has been observed and its position correlated for transit through the designated area.
- TRIAL PLAN. A proposed amendment which utilizes automation to analyze and display potential conflicts along the predicted trajectory of the selected aircraft.
- TRSA. (See TERMINAL RADAR SERVICE AREA.)
- TSD. (See TRAFFIC SITUATION DISPLAY.)
- TURBOJET AIRCRAFT. An aircraft having a jet engine in which the energy of the jet operates a turbine which in turn operates the air compressor.
- TURBOPROP AIRCRAFT. An aircraft having a jet engine in which the energy of the jet operates a turbine which drives the propeller.
- TURN ANTICIPATION (maneuver anticipation).
- TVOR. (See TERMINAL-VERY HIGH FREQUEN-CY OMNIDIRECTIONAL RANGE STATION.)
- TWEB. (See TRANSCRIBED WEATHER BROADCAST.)

TWO-WAY RADIO COMMUNICATIONS FAIL-URE. (See LOST COMMUNICATIONS.)

U

- UHF. (See ULTRAHIGH FREQUENCY.)
- ULTRAHIGH FREQUENCY. The frequency band between 300 and 3,000 MHz. The bank of radio frequencies used for military air/ground voice communications. In some instances this may go as low as 225 MHz and still be referred to as UHF.
- ULTRALIGHT VEHICLE. A single-occupant aeronautical vehicle operated for sport or recreational purposes which does not require FAA registration, an airworthiness certificate, nor pilot certification. Operation of an ultralight vehicle in certain airspace requires authorization from ATC. (Refer to 14 CFR Part 103.)
- *UNABLE*. Indicates inability to comply with a specific instruction, request, or clearance.
- UNASSOCIATED. A radar target that does not display a data block with flight identification and altitude information. (See ASSOCIATED.)
- UNDER THE HOOD. Indicates that the pilot is using a hood to restrict visibility outside the cockpit while simulating instrument flight. An appropriately rated pilot is required in the other control seat while this operation is being conducted. (Refer to 14 CFR Part 91.)
- UNFROZEN. The Scheduled Time of Arrival (STA) tags, which are still being rescheduled by traffic management advisor (TMA) calculations. The aircraft will remain unfrozen until the time the corresponding estimated time of arrival (ETA) tag passes the preset freeze horizon for that aircraft's stream class. At this point the automatic rescheduling will stop, and the STA becomes "frozen."
- UNICOM. A nongovernment communication facility which may provide airport information at certain airports. Locations and frequencies of UNICOMs are shown on aeronautical charts and publications. (See AIRPORT/FACILITY DIRECTORY.) (Refer to AIM.)
- UNPUBLISHED ROUTE. A route for which no minimum altitude is published or charted for pilot use. It may include a direct route between NAVAIDs, a radial, a radar vector, or a final approach course beyond the segments of an instrument approach procedure. (See PUBLISHED ROUTE.) (See ROUTE.)

UNRELIABLE (GPS/WAAS). An advisory to pilots indicating the expected level of service of the GPS and/or WAAS may not be available. Pilots must then determine the adequacy of the signal for desired use.

UPWIND LEG. (See TRAFFIC PATTERN.)

URET. (See USER REQUEST EVALUATION TOOL.)

URGENCY. A condition of being concerned about safety and of requiring timely but not immediate assistance; a potential distress condition. (See ICAO term URGENCY.)

URGENCY [ICAO]. A condition concerning the safety of an aircraft or other vehicle, or of person on board or in sight, but which does not require immediate assistance.

USAFIB. (See ARMY AVIATION FLIGHT INFORMATION BULLETIN.)

USER REQUEST EVALUATION TOOL (URET). User Request Evaluation Tool is an automated tool provided at each Radar Associate position in selected En Route facilities. This tool utilizes flight and radar data to determine present and future trajectories for all active and proposal aircraft and provides enhanced, automated flight data management.

V

VASI. (See VISUAL APPROACH SLOPE INDICATOR.)

VCOA. (See VISUAL CLIMB OVER AIRPORT.)

VDP. (See VISUAL DESCENT POINT.)

VECTOR. A heading issued to an aircraft to provide navigational guidance by radar. (See ICAO term RADAR VECTORING.)

VERIFY. Request confirmation of information; e.g., "verify assigned altitude."

VERIFY SPECIFIC DIRECTION OF TAKEOFF (OR TURNS AFTER TAKEOFF). Used by ATC to ascertain an aircraft's direction of takeoff and/or direction of turn after takeoff. It is normally used for IFR departures from an airport not having a control tower. When direct communication with the pilot is not possible, the request and information may be relayed through an FSS, dispatcher, or by other means. (See IFR TAKEOFF MINIMUMS AND DEPARTURE PROCEDURES.) VERTEX. The last fix adapted on the arrival speed segments. Normally, it will be the outer marker of the runway in use. However, it may be the actual threshold or other suitable common point on the approach path for the particular runway configuration.

VERTEX TIME OF ARRIVAL. A calculated time of aircraft arrival over the adapted vertex for the runway configuration in use. The time is calculated via the optimum flight path using adapted speed segments.

- VERTICAL NAVIGATION (VNAV). A function of area navigation (RNAV) equipment which calculates, displays, and provides vertical guidance to a profile or path.
- VERTICAL SEPARATION. Separation between aircraft expressed in units of vertical distance. (See SEPARATION.)
- VERTICAL TAKEOFF AND LANDING AIR-CRAFT. Aircraft capable of vertical climbs and/ or descents and of using very short runways or small areas for takeoff and landings. These aircraft include, but are not limited to, helicopters. (See SHORT TAKEOFF AND LANDING AIRCRAFT.)
- VERY HIGH FREQUENCY. The frequency band between 30 and 300 MHz. Portions of this band, 108 to 118 MHz, are used for certain NAVAIDs; 118 to 136 MHz are used for civil air/ground voice communications. Other frequencies in this band are used for purposes not related to air traffic control.
- VERY HIGH FREQUENCY OMNIDIRECTION-AL RANGE STATION. (See VOR.)

VERY LOW FREQUENCY. The frequency band between 3 and 30 KHz.

VFR. (See VISUAL FLIGHT RULES.)

- VFR AIRCRAFT. An aircraft conducting flight in accordance with visual flight rules. (See VISUAL FLIGHT RULES.)
- *VFR CONDITIONS*. Weather conditions equal to or better than the minimum for flight under visual flight rules. The term may be used as an ATC clearance/instruction only when:
 - a. An IFR aircraft requests a climb/descent in VFR conditions.
 - b. The clearance will result in noise abatement benefits where part of the IFR departure route does not conform to an FAA approved noise abatement route or altitude.
 - c. A pilot has requested a practice instrument approach and is not on an IFR flight plan.

Note: All pilots receiving this authorization must comply with the VFR visibility and distance from cloud criteria in 14 CFR Part 91. Use of the term does not relieve controllers of their responsibility to separate aircraft in Class B and Class C airspace or TRSAs as required by FAAO 7110.65. When used as an ATC clearance/instruction, the term may be abbreviated "VFR;" e.g., "MAINTAIN VFR," "CLIMB/DESCEND VFR," etc.

VFR FLIGHT. (See VFR AIRCRAFT.)

- VFR MILITARY TRAINING ROUTES. Routes used by the Department of Defense and associated Reserve and Air Guard units for the purpose of conducting low-altitude navigation and tactical training under VFR below 10,000 feet MSL at airspeeds in excess of 250 knots IAS.
- *VFR NOT RECOMMENDED*. An advisory provided by a flight service station to a pilot during a preflight or inflight weather briefing that flight under visual flight rules is not recommended. To be given when the current and/or forecast weather conditions are at or below VFR minimums. It does not abrogate the pilot's authority to make his/her own decision.
- *VFR-ON-TOP.* ATC authorization for an IFR aircraft to operate in VFR conditions at any appropriate VFR altitude (as specified in 14 CFR and as restricted by ATC). A pilot receiving this authorization must comply with the VFR visibility, distance from cloud criteria, and the minimum IFR altitudes specified in 14 CFR Part 91. The use of this term does not relieve controllers of their responsibility to separate aircraft in Class B and Class C airspace or TRSAs as required by FAAO 7110.65.
- VFR TERMINAL AREA CHARTS. (See AERO-NAUTICAL CHART.)
- VFR WAYPOINT. (See WAYPOINT.)
- VHF. (See VERY HIGH FREQUENCY.)
- VHF OMNIDIRECTIONAL RANGE/TACTICAL AIR NAVIGATION. (See VORTAC.)
- VIDEO MAP. An electronically displayed map on the radar display that may depict data such as airports, heliports, runway centerline extensions, hospital emergency landing areas, NAVAIDs and fixes, reporting points, airway/route centerlines, boundaries, handoff points, special use tracks, obstructions, prominent geographic features, map alignment indicators, range accuracy marks, minimum vectoring altitudes.

- VISIBILITY. The ability, as determined by atmospheric conditions and expressed in units of distance, to see and identify prominent unlighted objects by day and prominent lighted objects by night. Visibility is reported as statute miles, hundreds of feet or meters. (Refer to 14 CFR Part 91.) (Refer to AIM.)
 - a. Flight Visibility. The average forward horizontal distance, from the cockpit of an aircraft in flight, at which prominent unlighted objects may be seen and identified by day and prominent lighted objects may be seen and identified by night.
 - b. Ground Visibility. Prevailing horizontal visibility near the earth's surface as reported by the United States National Weather Service or an accredited observer.
 - c. Prevailing Visibility. The greatest horizontal visibility equaled or exceeded throughout at least half the horizon circle which need not necessarily be continuous.
 - d. Runway Visibility Value (RVV). The visibility determined for a particular runway by a transmissometer. A meter provides a continuous indication of the visibility (reported in miles or fractions of miles) for the runway. RVV is used in lieu of prevailing visibility in determining minimums for a particular runway.
 - e. Runway Visual Range (RVR). An instrumentally derived value, based on standard calibrations, that represents the horizontal distance a pilot will see down the runway from the approach end. It is based on the sighting of either high intensity runway lights or on the visual contrast of other targets whichever yields the greater visual range. RVR, in contrast to prevailing or runway visibility, is based on what a pilot in a moving aircraft should see looking down the runway. RVR is horizontal visual range, not slant visual range. It is based on the measurement of a transmissometer made near the touchdown point of the instrument runway and is reported in hundreds of feet. RVR is used in lieu of RVV and/or prevailing visibility in determining minimums for a particular runway. 1. Touchdown RVR. The RVR visibility readout values obtained from RVR equipment serving the runway touchdown zone.

2. Mid-RVR. The RVR readout values obtained from RVR equipment located midfield of the runway.

3. Rollout RVR. The RVR readout values obtained from RVR equipment located nearest the rollout end of the runway.

(See ICAO term FLIGHT VISIBILITY.) (See ICAO term GROUND VISIBILITY.) (See ICAO term RUNWAY VISUAL RANGE.) (See ICAO term VISIBILITY.)

- VISIBILITY [ICAO]. The ability, as determined by atmospheric conditions and expressed in units of distance, to see and identify prominent unlighted objects by day and prominent lighted objects by night.
 - a. Flight Visibility The visibility forward from the cockpit of an aircraft in flight.
 - b. Ground Visibility The visibility at an aerodrome as reported by an accredited observer.
 - c. Runway Visual Range [RVR] The range over which the pilot of an aircraft on the centerline of a runway can see the runway surface markings or the lights delineating the runway or identifying its centerline.
- VISUAL APPROACH. An approach conducted on an instrument flight rules (IFR) flight plan which authorizes the pilot to proceed visually and clear of clouds to the airport. The pilot must, at all times, have either the airport or the preceding aircraft in sight. This approach must be authorized and under the control of the appropriate air traffic control facility. Reported weather at the airport must be ceiling at or above 1,000 feet and visibility of 3 miles or greater. (See ICAO term VISUAL APPROACH.)
- VISUAL APPROACH [ICAO]. An approach by an IFR flight when either part or all of an instrument approach procedure is not completed and the approach is executed in visual reference to terrain.
- VISUAL APPROACH SLOPE INDICATOR. (See AIRPORT LIGHTING.)
- VISUAL CLIMB OVER AIRPORT (VCOA). A departure option for an IFR aircraft, operating in visual meteorological conditions equal to or greater than the specified visibility and ceiling, to visually conduct climbing turns over the airport to the published "climb-to" altitude from which to proceed with the instrument portion of the departure. VCOA procedures are developed to avoid obstacles greater than 3 statute miles from the departure end of the runway as an alternative to complying with climb gradients greater than 200 feet per nautical mile. These procedures are published in the "Take-Off Minimums and (Obstacle) Departure Procedures" section of the Terminal Procedures Publications. (See AIM.)

- VISUAL DESCENT POINT. A defined point on the final approach course of a nonprecision straight-in approach procedure from which normal descent from the MDA to the runway touchdown point may be commenced, provided the approach threshold of that runway, or approach lights, or other markings identifiable with the approach end of that runway are clearly visible to the pilot.
- VISUAL FLIGHT RULES. Rules that govern the procedures for conducting flight under visual conditions. The term "VFR" is also used in the United States to indicate weather conditions that are equal to or greater than minimum VFR requirements. In addition, it is used by pilots and controllers to indicate type of flight plan. (See INSTRUMENT FLIGHT RULES.) (See INSTRUMENT METEO-ROLOGICAL CONDITIONS.) (See VISUAL METEOROLOGICAL CONDITIONS.) (Refer to 14 CFR Part 91.) (Refer to AIM.)
- VISUAL HOLDING. The holding of aircraft at selected, prominent geographical fixes which can be easily recognized from the air. (See HOLDING FIX.)
- VISUAL METEOROLOGICAL CONDITIONS. Meteorological conditions expressed in terms of visibility, distance from cloud, and ceiling equal to or better than specified minima. (See INSTRUMENT FLIGHT RULES.) (See INSTRUMENT METEO-ROLOGICAL CONDITIONS.) (See VISUAL FLIGHT RULES.)
- VISUAL SEGMENT. (See PUBLISHED INSTRU-MENT APPROACH PROCEDURE VISUAL SEGMENT.)
- VISUAL SEPARATION. A means employed by ATC to separate aircraft in terminal areas and en route airspace in the NAS. There are two ways to effect this separation:
 - a. The tower controller sees the aircraft involved and issues instructions, as necessary, to ensure that the aircraft avoid each other.
 - b. A pilot sees the other aircraft involved and upon instructions from the controller provides his/her own separation by maneuvering his/her aircraft as necessary to avoid it. This may involve following another aircraft or keeping it in sight until it is no longer a factor.

(See SEE AND AVOID.) (Refer to 14 CFR Part 91.)

VLF. (See VERY LOW FREQUENCY.)

VMC. (See VISUAL METEOROLOGICAL CONDITIONS.)

VOICE SWITCHING AND CONTROL SYSTEM. The VSCS is a computer controlled switching system that provides air traffic controllers with all voice circuits (air to ground and ground to ground) necessary for air traffic control. (See VOICE SWITCH-ING AND CONTROL SYSTEM.) (Refer to AIM.)

VOR. A ground-based electronic navigation aid transmitting very high frequency navigation signals, 360 degrees in azimuth, oriented from magnetic north. Used as the basis for navigation in the National Airspace System. The VOR periodically identifies itself by Morse Code and may have an additional voice identification feature. Voice features may be used by ATC or FSS for transmitting instructions/ information to pilots. (See NAVIGATIONAL AID.) (Refer to AIM.)

VOR TEST SIGNAL. (See VOT.)

- VORTAC. A navigation aid providing VOR azimuth, TACAN azimuth, and TACAN distance measuring equipment (DME) at one site. (See DISTANCE MEASURING EQUIPMENT.) (See NAVIGA-TIONAL AID.) (See TACAN.) (See VOR.) (Refer to AIM.)
- VORTICES. Circular patterns of air created by the movement of an airfoil through the air when generating lift. As an airfoil moves through the atmosphere in sustained flight, an area of area of low pressure is created above it. The air flowing from the high pressure area to the low pressure area around and about the tips of the airfoil tends to roll up into two rapidly rotating vortices, cylindrical in shape. These vortices are the most predominant parts of aircraft wake turbulence and their rotational force is dependent upon the wing loading, gross weight, and speed of the generating aircraft. The vortices from medium to heavy aircraft can be of extremely high velocity and hazardous to smaller aircraft. (See AIRCRAFT CLASSES.) (See WAKE TURBU-LENCE.) (Refer to AIM.)
- VOT. A ground facility which emits a test signal to check VOR receiver accuracy. Some VOTs are available to the user while airborne, and others are limited to ground use only. (See AIRPORT/FACIL-ITY DIRECTORY.) (Refer to 14 CFR Part 91.) (Refer to AIM.)

VR. (See VFR MILITARY TRAINING ROUTES.)

- VSCS. (See VOICE SWITCHING AND CON-TROL SYSTEM.)
- VTA. (See VERTEX TIME OF ARRIVAL.)
- VTOL AIRCRAFT. (See VERTICAL TAKEOFF AND LANDING AIRCRAFT.)

W

- WA. (See AIRMET.) (See WEATHER ADVISORY.) WAAS. (See WIDE-AREA AUGMENTATION SYSTEM.)
- WAKE TURBULENCE. Phenomena resulting from the passage of an aircraft through the atmosphere. The term includes vortices, thrust stream turbulence, jet blast, jet wash, propeller wash, and rotor wash both on the ground and in the air. (See AIRCRAFT CLASSES.) (See JET BLAST.) (See VORTICES.) (Refer to AIM.)

WARNING AREA. (See SPECIAL USE AIRSPACE.)

- WAYPOINT. A predetermined geographical position used for route/instrument approach definition, progress reports, published VFR routes, visual reporting points or points for transitioning and/or circumnavigating controlled and/or special use airspace, that is defined relative to a VORTAC station or in terms of latitude/longitude coordinates.
- WEATHER ADVISORY. In aviation weather forecast practice, an expression of hazardous weather conditions not predicted in the area forecast, as they affect the operation of air traffic and as prepared by the NWS. (See AIRMET.) (See SIGMET.)

WHEN ABLE.

- a. In conjunction with ATC instructions, gives the pilot the latitude to delay compliance until a condition or event has been reconciled. Unlike "pilot discretion," when instructions are prefaced "when able," the pilot is expected to seek the first opportunity to comply.
- b. In conjunction with a weather deviation clearance, requires the pilot to determine when he/she is clear of weather, then execute ATC instructions.
- c. Once a maneuver has been initiated, the pilot is expected to continue until the specifications of the instructions have been met. "When able," should not be used when expeditious compliance is required.

WIDE-AREA AUGMENTATION SYSTEM

(WAAS). The WAAS is a satellite navigation system consisting of the equipment and software which augments the GPS Standard Positioning Service (SPS). The WAAS provides enhanced integrity, accuracy, availability, and continuity over and above GPS SPS. The differential correction function provides improved accuracy required for precision approach.

- *WILCO*. I have received your message, understand it, and will comply with it.
- WIND GRID DISPLAY. A display that presents the latest forecasted wind data overlaid on a map of the ARTCC area. Wind data is automatically entered and updated periodically by transmissions from the National Weather Service. Winds at specific altitudes, along with temperatures and air pressure can be viewed.
- WIND SHEAR. A change in wind speed and/or wind direction in a short distance resulting in a tearing or shearing effect. It can exist in a horizontal or vertical direction and occasionally in both.
- WIND SHEAR ESCAPE. An unplanned abortive maneuver initiated by the pilot in command (PIC) as a result of onboard cockpit systems. Wind shear escapes are characterized by maximum thrust climbs in the low altitude terminal environment until wind shear conditions are no longer detected.

WING TIP VORTICES. (See VORTICES.)

WORDS TWICE.

- a. As a request: "Communication is difficult. Please say every phrase twice."
- b. As information: "Since communications are difficult, every phrase in this message will be spoken twice."

WORLD AERONAUTICAL CHARTS. (See AERO-NAUTICAL CHART.)

WS. (See SIGMET.) (See WEATHER ADVISORY.)

WST. (See CONVECTIVE SIGMET.) (See WEATHER ADVISORY.)

AIR TRAFFIC CONTROL Third Edition Dr. Patrick R. Mattson, CTO

A comprehensive guide to one of the best-paying Federal government careers, including test preparation for the initial Air Traffic Control exams. Includes access to **ATC Career Prep Software Suite** so you can become familiar with and practice the 8 tests in the AT-SAT exam.



Air traffic controllers can earn high salaries and get good benefits—they are in big demand as much of the current workforce prepares to retire. *Air Traffic Control Career Prep* introduces you to the aviation industry, the FAA's role, and what to expect as you pursue this career, with general information on opportunities, working conditions and benefits, and training and qualification requirements. This "ATC Career Prep" will be beneficial to prospective ATC candidates who want to improve their chances of earning a high score on the ATC entrance exam.

The ATC pre-employment and aptitude test known as the "AT-SAT" is covered here—the subjects and the time allowed, and with ample practice sets to study. Sample questions, answers, and explanations for each of the subjects are provided, including analogies, scan ability, angles and applied math, dial reading, and ATC scenarios. The practice tests, software suite, and information in this book will serve you well as you start on the exciting career path to becoming an air traffic controller.

Dr. Patrick R. Mattson began his aviation career as an Air Force air traffic controller during the Vietnam War. His academic degrees include a Bachelor of Science, Management, Master of Science, Administration, and Doctor of Education in Leadership–Higher Education. He holds FAA Ground Instructor and Control Tower Operator certificates. Now retired after 20 years of teaching, he developed and taught classes in History of Women in Aviation, Air Traffic Control, Aviation Management, Aviation Careers, Airport Management and Airline Management. He currently teaches on-line aviation classes.



Aviation Supplies & Academics, Inc. 7005 132nd Place SE, Newcastle, Washington 98059 www.asa2fly.com 800-ASA-2-FLY

TRANSPORTATION